Public Input Summary

Round One: Ideas (March 27-May 12, 2022) Draft

June 22, 2022



Engage in our land use and transportation future.

This document provides a summary of the input received through the first round of public input for Advance Knox. It represents the input of over 400 people who attended events or participated online between March 27 and May 12, 2022. This input, the first of three rounds in Advance Knox, serves as an initial picture of the community's views about the future of Knox County.

Contents

| A. Overview and purpose | 3 |
|--|----|
| B. What We did | 4 |
| C. What we learned (themes) | 6 |
| Treasures | 6 |
| Places | 7 |
| Transportation | 9 |
| Other Ideas | 9 |
| D. Who We Heard From | 13 |
| Appendix | 15 |
| Exit Questionnaire Summary Statistics and Comments | 15 |
| Treasures Comments | |
| Places Comments | 55 |
| Transportation Comments | |
| Other Ideas Comments | |

A. OVERVIEW AND PURPOSE

From Sunday, March 27 through Wednesday, March 30 2022, Advance Knox held a series of eight community idea gathering events, called "Ideas Week", to kick off the first round of public input for the planning process. Following Ideas Week, through May 12, additional public input was gathered online. Over 400 people participated.

The purpose of this first round of community input was to:

- 1. Introduce Advance Knox to community
- 2. Share high level findings from initial research
- 3. Gather ideas about where and how to grow

The events took place in seven locations across the county, which were selected to maximize opportunities for attendance. Additionally, one virtual meeting was conducted to provide an alternative for participation. An online activity available through AdvanceKnox.org, gathered similar input to the Ideas Week in-person events.

The Advance Knox public input process is qualitative

research. Participants, while diverse, may not represent all interests in the county. This summary is based on the input of those who participated and is not intended to depict public consensus. This input serves as one datapoint, which will be considered in the planning process, along with quantitative analysis

COMMUNICATION AND OUTREACH

To inform the public about the importance of Advance Knox and Ideas Week, the county, with support from the Advisory Committee, conducted a communication and outreach campaign. That effort included traditional media and electronic communication, as well as word-of-mouth outreach. Specific communication and outreach activities included:

- Project Website
- News articles (2)
- Press releases (2)
- Public notices
- Mayor's weekly video
- eNewsletters (over 2,000 subscribers)
- Social media posts and paid advertising (Planning, TPO, County)
- Internal outreach to over 30 interest/stakeholder groups
- Schools outreach via superintendent emails
- Advisory Committee outreach (external) to personal networks

IDEAS WEEK EVENTS

Sunday March 27th o 1:30 pm – Gibbs Middle School

Monday March 28th

- o 5:30 pm Hardin Valley Middle School
- o 5:30 pm Carter High School

Tuesday March 29th

- o 12:00 pm Virtual
- o 5:30 pm West High School
- o 5:30 pm Northshore Elementary School

Wednesday March 30th

- o 5:30 pm South Doyle Middle School
- o 5:30 pm Powell High School

Do you care about growth and transportation in Knox County? We want to hear from you!

IDEAS WEEK March 27 - March 30

teractive workshops. iox County has launched a ique effort to define a vision d create a plan that will guide - 530 pm Hardin Valley





Vednesday MAR 30 - 5:30 pm South Dayle Middle School - 5:30 pm Powell High School

Carter High



B. WHAT WE DID

The Ideas Week events and online input involved the same four activities. At the in-person events, each activity had a station with boards, an idea prompt, comment cards, and a large map of the county. Participants could visit the stations in any order and contribute as many ideas as they wanted. They wrote ideas on a small, numbered card in response to a prompt and put that idea on the board. If the idea was related to a specific location in the county, they would also mark that location with a colored dot on the map. Members of the planning team and staff assisted participants at each station. Also, a screen located in the room showed a looping slideshow of facts about growth and change in Knox County based on initial research.

The stations and prompts were:

1. Treasures

What do you love most about Knox County today?

2. Places (blue dots)

As Knox County grows, what would make places in the county better? Share your ideas about:

- Places that reflect well on the community today or are good precedents
- Places that need to be improved or have potential for new housing, employment, or commercial development
- Places that need to be protected, maintained, conserved, or preserved

3. Transportation (green dots)

As Knox County grows, what would improve how people travel around the county? Share your ideas about:

- Safety
- Congestion
- Bike and pedestrian facilities
- Other transportation priorities

4. Other Ideas (gold dots)

What else should be considered in a land use and

transportation plan for the county? Share other ideas on topics like:

- Parks, public spaces, utilities, and schools
- Economic development or collaboration



Transportation As Knox County grows, what would improve how people travel around the county? Share your ideas about:



Exit Questionnaire: Tell us about yourself

Before participants left the event, they were asked to fill out an exit questionnaire. Similarly, the online format asked participants to provide a bit of information about themselves. Those responses provide insight into how people heard about the event and characteristics of participants.

Online and meeting-in-a-box

The online activity followed the in-person format with idea prompts, an interactive map, and an exit questionnaire. Participants could submit multiple ideas and view others' ideas and comments. In addition to

PARTICIPATION AT A GLANCE

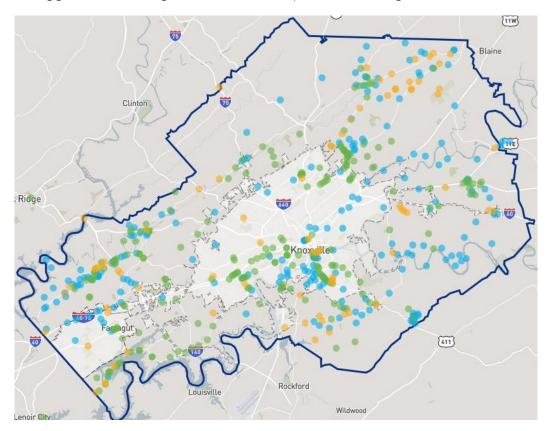
Total participants: **436** Ideas Week: **187** Online and Other Input: **249**

Total ideas: **1,296** map-based ideas: **538**

Total exit questionnaires: 239

the online format, a small format in-person meeting opportunity was offered that could be facilitated by staff or committee members prepared kit of material. This "meeting-in-a-box" followed the same format as described above.

The map below shows locations for the 538 map-based ideas collected from all sources. Blue dots were tagged as "Places," green dots as "Transportation," and gold dots for "Other Ideas."



C. WHAT WE LEARNED (THEMES)

The planning team assembled all ideas and comments into a database for each prompt. Each idea was read and tagged to one or more themes. Those themes and a summary of ideas related to each are listed below generally in the order of the greatest number of ideas. All input in verbatim form is contained in the appendix of this memo. An interactive summary of map-based comments is available at this link: <u>https://www.planning-next.com/knoxcomposite/</u>.

Treasures

609 unique responses.

THEMES

Natural environment, rural, small town character

Includes comments related to:

- Rural or agricultural character
- Small town feel
- Abundance of recreational activities and sites in the region
- Natural beauty of the region's mountains, rivers, lakes, etc.

People and community

Includes comments related to:

- Strong sense of community and friendly people
- Welcoming community
- Family friendly
- Increasing diversity

Amenities and culture

Includes comments related to:

- Cultural amenities available in the region
- Proximity to the urban area of Knoxville
- Ideal combination of urban and rural
- Pride in the region's educational institutions like the University of Tennessee
- Festivals and businesses

Places

567 unique responses.

THEMES

Maintaining rural character, agricultural land, and natural areas

Recurring ideas within this theme include:

- Protect rural and unspoiled natural land, and limit large-scale development particularly in the north and southeast county
- Rehabilitate spoiled or over-developed land
- Protect scenic views
- Protect ridgetops
- Protect working farms or discourage development of farmland
- Focus development in areas that already have it
- Create community-accessible green spaces (parks, trails, etc.) when development occurs

Creating new types of development

Recurring ideas within this theme include:

- Limit low density residential growth; specifically mentioned in the Hardin Valley area
- Create concentrated "village" development with a mix of uses to preserve rural land
- Create traditional neighborhoods with a mix of housing types, parks, schools, etc.

More connected, walkable places

Recurring ideas within this theme include:

- More pedestrian infrastructure, and connected infrastructure, particularly near schools and parks
- More walkable neighborhoods
- Connected, safe greenways
- Specific areas mentioned were Karns, Gibbs, Corryton, I-40 crossings, and Tipton Station Road.

Maintaining, improving, and expanding parks

Recurring ideas within this theme include:

- Maintenance of park bathrooms
- Maintenance of walking trails
- Maintenance of playground and sports equipment
- Dredging of boat launches
- New parks in the Hardin Valley area
- Creation of new facilities (community centers, pools, etc.)

Improving infrastructure before new development

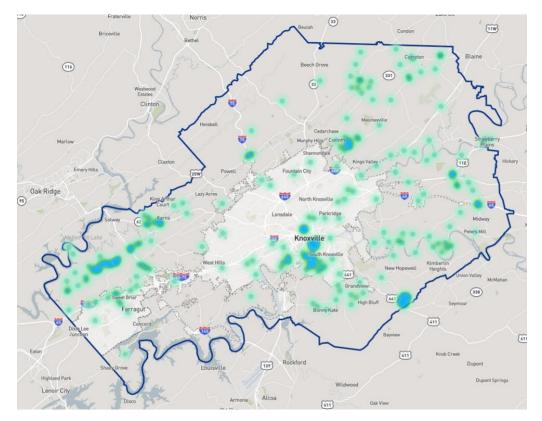
Recurring ideas within this theme include:

- Provide appropriate infrastructure to support new or planned development
- Have new development contribute to things that make neighborhoods healthier (ex: sidewalks, parks, stormwater, new schools, emergency services, etc.)

Creating/respecting a countywide plan for managing growth

Recurring ideas within this theme include:

- Slow the development in Hardin Valley, encourage growth in other parts of the county
- Encourage infill and redevelopment
- Limit sprawl
- Respect recent sector plans and incorporate those ideas into the countywide plan



Composite map of "Places" ideas

Transportation

454 unique responses.

THEMES

Improving roads and intersections to handle growth

Recurring ideas within this theme include:

- Improve narrow rural roads that are already over capacity from new development
- Proactively address road and intersection needs for planned development
- Add roundabouts (mentioned mostly in southwest county)
- Reduce peak hour congestion
- Specific areas cited include Hardin Valley Road, Hickory Creek Road, Emory Road, Washington Pike, and Chapman Highway.

Improve connectivity, pedestrian, and bike infrastructure

Recurring ideas within this theme include:

- Expand and connect greenways, bike, and pedestrian pathways as a practical means of transportation (not just recreation)
- Connect sidewalks and trails within and between neighborhoods and along major streets
- Gibbs and Karns specifically mentioned as areas in need of greenways and pedestrian pathways for safety. The Harbison Crossroads area was highlighted as needing pedestrian safety improvements. Many of the desired connections center around schools like Karns High School and Middle School as well as Pellissippi State Community College.
- Improve street connectivity as development occurs to reduce traffic on major streets
- Provide more/improved connections between transit, neighborhoods, and commercial areas (first and last mile)

Expand transit options

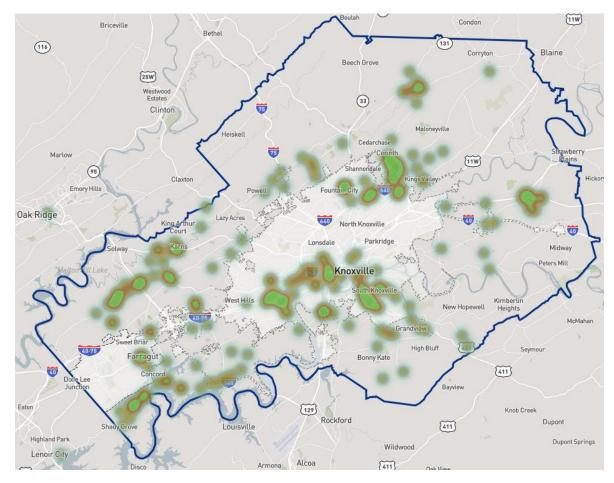
Recurring ideas within this theme include:

- More frequent bus service and more stops in underserved areas (Chapman Highway repeatedly mentioned among other areas)
- Consider on-demand transit
- Consider rail or light rail service

Safety and traffic calming

Recurring ideas within this theme include:

- Slow traffic on the arterials, particularly narrow county roads.
- Improve/more pedestrian crossings, and pedestrian lead interval lights at crosswalks particularly near schools
- Improve/more bike protection zones or protected bike lanes



Composite map of "Transportation" ideas

Other Ideas

275 unique responses.

THEMES

Growing and improving parks and greenways

Recurring ideas within this theme include:

- More parks, particularly neighborhood-scale parks, and community gathering places (Hardin Valley mentioned among many locations identified)
- More public space along the Tennessee River
- More connections between parks
- Improve public awareness of existing parks
- Expand greenways and other parks and recreation opportunities (Trail in Corryton to House Mountain)
- Complete and connect sidewalks

Considering schools

Recurring ideas within this theme include:

- Expand schools in east Knox County because of increased development
- Consider school capacity and facility needs in all planning decisions.
- Reconsider enrollment projection methods

Protecting the environment

Recurring ideas within this theme include:

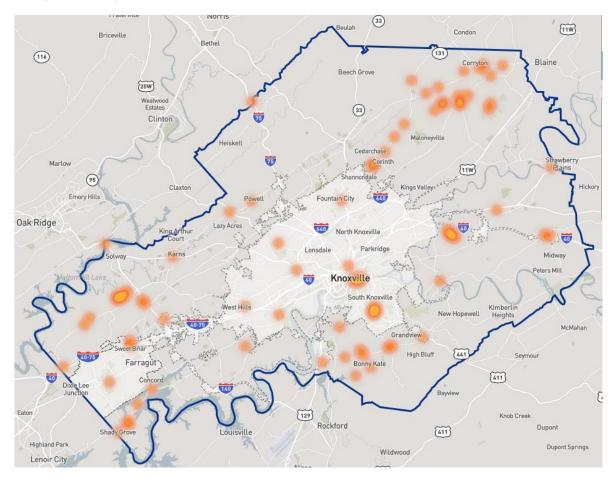
- Protect agricultural land
- Identifying and rehabilitating brownfield sites
- Litter removal and prevention
- Encourage conservation easements to protect natural scenery
- Encourage renewable energy
- Protect waterways with parks and development buffers

Improving housing options

Recurring ideas within this theme include:

- Encourage workforce housing near employment centers
- Expansion of affordable housing options more multifamily units.
- Build more single-family housing, not apartments so that the property tax that pays for services is distributed over more homes.

Composite map of "Other" ideas



D. WHO WE HEARD FROM

Attendance

Based on sign-in sheets, a total of 187 individuals attended the Ideas Week in-person events, not including staff, consultants, and volunteers. Of those participants, 111 completed exit questionnaires. Additionally, 232 people participated in the online survey and meeting-in-a box. 128 people completed the exit questionnaire. The following summarizes the demographic characteristics and experience of those 55% of participants who returned an exit questionnaire (239 participants). All exit questionnaire data and comments are included in the Appendix.

Participant Background

The exit questionnaires provide insight into demographic characteristic of participants compared to Knox County's demographics reported by the American Community Survey (ACS), 2020 (5-year estimates), excluding the City of Knoxville and Town of Farragut.

All age groups were represented but more participants were middle-age or older. Participants over age 45 made up 60% of respondents, compared with 43% of the county's population according to ACS.

Racial composition represented all groups but non-white minorities were underrepresented. Approximately 94% of the respondents identified as White/Caucasian, compared to 86% of the county's population. Approximately 3% of respondents identified as Black/ African-American, compared to 4% of the county's population. Approximately 2% of respondents identified as Hispanic or Latino, compared to 5% of the county.

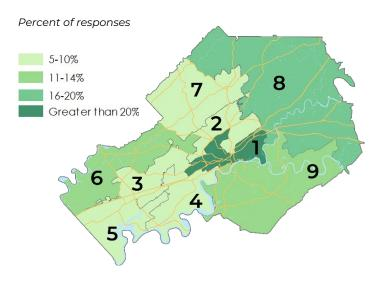
Participants generally represented higher levels of income. Approximately 49% of respondents identified their household income above \$100,000 per year, compared to 33% of the county's population. Households with incomes less than \$50,000 made up 17% of respondents, compared to 32% of Knox County households.

Participants generally had higher levels of education than the overall population. Approximately 42% of respondents had a Bachelor's degree, and 39% with either a Ph.D or Master's degrees, compared to 24% and 16% respectively.

Participants were mostly homeowners and longtime residents. 81% of respondents indicated that they owned homes in Knox County. Approximately 61% of respondents have lived in the county for over 20 years.

About two-thirds of participants live in unincorporated Knox County, outside of Knoxville or Farragut. Another 31% live in Knoxville.

Which area of the county do you live?



Motivation and Communication

The exit questionnaires asked participants to share their opinions about the interactive workshop and activities.

How did you hear about this workshop? Common responses:

- Word of mouth 28%
- Social media 18%
- Email 15%
- Organization 13%
- Online news 6%

Why did you choose to attend? Common responses:

- Someone asked me to
- To share ideas and be involved
- Sense of responsibility
- To learn what is going on
- Concerned about growth and development

E. APPENDIX

The following is the complete set of comments from all sources documented in this report. It is organized into the following sub-sections

- A. Exit questionnaire summary statistics and comments
- B. Places
- C. Transportation
- D. Other Ideas

A. EXIT QUESTIONNAIRE SUMMARY STATISTICS AND COMMENTS

1. How did you hear about Ideas Week?

| | Respondents | Percent |
|-----------------------|-------------|---------|
| Word of Mouth | 67 | 28% |
| Online News | 15 | 6% |
| Knoxplanning.org | 12 | 5% |
| Facebook/Twitter etc. | 44 | 18% |
| Newspaper Article/Ad | 5 | 2% |
| Poster/ Flyer | 3 | 1% |
| Email | 36 | 15% |
| AdvanceKnox.org | וו | 5% |
| Organization | 31 | 13% |
| Other | 1 | < 1% |
| No Answer | 14 | 6% |
| Total | 239 | 100% |

2. Were you comfortable sharing your input through today's activities?

| | Respondents | Percent |
|-------|-------------|---------|
| Yes | 141 | 97% |
| No | 5 | 3% |
| Total | 146 | 100% |

3. Which racial group do you most closely identify with?

| | Respondents | Percent | 2020 ACS |
|-------------------------|-------------|---------|----------|
| Asian | - | - | 2% |
| White/ Caucasian | 210 | 94% | 86% |
| Black/African-American | 7 | 3% | 4% |
| Two or more races | 2 | 1% | 6% |
| American Indian/ Alaska | - | - | - |
| Other | 5 | 2% | 2% |
| Total | 224 | 100% | 100% |

Are you Hispanic / Latino?

| | Respondents | Percent | 2020 ACS |
|-------|-------------|---------|----------|
| Yes | 4 | 2% | 5% |
| No | 174 | 98% | |
| Total | 178 | 100% | |

4. What is your age?

| | Respondents | Percent | 2020 ACS |
|----------------|-------------|---------|----------|
| Under 15 years | - | - | 19% |
| 15-24 years | 10 | 4% | 12% |
| 25-34 years | 33 | 14% | 13% |
| 35-44 years | 50 | 21% | 13% |
| 45-54 years | 38 | 16% | 13% |
| 55-64 years | 44 | 19% | 13% |
| 65 or over | 59 | 25% | 17% |
| Total | 234 | 100% | 100% |

5. What is your highest level or education?

| | Respondents | Percent | 2020 ACS |
|---------------------------------|-------------|---------|----------|
| Less than a High School Diploma | 2 | 1% | 7% |
| High School Diploma | 9 | 4% | 24% |
| Some College | 24 | 10% | 20% |
| Associates Degree | 10 | 4% | 9% |
| Bachelor's Degree | 98 | 42% | 24% |
| Master's Degree/ Ph.D. | 90 | 39% | 16% |
| Total | 233 | 100% | 100% |

6. Where do you live?

| | Respondents | Percent |
|---|-------------|---------|
| Within Knox County (outside of Knoxville or Farragut) | 145 | 62% |
| City of Knoxville | 72 | 31% |
| Outside Knox County | 12 | 5% |
| Town of Farragut | 6 | 3% |
| Total | 235 | 100% |

| | Respondents | Percent |
|------------|-------------|---------|
| District 1 | 52 | 23% |
| 2 | 15 | 6% |
| 3 | 20 | 9% |
| 4 | 22 | 10% |
| 5 | 14 | 6% |
| 6 | 28 | 12% |
| 7 | 14 | 6% |
| 8 | 39 | 17% |
| 9 | 27 | 12% |
| Total | 231 | 100% |

7. If you live within Knox County, which of the numbered areas do you live in? (Refer to map)

8. If you live the County, how long have you lived here?

| | Respondents | Percent |
|------------|-------------|---------|
| 0-4 years | 24 | 11% |
| 5-19 years | 68 | 30% |
| 20+ years | 132 | 59% |
| Total | 225 | 100% |

9. Tell us about your annual household income?

| | Respondents | Percent | 2020 ACS |
|------------------------|-------------|---------|----------|
| Less than \$50,000 | 37 | 17% | 32% |
| \$50,000-\$100,000 | 72 | 34% | 35% |
| Greater than \$100,000 | 104 | 49% | 33% |
| Total | 214 | 100% | 100% |

10. Do you own property and/or a business in Knox County?

| | Respondents | Percent |
|----------------------------------|-------------|---------|
| Own property | 161 | 81% |
| Own a business | 2 | 1% |
| Own both property and a business | 36 | 18% |
| Total | 200 | 100% |

EXIT QUESTIONNAIRE COMMENTS

11. Why did you choose to attend Ideas Week?

| ID | COMMENT |
|----|--|
| 2 | Carol Monty asked me to come. |
| 3 | I care about keeping a good quality of life here, and for future generations. |
| 4 | To see what this was all about, give ideas and decide if it is really going to do any good |
| | for my area and the county. |
| 5 | With hope that something can slow down Ball Homes from bulldozing down every |
| | tree & hill and Hardin Valley. |
| 6 | Knox County and particularly Hardin Valley needs someone to care about the |
| | development of our community and stand up for the people with smart planning. |
| 7 | Hardin Valley's lack of planning and holding developers to provide for what is to come. |
| 9 | To share my ideas and to learn of other's interests |
| 10 | To find out more about it and to give my input on how I want the county to grow. I'm |
| | disappointed there wasn't a presentation. |
| 11 | To make a difference. |
| 12 | I'm concerned about the constant exceptions made to allow development that is not |
| | consistent with the plans in place. Giving input when plans like this are being made is |
| | one way to ensure Knox County remains a beautiful place to live and to encourage |
| | healthier choices for our community. |
| 13 | To hopefully share a few ideas. We need some time for our developers and |
| | committees and citizens to figure out a direction to approach with plans, so we do not |
| | regret the situation in which Hardin Valley disappeared. |
| 14 | To share and explore ideas for sustainable development. |
| 15 | Encourage parks and greenways! |
| 16 | Very concerned about development without a plan and without infrastructure to |
| | support the plan. |
| 17 | Be able to provide input. |
| 18 | To have an opportunity to share and ask questions. |
| 19 | I'm frustrated with the amount of subdivisions and residential development that is |
| | occurring without other community investments in mind. |
| 20 | I am concerned about all of the developments in Hardin Valley. I am not against |
| | progress or development, but I am greatly disturbed as to how it is being done. |
| 22 | I have input on the development of the community. It would be nice to have a voice in |
| | what and how things are developed or even if it should be developed. |
| 23 | I was hoping to hear more information/plans about ideas for the traffic study and how |
| | the county was going to address concerns about school overcrowding and traffic |
| | congestion. I am very unhappy with all the current rezoning and constant destruction |
| | of green space. |
| 24 | I wanted to have a voice in the planning of Knox County's future. |
| 24 | I wanted to have a voice in the planning of Knox County's future. |

| 25 | Learn what the county officials are thinking and the support the protection of existing |
|----|--|
| | green spaces and wooded areas. |
| 26 | Stay current with plans. |
| 28 | Concern that population/economic pressures will turn my community into the congested, ugly mess we see in West Knoxville. Growth is inevitable, sprawl is not. Preserve agricultural lands and rural communities, along with wildlife and natural elements. |
| 29 | We need to preserve what we have. |
| 30 | To voice my thoughts and opinions on poor planning that is happening within Knox County. MPC never listens and this is a way we can be heard. |
| 31 | This is my home! |
| 32 | There has been too many sector plan amendments. |
| 33 | to gather information, state my opinions - no more subdivisions. |
| 35 | To provide inputs for future generations and to make sure our district of Gibbs was represented. |
| 36 | Like to keep Corryton as rural as possible. |
| 37 | Make my voice heard, hold our leaders accountable |
| 38 | To put my ideas of what our area needs for the future. |
| 40 | It is important to let those in charge at Knox County policies know what citizens |
| | expect and want! Even though development / growth is going to happen, we need to |
| | retain those things that make Knox County a great place to live. |
| 41 | I didn't want to miss the chance to impact my community vision. I want a progressive, beautiful, and friendly community. |
| 42 | Keep Knox County livability from deteriorating even more than it already is! |
| 43 | Growing concern over seemingly unmanaged growth creating sprawl. |
| 44 | To give input |
| 45 | Curious |
| 46 | I want to understand what is in the works and what happened to the previous plans that were present. How can I trust any documents put forward if they are no longer viable? |
| 47 | Opposition to irresponsible development. |
| 49 | Concern about rapid growth in East Knox County. |
| 50 | Concern about rapid growth and safety issues. |
| 51 | Carter High & Middle needs more traffic control |
| 52 | Concern for the direction that residential development is doing with lack of concern of the impact on rural areas. |

| 53 | To express my ideas and feelings related to development. There is a need for |
|----|--|
| | additional development, but my desire is that developments are better planned in |
| | order to be more harmonious with the way our East Knox County community lives. |
| | We need to utilize vacant commercial buildings in order to expand our commercial |
| | options. Our friendly, quiet, rural area needs to be developed in a manner that is |
| | consistent with that. Our county and our community, more specifically, has some of |
| | the last remaining rural, open areas that could be utilized to promote activity and |
| | tourism. The city of Lexington, KY is a great example. They have wonderful parks with |
| | small equestrian opportunities that draw people from all over the country. |
| 54 | Knox County planning and development in the past has prioritized sprawl and car- |
| | centric lifestyles. This has related in what I think is unacceptably congested and |
| | inaccessible development on the West side of the county where you are forced to use |
| | a car for even short trips and where you face traffic at every turn. Hopefully the County |
| | will learn its lesson as development spreads further in other directions. Develop |
| | smarter, mot sprawlier. |
| 55 | To see what's going on. |
| 56 | Out of curiosity. |
| 57 | Stay informed and provide input. As a representative of My Son Shines fund - founded |
| | solely to raise funds for a new playground and picnic shelter at Carter Sports Park. |
| | Hope to gain the support of the mayoral office and county commission to see this |
| | project completed. |
| 58 | Appreciate willingness to listen and exchange ideas. We care about the area for |
| | residence, recreation, and work. |
| 59 | Changes are hard, but I would rather have information and at least feel as if I had a say. |
| 61 | To see what new ideas you have. |
| 62 | Because we care about the future of our community and the preservation of our past |
| 63 | Show concern and have a voice. |
| 64 | Information and for finding opportunity. The time and location for the meeting works |
| | well for attendance. I do have interest in future development of roads and load |
| | development in Knox County and District 8. On additional meeting dates, convey that |
| | the time visits are over the times indicated - there is not a firm start where one would |
| | stay the entire time. |
| 65 | Unthoughtful development is ruining our rural/urban way of life. Let's develop |
| | thoughtfully with the big picture in mind. |
| 66 | Interested in smart growth - we want to preserve nature, beauty, wildlife, and East |
| | Tennessee along with the rural way of life. We are interested in making a difference in |
| | the rezoning and growth sector plan. |
| 68 | To help show that citizens care about planning. I have followed land-use issues for |
| | many years. It seems that developers have too much influence over the planning |
| | process and decisions on plan amendments and rezoning. Land is a finite resource, |
| | and it needs to be used accordingly to long-term planning rather than short-term |
| | profitability for developers. |

| $\mathcal{C}\mathcal{O}$ | To give input in a quality general plan that preserves what's good and improves what |
|--------------------------|---|
| 69 | To give input in a quality general plan that preserves what's good and improves what needs improvement. |
| 70 | Knox County's beauty needs to be preserved! I really want to see SMART development |
| 10 | happen rather than uncontrolled/uncontained growth. |
| 72 | Would like to see improvements in the County. |
| 73 | During a rezoning request, I have seen the lack of involvement of community |
| | members as well as deception of county officials. Citizens have to find their voice and |
| | use it. |
| 74 | Rezoning case in South Knoxville. Growth in Knox County is out of control. |
| 76 | Have input into future planning for my home |
| 78 | I want to be part of making Knox County stronger and better. |
| 79 | To understand the process and provide inputs. |
| 80 | Business and curiosity. |
| 81 | Desperately trying to make this County a place where my kids want to live. |
| 82 | We have to change the course from the direction we have over the past decade. |
| 83 | I have ideas to share that will improve property values: green space, greenways, bike |
| | lanes, parks, etc. These things also make my life more pleasant. |
| 84 | Push to improve Hillwood Ave. |
| 85 | I am interested in what happens in South Knoxville that will affect my grandchildren. |
| 87 | Informed way to give input. |
| 100 | I want to learn how to be a more effective advocate for my community in the land use/ |
| | zoning process. Citizens should not be helpless observers watching their quality of life |
| | and safety degrade by poor judgement and development biases in the planning |
| | process. |
| 101 | Knoxville needs a comprehensive growth plan that prioritizes preservation of green |
| | space and fiscally smart development. We need to make a recess or building and |
| | cealy with MPC easier and less steps. Much of downtown is dominated by party. Let's |
| | decrease party minimums in the downtown core to encourage need of transportation |
| | ad lower the cost of development and housing |
| 102 | Voice my opinion |
| 103 | I am new, want to learn the area, find land use planning interesting |
| 104 | I thought it was great more seriously- IDEA!!! I'm very committed to my community- |
| | I'm fascinated!!! |
| 105 | Because I care about my community. |
| 106 | 15-minute walk from home and I care about my hometown |
| 107 | A great opportunity to engage in the future of our community. |
| 108 | Always interested in hearing about what the future hold for our community |
| 109 | To provide feedback |
| 110 | We need better planning in county too many bad developments that are locked in. |
| ווו | I really want Knox County to invest in a sustainable future both financially and |
| | environmentally. Our built environment influences us. We can be happier, fitter, and |
| 170 | more efficient if we are intentional about urban design. |
| 112 | To learn more about my community and give input into possible improvements. |

| 113 | To take part in civic life to make my neighborhood concerns known to advocate for |
|------|--|
| / | more efficient and greener urban environment. |
| 114 | To share my concerns |
| 115 | I'm very interested in Knoxville/Knox County, helping residents have an improved |
| | quality of life and great affordable housing. I think the planning folks should |
| | encourage builders (I'm looking at you, Mike Stevens) to build for middle class and |
| 11.0 | poor people not just rich people. |
| 116 | To become more aware of the key issues and goals of others in this area. To |
| | contribute ideas which I feel are pertinent. |
| 117 | See a lot of growth and want to more thought and consideration in future developments. |
| 118 | As a teenager in Knoxville who bikes to school every day, I find it very important for |
| no | safe bike lanes to be made to keep commuters safe and encourage others to feel safe |
| | by biking |
| 119 | To advocate for a safer/happier/more economically viable count via increased density |
| 115 | and connection within our sprawling county |
| 120 | The organization I work for is involved on the Advance Knox Advisory committee. I |
| 120 | wanted to share ideas both personal and ones that have had an impact on the work I |
| | do. |
| 121 | Provide input to planning process |
| 122 | To provide feedback for litz and community improvements in Vineville and Knox |
| | County I have a great interest in city planning as an architecture student at U.T. |
| Onli | ne Input |
| 123 | It's my responsibility as a Knox Co resident |
| 124 | It's my responsibility as a Knox Co resident |
| 125 | We're not doing enough to combat climate change from our land use and |
| | transportation planning, and I don't want to live in an apocalypse in 25 years |
| 126 | l love my town |
| 127 | I am watching the growth in the Gibbs area, and it is concerning because there is no |
| | infrastructure to support it. |
| 128 | I would like to see Knox County do a better job of planning for the future. |
| 129 | We need to change from the status quo of transportation and development to create |
| | healthy, happy and connected neighborhoods for all Knox countians |
| 130 | Developer |
| 131 | To be involved |
| 132 | Knoxville is great but can afford to address certain issues like homelessness, cost of |
| | affordable housing, and traffic congestion. With all the improvements coming to |
| | Knoxville I hope Knoxville will maintain and improve infrastructure and not turn into |
| | Nashville |
| 133 | Grew up in Knox County and work in Knox County |
| 134 | interest in development. desire to see opportunities |
| 135 | Want to keep my location pretty and inhabit the area. |
| | A chance to give some feedback in a general setting. |

| 137 | It is important to share these ideas |
|-----|--|
| 138 | I care deeply about the county that my children are growing up in, and I want to do |
| | my best to help mold it into a sustainable city. We need to end up somewhere |
| | between the diverse but dysfunctional east coast cities, and the beautiful but |
| | exclusive cities of the West Coast. |
| 139 | To help share fresh ideas |
| 140 | Planning is important and improving quality of life for Knoxville citizens is important |
| | too |
| 141 | Because if we do not share, then the active 10% decides |
| 142 | I work in Knox County and would like to move here. |
| 143 | Deep love for our city and need to bring Fountain City to a focus. |
| 144 | Huge infrastructure deficits in Gibbs area that NEED to be addressed urgently. |
| 145 | It is important to take part in civic activities. Be a part to make a positive difference. |
| 146 | I Want the community to have lots of opportunities to get outdoors & exercise |
| 147 | Because people should participate in their government when they want their |
| | government to do something |
| 148 | When nothing gets done to fix the SoKno Connector, at least I can say I tried. |
| 149 | Interested in the future |
| 150 | I do love Knoxville and I want to see it improve. |
| 151 | Concern for destruction of area through rampant unplanned growth by opportunists |
| | who will never live in the area |
| 152 | Love/don't love our city so much. It has so much but needs so much. |
| 153 | l didn't attend |
| 154 | Because something has to change |
| 155 | Provide input to future development |
| 156 | My family recently moved from the Farragut area to Choto and have concerns |
| | regarding the amount of housing development in the area and the impact it will have |
| | on traffic congestion, which already exponentially increased in the last 18 months. |
| 157 | We love a lot of things about Knox County and are worried if the sprawl continues, |
| 150 | we'll lose what makes it great. |
| 158 | SOMETHING NEEDS TO BE DONE ABOUT BUILDERS TAKEN PROPERTY AND GIVING |
| 150 | NOTHING BACK BUT PROBLEMS |
| 159 | I am extremely concerned about the affect overdevelopment is having on our local wildlife. Yes, we have bear, bobcat, etc. living in Knox County. It must be protected. |
| 160 | Community input is vital to this process |
| 160 | Because I'm not able to drive and trying to get anywhere in this city is a nightmare |
| 162 | Because Knoxville is ugly, and I want to see it be a beautiful place to live. |
| 162 | Provide some input to support where I live. |
| 164 | Email Invite |
| 164 | I want to make Knoxville better and not see it become worse |
| 165 | |
| | Land use matters, air land and water are our only irreplaceable assets |
| 167 | I feel my opinions could be valuable and happy that Knox County is asking for them. |
| 168 | We desperately need bicycle access in Knox County |

| 169 | Wanted to express concerns that nobody else may have mentioned. | |
|-----|---|--|
| Mee | Meeting in a Box | |
| 170 | Member of Knox-Knox County Food policy council | |
| | | |
| 171 | Interested in food systems/policy work/research | |
| 172 | I am part of the food policy meeting and have sought to improve nutrition's food | |
| | access and healthy equity in Knoxville | |
| 173 | Concern about the move to take zoning appeals through the courts as a first stop, but | |
| | that was not the scope of this meeting. | |
| 174 | More involvement/ voice in the community | |
| 175 | Food Policy Council Meeting | |
| 176 | Learn the Planning in the community | |
| 177 | Food Policy Council Meeting | |
| 178 | It was held at the Food Policy Council which I attended | |
| 179 | To Learn more about the process and I have input on behalf of the social services | |
| | sector. | |
| 180 | FPC Member | |

12. Is there anything you would like to share about today's meeting or activities?

| ID | COMMENT |
|----|--|
| 2 | Great mind expansion. |
| 3 | I needed more time - can these ideas be entered online? |
| 5 | It may be happening too late. |
| 7 | the Mayor of Farragut shared about cost sharing so new development pays for road |
| | improvements and greenways, etc. |
| 9 | Not at this time, I will continue to view the website for updates. |
| 10 | Thank you - would have liked a presentation. |
| 12 | Well organized! |
| 15 | Staff was helpful, open and encouraging. |
| 19 | Currently Hardin Valley residents are forced to send kids outside of the community |
| | for youth sports because we do not have sports complexes available while other |
| | areas in surrounding counties, with considerably less resources, have available. |
| 20 | Thank you for hosting this event. |
| 22 | I was expecting more information on what ideas in the county has for our |
| | community. There was not very much notice for this meeting. They should have |
| | been better announced for the community. How can you gather input from the |
| | community if no one really knows it is even happening? |

| 23 | I don't feel this format was a good use of my time. No one seemed to answer my |
|----|---|
| | questions or was even interested in what I had to say. |
| 24 | I hope the input will be heard and future development will be for the good of the |
| | people of Knox County. Let's keep Knox a great place to live! |
| 26 | Thank you for the chance to voice concerns. |
| 28 | Protect our rural areas! |
| 29 | Together we can make a difference. |
| 30 | Very good and appreciated, take this knowledge and do something with it. |
| 31 | I sincerely appreciate your interest and willingness to listen to us. Thank you! |
| 32 | Advance Knox webpage needs more current information on outreach and progress. |
| 35 | Cathy Olsen was very informative and we appreciated her taking time to have a |
| | lengthy conversation with us. |
| 38 | I hope planning is listening to the residents and not just the developers. |
| 39 | the providers/assistants patrolling the public were friendly, courteous and helpful. |
| | They were well informed and knowledgeable. I appreciate them giving their Sunday |
| | afternoon to help us out. |
| 40 | I really appreciate the opportunity to have a platform to share my ideas. The people |
| | staffing this event were so helpful and friendly. |
| 41 | I thought there would be discussion groups to spark my ideas but it was helpful to |
| | talk to Jamie. |
| 42 | Good effort, good start. Will need to offer much more opportunity for citizens to |
| | discuss issues and cooperate with each other to develop better policies, plans, and |
| | implementation. |
| 43 | The environment is very friendly and positive, but we are in dire need of |
| | transportation alternatives. |
| 44 | Promote in newspapers and weekly or daily online publications requesting input |
| 45 | Tell us why our opinion matters? |
| 46 | Unimpressive. |
| 51 | No advertisement. |
| 52 | Thanks so much for the opportunity to discuss matters of concern for East Knox |
| | County. |
| 53 | It does feel as though we are being patronized and that no one really cares about |
| | what us actually needed. |
| 56 | Comfortable. |
| 57 | Great brainstorming and information collecting opportunity. Would like someone to |
| | speak at the event outlining how information is utilized at the end result of action. |
| 59 | The way you set up and had the stations with friendly people mad me more |
| | comfortable. |
| 62 | Thank you for providing this opportunity! |
| 64 | Communication is the key for developing superior relationships between county |
| | office holders and the home and landowners of the county. Maybe the city of |
| | Knoxville and the City of Farragut will consider to be on board for a unified process |
| | for developers across Knox County. |

| 65 | Let's get a great, big, and beautiful Knox County. Livable housing (preserve |
|-----|---|
| | wildlife/natural beauty), safe and adequate roads, recreational opportunities, |
| | business opportunities, and safe! Let's do it thoughtfully and intentionally - a win for |
| | everyone and a future worth building. I'd like to have more input going forward! |
| 66 | Good meeting, nice people - would like to come do more. |
| 68 | Thank you for hosting the event. You have made it easy to submit comments. The |
| | drawbacks I see is that the 4 idea stations tend to focus on things other than the |
| | actual planning process, while the planning process and the updated general plan |
| | will be the main result with the greatest long-term impact. So, in the future public |
| | participation events, please focus on the planning. |
| 70 | Good opportunity for decisions and input. |
| 72 | Loved the meeting. Would like to see more in the future. |
| 73 | Great idea! |
| 74 | The planning commission needs to be elected instead of appointed. A global look |
| | needs to be made during rezoning requests. |
| 76 | Maybe this time our thoughts and opinions will be valued. Please don't ask if you |
| | don't listen. Everybody likes the green spaces! |
| 79 | Minor typo on the cover sheet - all else very professional and inclusive. Nice work! |
| 81 | Not sure how but the meetings need more maps. |
| 83 | I would like a digest of what your organization took away from today and a summary |
| | of what your recommendations are to the political entities in Knox County: city, |
| | county, state, etc. |
| 85 | People managing each area was really helpful. |
| 86 | Good plan - need more people involved and get lots of input! |
| 100 | I hope this is a serious effort to consider citizen input, not just window dressing, It |
| | seems as if currently growth is the only goal of planning however haphazard and ill- |
| | advised. |
| 101 | Thanks, y'all! |
| 103 | I think maps showing the county in geographic context would have helped me. Also, |
| | some info on what has been done / specific challenges Knox county is |
| | contemplating. I learned a lot - it was good, don't get me wrong, but it didn't convey |
| | an air of real interest in getting informed feedback. |
| 104 | All info is very informative I've absorbed a lot + my creativity is excited!!!! |
| 105 | The "Activity" leaders were very personable. |
| 106 | It was great. Caring, thoughtful staff no complaints. Hope we can get the political |
| | will to carry out most of these ideas |
| 107 | Many thanks. |
| 109 | Well done, thank you for putting these on. |
| 110 | I don't have a lot of time for these sorts of things; but if I don't show up decisions will |
| | be left to those who do! |
| 112 | They are very organized and well- informed Maps are great I am pleased so many |
| | people are here I have so much pride in Knox County. It is a wonderful place to live |

| | We plan to continue living in Kney County for a long time. Since Lwas a teacher Lam |
|-------|---|
| | We plan to continue living in Knox County for a long time Since I was a teacher I am |
| 7.17 | very concerned about families. |
| 113 | I'd like to see more interaction between the participants |
| 116 | Glad it's available and wish more Knox countians had attended |
| 117 | Informative and hope these ideas help form the growth plan |
| 118 | I think these meetings are very important for the city |
| 120 | no |
| 122 | I hope these comments were useful and may leave for imprints in the near future |
| Onlin | e Input |
| 123 | No |
| 124 | We have to put more units per acre to make affordable housing and in flatter areas |
| 125 | I think that a whole lot of people still don't use social media or online activity. It would be a good idea to use the old-fashioned mail system to communicate with residents and get more inclusion. |
| 126 | I do not own property or a business, I am a renter, I have been priced out of the housing market with my wife, perhaps Knox County can limit investors from buying homes and that would allow locals to buy homes as first-time home buyers (I make over 150k a year by the way), the home problem is affecting all income levels. Quite rough. Please help us. |
| 127 | I think this is a great exercise. However, if citizens do not see enough action, the relationship between citizens and government will be further frustrated, and something like this will not work again. |
| 128 | I'm an architect who loves sharing ideas on how to improve land use and the local people's environment. |
| 129 | Land use is the biggest challenge - for climate change, for congestion, for equal access, for connectivity for everyone. Sprawling development is unattractive, inefficient, and costly in terms of public services. It's time to have some hard conversations about how our development patterns affect our lives. |
| 130 | Hope you are really listening and taking action. |
| 131 | The map image above in this section is too small. The Advance Knox project was mentioned in a recent email from Knox County Schools superintendent, Bob Thomas. It's good to see it being marketed across government. |
| 132 | I think they're great; keep doing it |
| 133 | Your public outreach does not work well for retired persons who are not following Knox County government on social media. |
| 134 | Keep it up |
| 135 | I hope they can reduce or organize the urban sprawl and traffic congestion. |
| 136 | Hiking is my favorite activity. I really love how many trails we have. |
| 137 | We must leave undeveloped space in the county! Not "green space" but space that is completely left ALONE! |
| 138 | Please continue gathering input from citizens. Many people have opinions and want to express them. Many are unhappy with the direction Knox County is heading in and these activities can help increase communication and transparency |

| 139 | Please give transportation options. It helps everyone. | |
|-------|---|--|
| 140 | Pay attention to your citizens. Too much of Knoxville's planning is unbelievably | |
| | disjointed and poor. | |
| 141 | Hope this information can be of help. God Bless | |
| 142 | I think growing up (increasing density) rather than out (sprawl, more suburbs) would | |
| | be beneficial on many factors to Knoxville. | |
| 143 | I would like confirmation of receipt of my survey comments. | |
| 144 | I appreciate the online option to increase access to the community | |
| Meeti | Meeting in a Box | |
| 145 | I enjoyed the meeting in the box discussion. I think the activities and dialogue can be | |
| | taken to under represented communities (Black/Latinx communities/non-English | |
| | speaking or immigrant communities) I appreciate the connection between food | |
| | policy and food system with city planning | |
| 146 | I thought it went well! Think it would be helpful to understand the history of Knox | |
| | Development which is the context for the future. | |
| 147 | It went great | |
| 148 | Great Job Liz! | |
| 149 | I would just say please preserve our greenspaces. I truly believe truly believe that | |
| | they are an asset to our community | |

13. Treasures Comments

| ID | SOURCE | COMMENT |
|----|---------------|---|
| 1 | Hardin Valley | Rural-charm and open space |
| 2 | Hardin Valley | Well run |
| 3 | Hardin Valley | Still a home town |
| 4 | Hardin Valley | Parks and rural feel |
| 5 | Hardin Valley | Great neighbors, beautiful lakes and hills |
| 6 | Hardin Valley | Natural environment, attitude of locals, school system |
| 7 | Hardin Valley | All the festivals and activities offered |
| 8 | Hardin Valley | Rural, farms, small communities |
| 9 | Hardin Valley | Convenience, availability for activities, desire to expand, grow and improve |
| 10 | Hardin Valley | It's beautiful here and community-oriented |
| וו | Hardin Valley | A thriving Downtown, recreational opportunities, urban wilderness, robust tree canopy, open-minded leaders, good city government. |
| 12 | Hardin Valley | Diversity, natural beauty and natural resources, parks and greenways, cultural attraction plays, concerns, opera, etc., good restaurants |
| 13 | Hardin Valley | Attracts many spiritual People and alternative healers |
| 14 | Hardin Valley | Market street, historic lakes and rivers, Melton Hill Park |
| 15 | Hardin Valley | Diversity of the big city and rural options |
| 16 | Hardin Valley | Rural parts, greenspace, parks |
| 17 | Hardin Valley | All farmland, small community base & knowing everyone |
| 18 | Hardin Valley | Natural beauty, rural community |
| 19 | Hardin Valley | Water sports, outdoor activities |
| 20 | Hardin Valley | Friendliness of People, generosity of spirit |
| 21 | Hardin Valley | Great People, beautiful area at the foothill of the Smoky mountains, offers a lot for culture, sports, religion |
| 22 | Hardin Valley | Good People, lakes and mountains, great place to raise a family |
| 23 | Hardin Valley | Natural beauty, greenways and walking trails |
| 24 | Hardin Valley | Community involvement, friendly atmosphere, improvement of diversity support in employment, cultural and recreational choice, lots of great restaurants |
| 25 | Hardin Valley | Good schools, low crime |
| 26 | Hardin Valley | Sailing, outdoor recreation, biking trails, rural feel |
| | | |

| 27 | Hardin Valley | Small-town feel, natural beauty, proximity to Downtown and |
|----|---------------|--|
| | | natural amenities like the Smoky mountains, open spaces, low |
| | | cost of living |
| 28 | Hardin Valley | Town atmosphere, mountains, UT, affordable, receptive People |
| 29 | Hardin Valley | Small Town Feel |
| 30 | Hardin Valley | County parks, Melton Hill, affordable |
| 31 | Northshore | Historic places |
| 32 | Northshore | Park land, open access |
| 33 | Northshore | Park land, open space, historic places, quaint character, |
| | | has amenities but not too big yet |
| 34 | Northshore | Low crime, great schools, parks, mountain views, |
| 75 | | lake access, outdoor recreation |
| 35 | Northshore | Conservation areas |
| 36 | Northshore | Preserved views |
| 37 | Northshore | Undeveloped ridges and hilltops, nice views of |
| | | lakes and mountains |
| 38 | Northshore | It is home! Protect the community |
| 39 | Northshore | Parks, woods, rivers, lakes, love the small community feel |
| 40 | Northshore | Mountains, woods, natural habitat, green spaces |
| 41 | Northshore | Parks and playgrounds |
| 42 | Northshore | Mountain views, lakes, trees, greenspaces, parks, trails |
| 43 | Northshore | Beautiful scenery, big town offering Small Town Feel |
| 44 | Northshore | Hiking trails, urban wilderness |
| 45 | Northshore | Parks and open land |
| 46 | Northshore | My dad being famous to Farragut |
| 47 | Northshore | A variety of things to do |
| 48 | Gibbs | The quiet, rural areas, peace and tranquility from the big city, rural protection. |
| 49 | Gibbs | Rural feel, Corryton, Farm land, Open space |
| 50 | Gibbs | Farms, agriculture, open space, rural |
| 51 | Gibbs | People |
| 52 | Gibbs | Sidewalks, greenways, parks, greenery, beauty |
| 53 | Gibbs | Family farming, historic buildings |
| 54 | Gibbs | We embrace and appreciate our roots and history, parks have greatly improved |
| 55 | Gibbs | Rural heritage, vistas, undeveloped parcels, mixed use |
| 56 | Gibbs | Inclusive of all People! |
| 57 | Gibbs | Beautiful views, good schools |
| 58 | Gibbs | House Mountain Park |
| 59 | Gibbs | Urban Wilderness |
| 60 | Gibbs | Undeveloped and natural parts of the County. |
| | 21883 | |

| 61 | Gibbs | Farms, open spaces, rural spaces preserved. |
|----|--------|--|
| 62 | Gibbs | French Broad River |
| 63 | Gibbs | Farmland, cows, deer, turkeys, barns |
| 64 | Gibbs | Natural beauty |
| 65 | Gibbs | Farms, undeveloped land, House Mountain |
| 66 | Gibbs | Farms, hometown feel |
| 67 | Gibbs | Historic buildings, Downtown |
| 68 | Gibbs | Quiet, peaceful, agriculture, accessible, quality |
| 69 | Gibbs | Assist in protecting our ecology and wildlife, farming/ranching |
| 70 | Gibbs | Ridgetop protection, protect rural areas, TDR's and conservation subdivisions |
| 71 | Gibbs | Bullfrogs croaking in the summertime |
| 72 | Gibbs | Preserve open land, no more subdivisions |
| 73 | Gibbs | Washington Pike, bud Hawkins, House Mountain natural area |
| 74 | Gibbs | Boruff Rd, Emory Rd, Ridgeview, Fairview and Booher, quiet |
| 75 | Gibbs | Parks and playgrounds for toddlers, entertainment |
| 76 | Gibbs | The wooded ridges and the few relatively under spoiled rural areas that still remain |
| 77 | Gibbs | Peace, low development |
| 78 | Gibbs | Cool events like robotics competitions and festivals |
| 79 | Gibbs | Greenery |
| 80 | Gibbs | Backroads to take other than the interstate |
| 81 | Gibbs | the People! |
| 82 | Carter | Parks |
| 83 | Carter | Rural areas; short commute from these areas to the city, farmers markets, diversity, People, career opportunities, agriculture |
| 84 | Carter | Rivers, mountains, wildlife, parks, greenspace, family values, history |
| 85 | Carter | It has farms; 7 Island Parks |
| 86 | Carter | 7 Islands; rural; Ramsey House; Community spirit; Cruze Farm |
| 87 | Carter | Lovely place to live. Nice location and still not too crowded compared to surrounding areas. I've lived here all my life and hopefully will continue to do so. |
| 88 | Carter | Undeveloped areas and hometown feel; running the backroads; less subdivisions |
| 89 | Carter | The Protected Town Zones |
| 90 | Carter | Rural/agriculture; land near the city; rural zoning that does not restrict freedom |
| 91 | Carter | 7 Islands State Park; rural areas with farmland; historic landmarks; river access; festivals |
| 92 | Carter | Ruggles Ferry; farms; land and community; low traffic |

| 93 | Carter | Protect Ruggles Ferry and other East Knox County rural communities |
|-----|-------------|--|
| 94 | Carter | Country; protesting about new developments on Ruggles Ferry |
| 95 | Carter | No excuse to be bored in Knox County - there's access to culture, entertainment, education, university, outdoor adventures with tons of lakes in our backyards |
| 96 | Carter | Farm land; historic homes and buildings; cemeteries; open space; caves; woodland |
| 97 | Carter | Rural farm; open land; agriculture |
| 98 | Carter | The Special Town Zones |
| 99 | Carter | Diverse careers; big city convenience with Small Town Feel |
| 100 | Carter | The rural feel of Carter and Strawberry Plains |
| 101 | Carter | Nature within 10 minutes; farm protection |
| 102 | Carter | Beautiful landscapes; thriving city life but with rural/outdoors not far away |
| 103 | Carter | Greenways, new schools and parks |
| 104 | Carter | Cruze Dairy Farm; Buttermilk and ice cream |
| 105 | Carter | Beaver Creek Blueway |
| 106 | Carter | Undeveloped land that has been in families for generations |
| 107 | Carter | Historic buildings and structures that tie us to history and provide a sense of place |
| 108 | Carter | Rivers, mountains, and farms; friendly People; our rural community |
| 109 | Carter | Our farm land is a rare treasure in Knox County along with nature, wildlife, and the country way if life |
| 110 | Carter | Local farmers who sell fresh, local food at market |
| 111 | Carter | Wildlife running around farms and in the countryside |
| 112 | Carter | Ridgelines and hillsides that provide a sense of location and variety of terrain |
| 113 | Carter | French Broad River, Shoreline, paddling, Blueway |
| 114 | South Doyle | Low taxes; not too big of a population |
| 115 | South Doyle | integrated urban/wilderness environment |
| 116 | South Doyle | Running community |
| 117 | South Doyle | Greenway system (although I'd love to see them all connected) |
| 118 | South Doyle | Scenic valleys and farmland; Tree canopy |
| 119 | South Doyle | Event locations like Dara's Garden |
| 120 | South Doyle | Rivers and quarries |
| 121 | South Doyle | Greenways and urban wilderness |
| 122 | South Doyle | the potential we have once we get a new mayor |
| 123 | South Doyle | Rural areas that left; farms need to be protected |
| 124 | South Doyle | Recreation; rivers, hiking, trails, rock climbing, caving, etc. |
| 125 | South Doyle | Rural areas; Downtown; Market square |

| 126 | South Doyle | Beautiful, naturalistic, historical, rural feel, great People, wildlife, recreational opportunities |
|-----|-------------|---|
| 127 | South Doyle | Parks dispersed well and not congested; market square; farmers market |
| 128 | South Doyle | Love of the land |
| 129 | South Doyle | Lakes, rivers, kayaking, bike trails, beauty |
| 130 | South Doyle | University of Tennessee - keeps culture and sports diversity alive |
| 131 | South Doyle | Surrounded by colleges from Barbering to Tech; reasonable choice of urban and rural living |
| 132 | South Doyle | Community; Greenery; Culture |
| 133 | South Doyle | South Knoxville not being West Knoxville |
| 134 | South Doyle | Urban wilderness |
| 135 | South Doyle | South Knoxville being less congested than other areas of Knoxville |
| 136 | South Doyle | Affordability |
| 137 | South Doyle | Urban wilderness; farming moving to a greener world |
| 138 | South Doyle | Close access to everything one needs |
| 139 | South Doyle | Streams, lakes and rivers |
| 140 | South Doyle | Opportunities available for family time and church |
| 141 | South Doyle | Changing all kinds of influence |
| 142 | South Doyle | The variety in geography - hills, hollers, water, plant life |
| 143 | South Doyle | Generational communication and neighborhoods |
| 144 | South Doyle | One can live in the city or the country |
| 145 | South Doyle | Rural life - agriculture and farming |
| 146 | South Doyle | Rural nature of South Knox; friendly People; good streets with available shopping; low taxes |
| 147 | South Doyle | Access to green space and parks |
| 148 | South Doyle | Mountain bike trails |
| 149 | South Doyle | Urban wilderness |
| 150 | South Doyle | Recycling centers; no city taxes; other government service trustee/license office |
| 151 | South Doyle | Some greenways |
| 152 | South Doyle | Nature, trees, wildlife, rivers, Smokey mountains |
| 153 | South Doyle | Knox County libraries |
| 154 | South Doyle | The rivers |
| 155 | South Doyle | Lots of access to water/lakes/rivers |
| 156 | South Doyle | Greenery |
| 157 | South Doyle | Rural area still in-tact |
| 158 | South Doyle | Parks and greenways |
| 159 | South Doyle | Urban wilderness |

| 160 | South Doyle | Fun Downtown |
|------------|--------------|---|
| 161 | South Doyle | Dogwood Arts trails |
| 162 | South Doyle | The weather |
| 163 | South Doyle | I love how various aspects of Downtown work together for good |
| 164 | South Doyle | Open spaces |
| 165 | South Doyle | The fact that we have a city, the suburbs, and the country all in |
| | | one county |
| 166 | South Doyle | Close to the mountains |
| 167 | South Doyle | Lit |
| 168 | South Doyle | Downtown |
| 169 | West | Campus Culture |
| 170 | West | Downtown Redevelopment |
| 171 | West | Historic Buildings |
| 172 | West | Trees & Natural Features |
| 173 | West | Tennessee Rivers |
| 174 | West | Proximity to World Class State & National Parks |
| 175 | West | UT Campus / Downtown |
| 176 | West | Biking /Greenways |
| 177 | West | Clustering Development so the Natural areas can flourish |
| 178 | West | Public access to waters & natural areas |
| 179 | West | Parks, Greenways, Trails, No Development on hillsides (in most places) |
| 100 | \A/oct | |
| 180 181 | West West | Small city feel Big city activities. Rivers/MTNS, Parks/ Greenways Parks / Green space |
| 182 | West | Biking on Greenways |
| 182 | West | Small Town Feel/ Greenspace / diverse Housing or living |
| 184 | West | Rural areas, Wildlife |
| 185 | West | Traditional, conservative values |
| 186 | West | Recreation areas |
| 187 | West | Urban, Wildness |
| 188 | West | Green Space, Low Traffic |
| 189 | West | Friendly People |
| 190 | West | I like the Parks and Greenways! |
| 191 | West | I love the Parks and Greenways! |
| 192 | Powell | People; University of Tennessee; Views; Geography; Temperate |
| | | climate; Motivated atmosphere |
| 193 | Powell | Disc Golf Courses |
| 194 | Powell | Bike trails; greenways; public spaces for the People |
| 195 | Powell | Four seasons; lakes; greenways; low taxes; good quality of life |
| 196 | Powell | Beaver Ridge Park and Copper Ridge Park |

| 197 | Powell | Parks; Sensible Government; Water Trail; Schools; Community | |
|-------|-----------------|---|--|
| | | Growth | |
| 198 | Powell | Family history; greenways; Smokey Mtns; cost of living | |
| 200 | Powell | Connections; family history; greenways | |
| Onlin | Online Input | | |
| 201 | Virtual Meeting | Scruffy | |
| 202 | Virtual Meeting | Hidden Gem | |
| 203 | Virtual Meeting | Scenic | |
| 204 | Virtual Meeting | Beautiful | |
| 205 | Virtual Meeting | natural beauty | |
| 206 | Virtual Meeting | Beauty | |
| 207 | Virtual Meeting | Low cost of living | |
| 208 | Virtual Meeting | Affordability People | |
| 209 | Virtual Meeting | Affordable | |
| 210 | Virtual Meeting | Weather | |
| 211 | Virtual Meeting | Climate | |
| 212 | Virtual Meeting | Four seasons and rain | |
| 213 | Virtual Meeting | Weather | |
| 214 | Virtual Meeting | beautiful weather | |
| 215 | Virtual Meeting | Four seasons | |
| 216 | Virtual Meeting | Spring | |
| 217 | Virtual Meeting | Weather | |
| 218 | Virtual Meeting | Walkable neighborhoods | |
| 219 | Virtual Meeting | Greenway system | |
| 220 | Virtual Meeting | Consistency in codes | |
| 221 | Virtual Meeting | Heritage | |
| 222 | Virtual Meeting | Music | |
| 223 | Virtual Meeting | Arts | |
| 224 | Virtual Meeting | Tennessee Theater | |
| 225 | Virtual Meeting | Bijou | |
| 226 | Virtual Meeting | Arts | |
| 227 | Virtual Meeting | Festivals | |
| 228 | Virtual Meeting | Muse | |
| 229 | Virtual Meeting | Zoo | |
| 230 | Virtual Meeting | Downtown | |
| 231 | Virtual Meeting | vibrant Downtown | |
| 232 | Virtual Meeting | Downtown | |
| 233 | Virtual Meeting | Downtown | |
| 234 | Virtual Meeting | History | |
| 235 | Virtual Meeting | Historic buildings | |

| 236 | Virtual Meeting | historic neighborhoods |
|-----|-----------------|---------------------------|
| 237 | Virtual Meeting | Good jobs |
| 238 | Virtual Meeting | Farm to table |
| 239 | Virtual Meeting | Farmers markets |
| 240 | Virtual Meeting | local restaurants |
| 241 | Virtual Meeting | Location |
| 242 | Virtual Meeting | Centrally located |
| 243 | Virtual Meeting | access to urban and rural |
| 244 | Virtual Meeting | proximity to other cities |
| 245 | Virtual Meeting | Proximity to large cities |
| 246 | Virtual Meeting | Centrally located in USA |
| 247 | Virtual Meeting | Seven Islands |
| 248 | Virtual Meeting | Natural environment |
| 249 | Virtual Meeting | Green space and diversity |
| 250 | Virtual Meeting | Urban Wilderness |
| 251 | Virtual Meeting | Water |
| 252 | Virtual Meeting | Ridgelines |
| 253 | Virtual Meeting | Green |
| 254 | Virtual Meeting | The rivers and ridges |
| 255 | Virtual Meeting | The open spaces |
| 256 | Virtual Meeting | Trees |
| 257 | Virtual Meeting | Nature |
| 258 | Virtual Meeting | Farms |
| 259 | Virtual Meeting | Mountains |
| 260 | Virtual Meeting | Open space |
| 261 | Virtual Meeting | Lake |
| 262 | Virtual Meeting | scenery |
| 263 | Virtual Meeting | Streams |
| 264 | Virtual Meeting | Farms |
| 265 | Virtual Meeting | Rivers |
| 266 | Virtual Meeting | Mountains |
| 267 | Virtual Meeting | Parks |
| 268 | Virtual Meeting | Ridge and valleys |
| 269 | Virtual Meeting | Nature |
| 270 | Virtual Meeting | Parks |
| 271 | Virtual Meeting | Parks |
| 272 | Virtual Meeting | House Mountain |
| 273 | Virtual Meeting | Tennessee River |
| 274 | Virtual Meeting | The access to water |
| 275 | Virtual Meeting | Waterfront |
| 276 | Virtual Meeting | river front |

| 277 | Virtual Meeting | Lots of trees |
|-----|-----------------|-----------------------------|
| 278 | Virtual Meeting | Greenery trees in spring |
| 279 | Virtual Meeting | Friendliness |
| 280 | Virtual Meeting | Sense of civic pride |
| 281 | Virtual Meeting | increasing diversity |
| 282 | Virtual Meeting | Friendly People |
| 283 | Virtual Meeting | People |
| 284 | Virtual Meeting | Preserve cultural landscape |
| 285 | Virtual Meeting | Preserve good soils |
| 286 | Virtual Meeting | Less developed hills |
| 287 | Virtual Meeting | Biking |
| 288 | Virtual Meeting | Hiking |
| 289 | Virtual Meeting | Diverse activities |
| 290 | Virtual Meeting | Greenway system |
| 291 | Virtual Meeting | Mountain biking facilities |
| 292 | Virtual Meeting | greenways |
| 293 | Virtual Meeting | More greenways |
| 294 | Virtual Meeting | Neighbors' rural areas |
| 295 | Virtual Meeting | Gibbs is rural mostly |
| 296 | Virtual Meeting | Rural areas |
| 297 | Virtual Meeting | Windy roads |
| 298 | Virtual Meeting | Barns |
| 299 | Virtual Meeting | The few farms that remain |
| 300 | Virtual Meeting | Rural atmosphere |
| 301 | Virtual Meeting | Rural |
| 302 | Virtual Meeting | Protect Farms |
| 303 | Virtual Meeting | Educational Opportunities |
| 304 | Virtual Meeting | Schools |
| 305 | Virtual Meeting | Bearden shopping area |
| 306 | Virtual Meeting | Big little town |
| 307 | Virtual Meeting | People |
| 308 | Virtual Meeting | Not overcrowded yet |
| 309 | Virtual Meeting | Small city with big event |
| 310 | Virtual Meeting | Friendly |
| 311 | Virtual Meeting | More EV charging |
| 312 | Virtual Meeting | Thoughtful high density |
| 313 | Virtual Meeting | Improved traffic flow |
| 314 | Virtual Meeting | Neighborhood Connectivity |
| 315 | Virtual Meeting | More walkable |
| 316 | Virtual Meeting | Transportation options |
| 317 | Virtual Meeting | Better bike ways trails |

| 318 | Virtual Meeting | Promote public transportation |
|-----|-----------------|---|
| 319 | Online Input | The variety of urban and rural settings. I can get from the good food of downtown to open fields in south Knox in 15-20min (or a 30min bike ride). |
| 320 | Online Input | That there is so much amazing outdoor activity. I think of it as year-round summer camp for adults (in a good way). |
| 321 | Online Input | Parks and family friendly and dog friendly areas |
| 322 | Online Input | Services and programs at senior centers |
| 323 | Online Input | The opportunity to recreate outdoors with the many parks and trails. |
| 324 | Online Input | Amazing outdoor activities - particularly the trails in South Knox. |
| 325 | Online Input | The cost of living |
| 326 | Online Input | South Knoxville. IT is where I live, and I love it. I also love North Knoxville. Being in the foothills of the smokies and east TN is the greatest thing ever. |
| 327 | Online Input | Variety of living areas, ease of reaching shopping, schools, hospitals |
| 328 | Online Input | Knoxville is a good-sized town that still has a small-town feel. |
| 329 | Online Input | It's a very livable city, lots of green spaces for families at all socioeconomic levels to enjoy free activities outdoors. |
| 330 | Online Input | As a parent who's child is nor grown to all of 21 why have they not considered another middle and or high school hall is becoming a 2nd Farragut? |
| 332 | Online Input | Peaceful and quiet! Family oriented. |
| 333 | Online Input | The beautiful geography and people. |
| 334 | Online Input | I love the areas, developed and not, that have retained large trees and natural settings. Subdivisions are necessary for family housing, for housing families in places convenient to public services and necessary retail outlets, but we need to preserve some places for our native wildlife and plant life to flourish. |
| 335 | Online Input | My immediate family lives here. |
| 336 | Online Input | 1.Knox county does a very good job of prioritizing our important needs and managing our money AND I enjoy the friendliness of community. |
| 337 | Online Input | I love the combination of natural beauty and access to a thriving downtown. |
| 338 | Online Input | The abundant access to outdoor recreation and the proximity to the mountains. |
| 339 | Online Input | Recreation within a short drive. Music venues. Food options. Easy commute to work and home. |

| 340 | Online Input | I enjoy that many areas still are in farming use or forested. Natural areas are important to the well-being of us all. I appreciate the lakes and waterways and the opportunity for outside recreation. Knox County and Knoxville also have a good mix of businesses and restaurants to visit and support local establishments. |
|-----|--------------|---|
| 341 | Online Input | Great people, beautiful!! Increasing diversity |
| 342 | Online Input | The natural beauty of the Knoxville region, the vibrant downtown and all the resources that UTK provides from sports to the arts. |
| 343 | Online Input | Outdoor activities! |
| 344 | Online Input | I love that Knox County feels both small and large, that each community and neighborhood has an identity and a culture unique to that space. I love that wherever you go you see People growing food, raising chickens, honoring, native plants, and that there are place to eat, drink, play, and shop in our neighborhoods. I hope that as we grow, we can stay rooted in the things that make a community feel at home, trees, parks and green spaces, access to water for recreation, art, and more. I hope that our community continues to grow in a way that keeps each area unique. |
| 345 | Online Input | Rivers, streams, mountains, the few walkable areas we have |
| 346 | Online Input | The Urban Wilderness and Ijams Nature Center, and all of our historic buildings and houses |
| 347 | Online Input | Beautiful outdoor spaces, mostly friendly community, diversity, great restaurants |
| 348 | Online Input | I love the proximity to mountains, lower traffic, and green spaces. |
| 349 | Online Input | location |
| 350 | Online Input | Rural areas, urban wilderness, beautiful S Knox County wildlife, downtown restaurants and festivals |
| 351 | Online Input | The promise of more bike friendly, long-distance greenways that go far beyond the busy parks and small greenways. |
| 352 | Online Input | Neighborhoods that include green spaces and identities, a growing attitude that we can work together across all neighborhoods to address housing, transportation and gun violence |
| 353 | Online Input | The beauty of farms and nature. In the last few years, it seems like there are many subdivisions going in. Sometimes less is more. Not everyone wants to live with 20+ houses next to them. Please focus on quality NOT quantity. |
| 354 | Online Input | Small town feel |

| 355 | Online Input | Central location to southeast. Proximity to mountains and lakes. |
|-----|--------------|---|
| | | Green space. Downtown. University of Tennessee |
| 356 | Online Input | I think Knox County is the perfect size. We are large enough to have a university, a ballet, an opera, a thriving downtown, theaters, a hockey team, lots of restaurants and shopping choices, and yet we are small enough that you can get from one end of town to the other most days within 30 minutes and you are likely to run into someone you know as you go about town. I love our beautiful green landscape and the untouched ridges and hillsides. I love the city/country feel of Knoxville, where we still have rural areas and farmland, where you can take an easy drive to see wide open fields and tree-covered ridges and then go downtown and be in a walkable, urbanized, pedestrian- friendly space that feels like a bigger city than Knoxville actually is. |
| 357 | Online Input | The wide variety of activities available for enjoymentparks, music, theatre, art, restaurants, etc. |
| 358 | Online Input | I enjoy the things that enhance and highlight our natural amenities such the many greenways, parks, waterfronts. Ijams is fantastic steward of our beautiful surroundings. |
| 359 | Online Input | downtown |
| 360 | Online Input | I love the revitalization of downtown and areas surrounding! I love the walking trails! The focus on art and culture and music in our outdoor spaces and community activities! I want to learn more about the hidden treasures and history in our area and pass that information on through the library! |
| 361 | Online Input | Still large amounts of green space. |
| 362 | Online Input | Peace and quiet |
| 363 | Online Input | TN and Bijou Theatres, Music venues, Big Ears Festival, local restaurants (not chains). |
| 364 | Online Input | The scenic beauty, which sadly is disappearing due to overdevelopment. |
| 365 | Online Input | It has evolved to a modern fun city, with great music and concert opportunities. Great outdoor space and close proximity to the mountains and lakes. |
| 366 | Online Input | Wooded ridges and urban forest areas with trails and greenway connections |
| 367 | Online Input | Beautiful area, affordable living and I grew up here |
| 368 | Online Input | Tax structure and conservative base. |
| 369 | Online Input | The greenways are such a blessing to the county. Please continue to support the current greenways and expand them into new areas! |

| 370 | Online Input | The best thing about Knoxville are the streams, coves, hills, |
|------------|------------------------------|--|
| 570 | oninie input | valleys, forests. You can go from one end of the county to the |
| | | other to see and get anything you could need or want. |
| 371 | Online Input | Walking parks and sporting events |
| 372 | Online Input | Trees and greenways |
| 373 | Online Input | Parks, there are many places to go and experience the great |
| | | outdoors here. |
| 374 | Online Input | Country feeling yet close access to the city. |
| 375 | Online Input | Natural environment |
| 376 | Online Input | The inner city is redeveloping into a viable community |
| 377 | Online Input | Growing number of multi-use trails and greenways |
| 378 | Online Input | Beautiful scenery, nice people. |
| 379 | Online Input | Market Square, Greenways, Accessibility to the mountains, The |
| | | Arts |
| 380 | Online Input | I love areas like Turkey Creek or Northshore town center. I love |
| | | that they are well maintained. Other areas such as central |
| | | Avenue and south Knoxville along the river are all great places |
| | | as well where I notice there is much attention to landscaping, |
| 701 | | sidewalks, etc. |
| 381 | Online Input | Small town feel with big city amenities |
| 382 | Online Input | I like the distinct differences between areas of the county. I like |
| | | that there are still views in the county and not too many tall buildings or dense population. The rural character of certain |
| | | parts of the county is very appealing. |
| 383 | Online Input | Market Square, Greenways, The Arts |
| 384 | Online Input | I treasure the community engagement in Knox County. I |
| | | appreciate that everywhere you go in Knox, there are People |
| | | willing to engage and shape the community. |
| 385 | Online Input | Parks and greenways, festivals downtown |
| 386 | Online Input | I love the "settler spirit" found in this valley of the Smokies. The |
| | | courage it took for settlers to cross the mountains to see what is |
| | | on the other side and carve out a life by being self-sustaining is |
| | | still alive and thriving in the entrepreneurial spirit that is being |
| | | nurtured in the downtown shared working spaces, business |
| | | incubators, and the vibrant and eclectic artistic community. It |
| 707 | Oralina a lucara et | provides big city variety, but small community feel. |
| 387 700 | Online Input | Cool place to live, lots of green space and generally safe! |
| 388 389 | Online Input Online Input | It is still (barely) recognizable as a town in Tennessee. I love Knox County's many miles of trails and greenways for |
| 202 | | hiking, running and biking. |
| 390 | Online Input | The Scenery |
| 391 | Online Input | Downtown Knoxville and the river. |
| | | |

| 392 | Online Input | The beauty of having a county that is urban, suburban and rural all in one. It has it's challenges but you can have a little bit of everything. And I hope we can create a plan that can keep it that way. Increase density in the city and fill vacant lots, maximize suburban housing options and preserve open land if possible. |
|-----|--------------|---|
| 393 | Online Input | Reasonable taxes |
| 394 | Online Input | I REALLY like the fact that the county is comprised of both urban and rural areas. I think it has a good balance of both, which I appreciate, having moved here from a largely urban area. If you're in the city and want to go for a hike, you can do so without taking a road trip. Likewise, if you're on the farm but want to do some shopping at the mall, it's feasible. |
| 395 | Online Input | The mix of nature and city life |
| 396 | Online Input | The way of life |
| 397 | Online Input | The parks and Greenways |
| 398 | Online Input | The ability to have access to quality arts and culture from the city while still being able to live in the mountains. Also really love the growth of greenways, blueways, and the urban wilderness. |
| 399 | Online Input | I've lived here all my live, all my family lives here in Knox County so it feels like home to me. I love the atmosphere of working downtown you're within walking distance to Market Square/shops/restaurants and also home of the Big Orange Tennessee Vols! |
| 400 | Online Input | Our outdoor spaces |
| 401 | Online Input | Green spaces |
| 402 | Online Input | the variety and proximity that Knox County gives. |
| 403 | Online Input | Peace |
| 404 | Online Input | parks |
| 405 | Online Input | Outdoor activities and variety of activities to from culture, outdoors, food, beer, and sports |
| 406 | Online Input | Green space |
| 407 | Online Input | Outdoor spaces & The Arts |
| 408 | Online Input | I love how our area has almost everything you'd need but is still "quiet" enough to be a small area. I know it's growing but I am enjoying our quiet little special spot while it's still a little secret. |
| 409 | Online Input | Green areas |
| 410 | Online Input | That hopefully they are NOT teaching kids CRT or sexual preference in Elementary |
| 411 | Online Input | Park and outdoor spaces |
| 412 | Online Input | Parks, bike trails, outside spaces |
| 413 | Online Input | The community |

| 414 | Online Input | We love the People who make Knox County a nice place to live. |
|-----|--------------|--|
| 415 | Online Input | I am not really in love with Knox Co anymore. There is too much building without any thoughts concerning infrastructure. New neighborhoods and apartment complexes pop up without giving any thought to roads/traffic, if the schools can handle the additional students, etc. |
| 416 | Online Input | Landscape |
| 417 | Online Input | I love that I can get across town in about 15 minutes without major traffic snarls. I love that we have a diversified economic base that is stable and organically growing. I love that we hold ourselves out as "The Maker City" and "Scruffy City". I love that we embrace and support entrepreneurship. I love that Knox County feels safe. I love that many are working for the betterment of us all. I love that we continue to build and maintain parks, greenways, trails, blue ways and more. |
| 418 | Online Input | Our Parks and Waterways are beautiful Treasures. Our uninhabited lands reflect the Natural beauty of Tennessee (Smokey Mountains lush vegetation and natural animal habitats. Therefore, there needs to be a cap or limit on all these contractors building these ugly, cheaply made & constructed Smithbilt manufactured clone homes, and quit building only expensive high-rise apartments geared only for rich college kids whose families who can afford luxury apt. living. Quit busing in so many homeless People from other states who continually clog up community resources, creating barriers and red tape for legitimate single moms who want to work and provide for their families but can't because the system is soooo overburdened with Chronic homeless People who choose that lifestyle to avoid dealing with responsibility in society. Quit marketing to all the People from the other more expensive cost of living states (Ca, New York, Fla, Up North, etc. to move here just because they have money in their pockets, so they keep buying up all the available property causing ridiculous surges in housing & land prices. Now the typically middle-class Native Tennesseans & (especially low-income families) are pushed completely out of the housing market. They can't even afford to buy their own homes anymore, pay rent or even keep the houses that's been in their families for generations of Tennesseans from here!!!(It's all about money and it's getting worse. It's a serious housing crunch and No one from here can afford a house anymore. So why does the City & County of Knoxville keep buying up all the property for commercial development, if you are going to keep putting your Indigenous citizens out into the streets? :(|
| 419 | Online Input | Convenience |
| -1J | | Convenience |

| 420 | Online Input | Urban wilderness |
|-----|--------------|---|
| 421 | Online Input | The Possibility for Diversity |
| 422 | Online Input | I love the People and the down-home feel within a city. I love Market Square, L&N Stem, Tennessee Theatre, Knoxville Children's Theatre, and Fort Dickerson Earthen-works fort. |
| 423 | Online Input | The 4 beautiful seasons of weather. |
| 424 | Online Input | Not a another, Knox County is being ruined |
| 425 | Online Input | Country city living. Not to fast not to slow |
| 426 | Online Input | Greenways and parks |
| 427 | Online Input | Good public schools |
| 428 | Online Input | I used to love everything about Knoxville but now all I want to do is get away from it and it's sad because My husband and myself grew up here. People used to be friendly, everyone lived their lives slow and were happy about it, if you were broke down 20 People would stop and have you going in no time and chances are you knew someone they knew and could say thank you with a batch of cookies or pie now you better call a tow truck and it could be a mile down the road and still take 20 minutes to get to you from all the traffic and People moving here. They are over running this once small but great town and turning it into Nashville and y'all are just sitting back and letting it happen to line your pockets. Don't act like you care because from where a lot of us stand you don't. |
| 429 | Online Input | Great for families! Lots of free family activities and water parks |
| 430 | Online Input | I love that it has multiple seasons and there was affordable housing, even in Farragut. |
| 431 | Online Input | Natural beauty, the forests, and hills |
| 432 | Online Input | Views of the mountains, Lakeshore Park, McFee Park, downtown Knoxville, beautiful trees and views of the river. |
| 433 | Online Input | The freedom to worship without fear of persecution. |
| 434 | Online Input | The close vicinity to the Smoky Mountains. |
| 435 | Online Input | The Greenways, Urban Wilderness, Farmer Markets, Art and music integrated everywhere. |
| 436 | Online Input | Community and family aspect, lots to do outdoors |
| 437 | Online Input | The people. |
| 438 | Online Input | The parks. This area is beautiful (second only to GSMNP) but the options to take our kids is great. We also love the historical parts and Civil War history. I do wish that was celebrated more. I know Farragut is their own quasi-government but the battlefield of Campbell Station is about gone thanks to development. I wish it was preserved as a park. |
| 439 | Online Input | I live in Cedar Bluff and I appreciate that there are so many resources near my apartment. I have grocery, clothing, and housewares shopping nearby and a variety of restaurants. I also |

| | | have a greenway that connects right to my door for a connection to nature. |
|-----|--------------|---|
| 440 | Online Input | Conservative place to live |
| 441 | Online Input | the beautiful mountains and the fact that houses are still set far apart when there are not housing developments. People are generally nice and well behaved and there is mostly tolerance for diversity. What I love is the activism, the lively Black Lives Matter Movement, the dance and yoga community and the beginning, finally, of some movement and repairing of the horrible racism in East Knoxville against the Black community there. The city has completed policed and neglected the area from the Women's Basketball Hall of Fame all the way down through Austin East. The county is beginning to take small steps to repair this horrible damage to the community it has caused. |
| 442 | Online Input | Knox County has the ability to make repairs and improvements when needed. |
| 443 | Online Input | A university town |
| 444 | Online Input | People's sense of staying loyal to supporting local businesses |
| 445 | Online Input | Green spaces, farms, open country |
| 446 | Online Input | Baker creek preserve |
| 447 | Online Input | Parks and open spaces |
| 448 | Online Input | Downtown and the connected urban neighborhoods. Greenways and Parks. |
| 449 | Online Input | Golf and outdoor activities |
| 450 | Online Input | Diverse gathering of people. I moved here from out of state and love the variety of People you meet here and all the spaces we have to gather (particularly market square / gay street). |
| 451 | Online Input | The beauty and the people. |
| 452 | Online Input | The variety of activities. The growing restaurant scene. The close proximity to the national park. The urban trails. Affordable cost of living. |
| 453 | Online Input | How well kept the public spaces are including roadsides and medians? |
| 454 | Online Input | WILDLIFE - DEER, FOX, RABBITS, SQUIRRELS, WILD TURKEYS, BIRDS, BATS. THEIR HABITAT IS BEING DESTROYED AND THE ANIMALS ARE BEING DISPLACED DUE TO EXCESSIVE MULTI- HOUSING DEVELOPMENTS. STOP THE MADNESS! |
| 455 | Online Input | Rural space!!!!!! Please do not let it be one a bunch of suburbs :(|
| 456 | Online Input | Small Town Feel |
| 458 | Online Input | I love how much nature we have in the county and the amount of space reserved for parks. |

| 459 | Online Input | I love the rural parts of Knox County the most. What little scenery in the rural parts we have left should be valued and protected. Agriculture needs to continue to be treasured. |
|-----|--------------|--|
| 460 | Online Input | Pristine rolling hillsides |
| 461 | Online Input | I love the location and its history. I especially love how we are close to the beautiful smokies as well as close to Knoxville's downtown. |
| 462 | Online Input | The scenery with access to hiking trails and public parks |
| 463 | Online Input | The natural environment that has yet to be disturbed by human development; the waterways; the awareness by many that natural spaces in the temperate deciduous biome unique to east Tennessee is an incalculably important but fragile asset that must be protected and preserved now and for future generations. |
| 464 | Online Input | Cost of living, TREASURE the few rural areas 19th e Gibbs area is being overwhelmed with uncontrolled building right now. The schools are full, the roads are not safe for the amount of current traffic, much less what is coming from current plans. PLEASE help stem this !!! |
| 465 | Online Input | The natural world that is being destroyed by uncontrolled development |
| 466 | Online Input | All the greenery and friendly people. I don't like all the traffic on John Sevier. We need better infrastructure before we build more homes. |
| 467 | Online Input | People |
| | | |

| 100 | | The mean left |
|-----|--------------------|--|
| 468 | Online Input | The people!! |
| | | We have lived in Knox County for 17 years. |
| | | We are known as halfbacks. |
| | | I never realized that we were Yankees until we spoke. Our |
| | | neighbors welcomed us in, and I believe we are the oldest. Our |
| | | neighbors have trusted us to babysit their children for their date |
| | | nights or emergencies. We couldn't ask for a better community |
| | | than Harrison Spring. |
| | | A new road was built to alleviate the accidents at the Hardin |
| | | Valley exit off of Pellissippi 162. |
| | | It's nice to see NO shrines for People who have been killed at |
| | | the exit. It made our road safer. |
| | | We need parks for the children. Too many drugs today. Maybe |
| | | they could be outside and not on computers. |
| | | |
| | | The vast growth in Harden Valley area is exciting. New stores are |
| | | popping up all the time. For us we have everything at our |
| | | fingertips. |
| | | My husband is a fan of Five Guys he would enjoy having one on |
| | | Hardin Valley Road. |
| | | Covid has changed the country and we must show the respect |
| | | to those changes and embrace them. Life is what it is now so |
| | | we must pull ourselves up by the bootstraps and move toward. |
| | | My 75th was yesterday. I love our country and my husband was |
| | | in the Air Force in the 60's. Our first born was in the Air Force. |
| | | Knox County has a diversified population. People from all over |
| | | the country and the world come here to live in TN. We must |
| | | embrace our new neighbors and welcome them. Our American |
| | | flag stands for greatness and represents Knox County and what |
| | | we stand for as well. |
| | | We need to keep up with the potholes on 75 and side roads. |
| | | Knox grew very fast these past 17 years. |
| | | I hope this helps convince your committees that Knox is worthy |
| | | for any grants, etc. available for roads and bridges. |
| | | |
| | | Thank you for your time. |
| (60 | Oralina a luana ut | Barbara |
| 469 | Online Input | Opportunities to do all sorts of different activities. |
| 470 | Online Input | I love the paradox of intimacy and metropolitan entertainment. |
| | | Knoxville feels friendly, safe, and urbane. |
| 471 | Online Input | The coffee shops, the parks, and the presence of non-profits and |
| | | churches |
| 472 | Online Input | It feels like a safe place to live, the mountains around are |
| | | beautiful, and the land (what little that still exists) offers a |
| | | peaceful setting. |
| 473 | Opling Input | |
| - | Online Input | Scenic, beautiful area! |
| 474 | Online Input | Beautiful, full of opportunity and adventure. |

| 475 | Online Input | Activities |
|-----|--------------|--|
| 476 | Online Input | The parks and the greenways. I enjoy going to downtown once a week to volunteer at WDVX, but it is the parks and the greenways that enrich my daily life the most. |
| 477 | Online Input | I am a resident of Hardin Valley and like the beauty and scale of our West Knox County community as it feels very livable and convenient to the places we live, work and play. |
| 478 | Online Input | Access to nature, and the walkability of the greenway system/downtown/Sutherland Ave. areas |
| 479 | Online Input | Fields of cows and horses. |
| 480 | Online Input | Some pockets of wonderful natural beauty remain, small-town feel to many communities through traditions like the Karns underpass and the home-made personal signs on the Karns pedestrian bridge over Oak Ridge Highway, low cost of living is a plus (though wouldn't mind paying more to get some better local planning and education), excellent location with regard to climate and we rarely have major natural disasters (knock on wood's). |
| 481 | Online Input | The parks and greenways. The downtown revitalization with restoration and reuse of old buildings. |
| 482 | Online Input | I loved Krutch Park as a quiet refuge to eat my lunch for the first 20 years I lived here. But I'm not fond of it anymore since it was remodeled. It's not really that kind of refuge from urban stress anymore that Mr. Krutch envisioned. While the cleanup and landscaping of the stream was certainly an improvement, the destruction of the vegetation that surrounded and sheltered it has severely degraded its identity. I love art in public places, but too much was crowded into Krutch Park instead of placing it in other spaces that deserve some as well. |
| 483 | Online Input | Most new developments outside of the city center are poorly planned and horrendously uniform. There is little or no thought given to make it possible to walk to schools, community centers, neighborhood shopping, playgrounds, community gardens and for kids to go play with their pals who may live just a few hundred feet away, but cannot be reached safely on foot, by roller board or bike, etc. |
| 484 | Online Input | Ijams Nature Center, The Knoxville Zoo, The Knoxville Arboretum, The UT Gardens. Beardsley Farm. Three Rivers Market, ET History Center, McClung Museum of Natural History & Culture, Highlander Center, Beck Cultural Center, Bijou, Tennessee Theater, MUSE, KMA Sorely missing the Candy Factory, which was a great place for many community activities! Nothing has come even close to replacing it. |

| 485 | Online Input | The greenery / landscape |
|-----|--------------|---|
| 486 | Online Input | The geographical area. |
| 487 | Online Input | The green spaces and parks |
| 488 | Online Input | I love the family friendly atmosphere, I love the park spaces for us to go as a family, I love the horse farms and farmland in West Knox County. |
| 489 | Online Input | Natural beauty and accessibility to outdoor activity opportunities |
| 490 | Online Input | Climate, low cost of living, mountains close by |
| 491 | Online Input | Small Town Feel. |
| 492 | Online Input | Small Town Feel and neighborly attitude of people. Not over developed like Nashville. |
| 493 | Online Input | (1) The quality of life and amenities that we naturally have in East Tennessee (mountains, rolling hills, rivers, lakes and streams, the climate having all four seasons); (2) a community that is large enough to have great shops, restaurants, recreational and entertainment activities, etc. but not so large that it has some of the problems of larger metro areas like Atlanta, Memphis, Nashville, etc.; (3) cost of living; and (4) as a native of East Tennessee (Kingsport), the culture and People of East Tennessee Southern hospitality and congeniality, a strong faith community, generally conservative politically such that traditional values are still honored and are important to the overwhelming majority of the population. |
| 494 | Online Input | I love that we have/had a lot of green space but at the rate of growth and the counties willingness to let builders buy up land that will change soon. I think the best thing Knox County could do is require all unused building/living spaces be remodeled and filled prior to allowing in future building permits to be issued for ANY and ALL contractors. This should be one of the top priorities of KNOX COUNTY and it's government |
| 495 | Online Input | That you can still get around without too many major traffic headaches. It makes the County very livable, which is why I want to live here. If we don't build the proper transportation infrastructure, before allowing so many building permits, we will kill the livability of Knox County. Quality of life is way more important than growth at all costs. Do not allow it to become just another congested area. Focus on Quality over quantity. If we do that growth will continue at an even pace. We don't want what has happened in Nashville or Austin. That was poor planning on the transportation side. |
| 496 | Online Input | Although it is a city, there is a lot of "country" about it many parks and greenways |

| 497 | Online Input | Lakes, creeks, ridges, green areas, parks, and access to these areas. |
|-----|--------------|---|
| 498 | Online Input | The proximity to rivers and mountains. Until roughly the last 18 months, it was the proximity without traffic. Traffic has now become a significant issue in the Farragut/Choto area. |
| 499 | Online Input | Small population. |
| 500 | Online Input | The mix of city and country which you can get to and from in a relatively short amount of time and distance. |
| 501 | Online Input | Access to a lot of public parks, greenways, and waterways, free parking everywhere, lots of trees |
| 502 | Online Input | lots of vegetation |
| 503 | Online Input | It's a welcoming city for everyone! |
| 504 | Online Input | What used to be a small country type county, no longer with the rapid growth of postage stamp subdivisions being built |
| 505 | Online Input | It is NOT overdeveloped but unfortunately will be soon |
| 506 | Online Input | The View of The Smokies and the dogwoods. |
| 507 | Online Input | Knoxville and its surrounding area is one of the best cities in the country for outdoor activities. One can live in a good-sized metropolitan area while still having access to almost any outdoor activity: hiking, kayaking, mountain biking, etc. To focus on one specific place, the Urban Wilderness development in South Knoxville and its continued development is a positive. |
| 508 | Online Input | the mix of rural/residential/city properties |
| 509 | Online Input | Opportunity |
| 510 | Online Input | Parks and green areas. |
| 511 | Online Input | I love our diversity |
| 512 | Online Input | Low cost of living |
| 513 | Online Input | Great schools, healthcare and restaurants |
| 514 | Online Input | Proximity to the Smokies, all four seasons, great weather, outdoor opportunities, and low cost of living. |
| 515 | Online Input | Natural beauty, fine public schools, and friendly communities offering access to a full range of businesses and services |
| 516 | Online Input | All the small businesses opening |
| 517 | Online Input | The green spaces and landscapes. That there are neighborhoods tho they are becoming fewer that are thoughtfully planned out and incorporate green spaces. That not every neighborhood is one where neighbors are built on top of each other |
| 518 | Online Input | Parks and dogs parks |
| 519 | Online Input | Parks, greenways, biking opportunities, green space, and a country/urban feel. |
| 520 | Online Input | The parks and the dog friendliness of the area. |

| 521 | Online Input | Nestled between the verdant Appalachian and Cumberland mountains, our valley home is beautiful, green, and vibrant - a nurturing place to live, learn, and grow. |
|-----|--------------|--|
| 522 | Online Input | I love the greenways! I also love the variety of restaurants that are available. |
| 523 | Online Input | You can immerse into a downtown city, suburb or rural/mountain/lake experience depending upon your interests. Example, live in a suburban area but go downtown for entertainment, etc. Love the parks, greenways and thankful Knoxville is relatively safe. |
| 524 | Online Input | Diversity of neighborhoods and how many activities there are to do in and around Knoxville. |
| 525 | Online Input | The growth potential and the people. Knoxville has a big city vibe in a smaller metropolitan area compared to a larger TN city i.e. Nashville. The people are what brings the best out of the area. I learned that this past weekend at the Rossini Festival downtown. |
| 526 | Online Input | The outdoors. I enjoy biking, running, walking, climbing, swimming, really anything outside. Knoxville is placed geographically in an amazing spot where the weather is comfortable outside a lot of the year. I hope Knoxville continues to take advantage of its outdoor spaces and its unique geography. And I hope that as Knoxville grows, it becomes more densely populated in built areas rather than removing green areas around Knoxville. |
| 527 | Online Input | vibrant downtown, green spaces, |
| 528 | Online Input | The natural beauty |
| 529 | Online Input | The diversity of the People from all parts of our country and the world. The conservative attitude of our Knox County legislative body. |
| 530 | Online Input | I live in the county dry hollow/ Kimberlin Hgts. area it's low residence, agricultural and I love that I don't have a neighbor that's within spitting distance, we have wild turkeys and deer if these huge housing developments are allowed to move in this will all be ggone, sobig high density housing leave us alone |
| 531 | Online Input | The expanding downtown space, and beautiful parks. |
| 532 | Online Input | The people |
| 533 | Online Input | Cost of living is reasonable, and we can celebrate our faith with family and friends |
| 535 | Online Input | Remembering what the traffic patterns were several years ago before construction and development ruled the growth of Knox County. |
| 536 | Online Input | Honestly- that we are holding conservative values - it effects all things in policy |

| 537 | Online Input | The natural landscape of the area. It needs to be preserved because it is our greatest asset. |
|-----|--------------|--|
| 538 | Online Input | I love our green spaces, parks, the work of Legacy Parks and Knox County Parks and Recreation, gardens, blue ways like Beavercreek, and our commitment to continue to fund and support recreational green spaces, |
| 539 | Online Input | Our parks and greenways; lovely neighborhoods; thriving downtown; music, theater and other great activities all around the city and county. |
| 540 | Online Input | The smaller-ish town feel, maintained architecture and history. |
| 541 | Online Input | The amount of hiking/biking trails in the county. Especially in West Knoxville with the Concord trails. |
| 542 | Online Input | The outdoors! The trees and scenery! |
| 543 | Online Input | Green spaces. Forests. Land that is still wild and is a habitat for wildlife. |
| 544 | Online Input | I can leave work at 4p and go on vacation every day. The ability to have that small town feel and all of the outdoor recreation opportunities with hiking, boating, wildlife, fishing, hunting, bird watching, and lakes. I can go to a different restaurant every night (not fast food) and never go to the same place twice in a month. And we're 2 hours from several lakes, the Smokies (national park), and several state parks. We can be in Nashville, Chattanooga, Asheville, or Lexington is 2-3 hours. Close to home, there's not just one option for recreation; There's 30 or 40 options for all of that stuff. I can get my kayak out and be on the water in 5 minutes. Or be at the really awesome Knoxville Zoo in 15 minutes (one of the best zoos in the nation). In 2 hours, I can be snow skiing in NC, or in a Chalet in Gatlinburg, or going to the TN (Chattanooga) Aquarium, or be hiking in the Smokies, or hunting in middle TN. For wildlife, this is the most biodiverse region in the nation and one of the most biodiverse in the world (reference: TVA biodiversity policy, and US FWS). We should have an entire section of the Knoxville Zoo showcasing what is in our backyards. (What is living in our lakes is already show cased in the TN Aquarium - Chattanooga). |

| 545 | Online Input | The old farms and agriculture connect us to our past, and they |
|-----|--------------|--|
| 545 | Onine input | support economic activity like the Market Square Farmers |
| | | Market and Cruze Dairy Farm. This land should be preserved, |
| | | |
| | | because once it is converted from agricultural or open space to |
| | | another use, it never reverts back to ag. |
| | | The rivers, hillsides and ridgetops give us scenic vistas and a sense of place. |
| | | The Urban Wilderness and Parks provide valuable areas for |
| | | outdoor recreation, and the Urban Wilderness is an economic driver just by itself. |
| | | |
| | | The increased diversity of residents is a blessing and benefit to our community. |
| | | 5 |
| | | Knox County's rich stock of old buildings - particularly |
| | | downtown, but also in smaller communities like Ritta, Corryton, |
| | | Hardin Valley, etc. connect us to our past heritage and give us a |
| | | sense of place. These buildings and structures need to be |
| | | preserved. |
| | | Established neighborhoods, with significant tree canopy, |
| | | sidewalks - those are lovely places to live and recreate. Trees |
| | | and forests - I really like that aspect of Knox County. I don't like |
| | | the barren subdivisions built with nary a tree in site after the site |
| | | was cleared and graded. |
| | | I also want to say what I don't like about Knox County (things to avoid): |
| | | - The 10-mile long commercial strip that is Kingston Pike / I-40, |
| | | a design which encourages locals to use the interstate for daily shopping needs |
| | | - Low development standards, i.e. not requiring a tree in the |
| | | yard of every new house, or not requiring sidewalks in new |
| | | subdivisions. |
| | | - Lack of walk/bikeability in unincorporated Knox County |
| | | - Approving land development before transportation, |
| | | education, emergency services, utilities, recreation are planned |
| | | or implemented for an area |
| | | - Lack of strong vision that serves as a North Star for |
| | | development. There are lots of aspirations in the sector plans, |
| | | but little follow-through with implementation. Take the East |
| | | County Small Area Plan - full of great conservation ideas, but |
| | | never implemented |
| 546 | Online Input | Nestled between the verdant Appalachian and Cumberland |
| | | mountains, our lovely green valley home is water-rich and |
| | | beautiful. Its natural resources are the backbone of its appeal |
| | | and generously support our most basic needs, something we |
| | | can no longer take for granted. Clean water and wild forests |
| | | |
| | | and fields support healthy recreation and attract visitors that |
| | | support our economy. |

| 547 | Online Input | The combination of homes AND NATURE. However, there is beginning to be an imbalance, as farm and nature woods are being torn up to fill with housing. Our area is getting overcrowded. We NEED to preserve nature. Please do not change zoning on the 58 acres up for voting. My family is neighbor to this land, and we don't want this crowing on every side. We need green, park area, trails We want to keep our nature and wild animals near us. Please vote against the rezoning on this land! |
|-----|------------------|---|
| 548 | Online Input | What I love most is Knox County's remaining opportunity and potential to conserve, preserve and enhance our natural environment, conserve and preserve our historical resources for posterity and the wish that future Knox Countians will appreciate and respect the compounding value of these assets over time: irreplaceable, un-affordable if you wished so. Our most valuable Asset: Our rural, agrarian culture, land; especially, our Holston and French Broad corridors and waterways. Farmland and wildlife habitat do coexist (we can do much better) and with the appropriate management and protection policies will help protect our air and water quality while providing ascetically pleasing, environmentally sustainable enhancement to our counties overall quality of life and food security |
| 549 | Meeting in a box | Abundance of parks and outdoor green space (jams, lakeshore, etc.) |
| 550 | Meeting in a box | Local community farms like Beardsley and co-ops like Three Rivers |
| 551 | Meeting in a box | Close Distance from the University of Tennessee to downtown market square (How they are tightly connected) |
| 552 | Meeting in a box | Diversity of festivals and celebrations (Hola festival, Greek festival) |
| 553 | Meeting in a box | Good sense of community and centering local businesses |
| 554 | Meeting in a box | Downtown - Market Square, Gay st., etc. |
| 555 | Meeting in a box | Great parks/trail systems - World's Fair |
| 556 | Meeting in a box | University of Tennessee |
| 557 | Meeting in a box | historic neighborhoods |
| 558 | Meeting in a box | Festivals/Concerts |
| 559 | Meeting in a box | The sense of community present and support for local businesses and farms. Especially in the downtown / SoKnox area there are many local businesses and restaurants that are always busy, rather than large chain stores and restaurants. The downtown farmers market (MSFM) is also a great place for small farms and producers |

| 560 | Meeting in a box | The Urban Wilderness, the parks and greenways, and House Mountain. I love the farmers markets and farms including urban farms. I love our access to water along the Tennessee River. I love that even as we are growing, we still have a small town feel. |
|-----|------------------|--|
| 561 | Meeting in a box | Greenways and nature spaces (its free and accessible relatively) |
| 562 | Meeting in a box | Mindfulness communities (I practice yoga) |
| 563 | Meeting in a box | Parks, greenways, urban wilderness |
| 564 | Meeting in a box | Downtown - businesses, restaurants, farmers market |
| 565 | Meeting in a box | Easy access to most places I'd like to go |
| 566 | Meeting in a box | Most neighborhoods are walkable or bikeable |
| 567 | Meeting in a box | Access to nature (Ijams, smoothies*, quarries, urban wilderness in general) |
| 568 | Meeting in a box | Active, engaging community - running/biking clubs, breweries; New 2 Knox |
| 569 | Meeting in a box | Active nonprofit community |
| 570 | Meeting in a box | Welcoming people from diverse backgrounds |
| 571 | Meeting in a box | Walkable/bikeable parts of the city |
| 572 | Meeting in a box | Open streets |
| 573 | Meeting in a box | Farmer's markets |
| 574 | Meeting in a box | Sense of community support |
| 575 | Meeting in a box | Diverse backgrounds and values throughout the community |
| 576 | Meeting in a box | Historic sites and beautification (parks and greenways) |
| 577 | Meeting in a box | Greenways |
| 578 | Meeting in a box | Parks |
| 579 | Meeting in a box | Ease of access to smoky mountains |
| 580 | Meeting in a box | Development of downtown area |
| 581 | Meeting in a box | University of Tennessee |
| 582 | Meeting in a box | Green spaces |
| 583 | Meeting in a box | Accessibility and mobility in the city of Knox (Its easy to get places in a car) |
| 584 | Meeting in a box | Opportunities to access local food at farmers market |
| 585 | Meeting in a box | KCPL - Make sure funding is preserved and increased |
| 586 | Meeting in a box | Cultural diversity |
| 587 | Meeting in a box | That it is urban, suburban, and rural all in one county |
| 588 | Meeting in a box | The rich history/historical buildings and locations |
| 589 | Meeting in a box | Urban Wilderness - Ijams and Forks of the River and William Hostie etc. |
| 590 | Meeting in a box | Arts and Entertainment |
| 591 | Meeting in a box | Proximity to national parks and state parks |
| 592 | Meeting in a box | Public parks |
| 593 | Meeting in a box | Greenspaces |
| | | |

| 50 (| | |
|------|------------------|---|
| 594 | Meeting in a box | Events and festivals |
| 595 | Meeting in a box | Small business scene, lots of markets and local products |
| 596 | Meeting in a box | Growing variety of restaurant options |
| 597 | Meeting in a box | Scenery - rolling hills and views of the mountains |
| 598 | Meeting in a box | Historical homes that are well maintained |
| 599 | Meeting in a box | Sense of community |
| 600 | Meeting in a box | Large but still small - City with lots of opportunities, activities and festivals. Bust just outside of each direction you are in country/rural |
| 601 | Meeting in a box | Somewhat easy to get around until you get into certain sections or neighborhoods you are unfamiliar with (can get turned around) |
| 602 | Meeting in a box | The people are kind |
| 603 | Meeting in a box | Its beautiful |
| 604 | Meeting in a box | Great schools |
| 605 | Meeting in a box | Great government |
| 606 | Meeting in a box | Community participation |
| 607 | Meeting in a box | Service available to those in crisis |
| 608 | Meeting in a box | Community development in progress |
| 609 | Meeting in a box | Access to mainstream resources |
| 610 | Meeting in a box | Informative meetings and groups |

14. Places Comments

| ID | SOURCE | COMMENT |
|----|---------------|--|
| 1 | Hardin Valley | Put a preserve in Hardin Valley, specifically on N Campbell Station Road. |
| 2 | Powell | Need a park in Ritta/Gibbs community greenspace for |
| | | walking/ball fields |
| 3 | Hardin Valley | Allow the Hillside Protection Guidelines to become part of the |
| | | ordinance for Knox County. |
| 7 | Hardin Valley | Too much traffic in the morning and evening. I hope there is |
| | | no emergency because you would definitely get stuck! |
| 8 | Powell | Re-evaluate process for rezoning properties; marry the process |
| | | better; rezonings before understanding uses fully |
| 9 | West | Kingston Pike desperately needs to be widened in front of |
| | | Bearden Elementary |
| 15 | West | Remove invasive plants species from 3rd Creek Greenway, |
| | | Bamboo, English Ivy, Chinese privet, Honeysuckle vine, brush, |
| | | Euonymus, and worst of all Kudzu persistence might kill them |
| | | all. |
| 19 | West | Would like to see more walkable mix-use spaces |
| 25 | Powell | More disc golf courses; expand greenway spurs and |
| | | connections where possible; connect greenways to nearby |
| | | communities (oak ridge, Clinton) |
| 27 | West | More Sidewalks, More, Trees & Strict Urban growth boundaries. |
| | | Sidewalks on North Shore Dr. |
| 31 | Hardin Valley | Mellow Hill Park; Fix the boat crunch for low water. |
| 33 | West | Hubs of Community resources & connections around schools |
| 37 | West | Expanded sidewalks, multimedia access. People walk/bike on |
| | | dangerous two-way roads. |
| 39 | West | Fix crossing for bikes. This is the missing link connecting N/S I- |
| | | 40 Neighborhoods |
| 43 | West | Build up East Magnolia shopping, Restaurants, not just fast |
| | | food. Hotels. New Reno affordable housing for existing |
| | | residence. |
| 49 | Powell | Love the new library and walking trail |
| 55 | Powell | Improvements to Beaver Creek are greatly appreciated; I'm |
| | | concerned that efforts continue to preserve and protect if from |
| | | developments that would contribute to erosion or pollution |
| 85 | Hardin Valley | Improve/update "Hardin Valley Community Park" off Hickory |
| | | Creek. |
| 91 | Hardin Valley | Hardin Valley must stop allowing subdivision growth. We do |
| | | not need any more! |

| 97 | West | More transit supportive land use. Can't serve Car-only suburbs |
|-----|---------------|--|
| | | with Transit/Walk/Bike, but we keep on increasing car-only diversity =impossible traffic |
| 111 | Hardin Valley | Improve infrastructure before approving more subdivisions; Reduce the number of homes per acres; Have developers put in turning lanes and greenways. |
| 117 | Hardin Valley | Protect as much farmland and greenspace as possible; Create mixed-use, town centers with high density living, businesses, public transit, and more |
| 123 | Hardin Valley | Support the infrastructure and make sure it can support all of the new development; Don't put so many homes in such a small area; Preserve some of the natural beauty of the area; Country Commission needs to actually physically see the areas they are approving for more developments. |
| 125 | Hardin Valley | Enforcement of speeding vehicles in area subdivisions. |
| 129 | Hardin Valley | Each new building residential addition should pay a fee towards roads, schools, parks, sewers, etc. |
| 135 | Hardin Valley | Developers need to provide money for road improvements, schools and provide green space that can actually be used; Make the new neighborhoods more attractive with 1-2 homes per acre, not 3 to 4. |
| 141 | Hardin Valley | Have a sector dean, stick to it, stop all the one deviations and density of housing approaches. Roads cannot accept all new traffic congestion. |
| 142 | Hardin Valley | Currently we do not have any facilities for youth sports in Hardin Valley, In dire need of a sports complex. |
| 147 | Hardin Valley | Posting information about current and future construction sites and deadlines for road construction projects, particularly Ball Road and the eastern sector of I-640. |
| 148 | Powell | Make Knox County cleanest and most pristine county in State of TN "Trash Control" |
| 154 | Powell | Midway Road Industrial Park: prime farmland, USDA Grant for payback, repurpose failed industrial park |
| 159 | Hardin Valley | Now, the ED of the planning commission answers to both mayors, which could make the position political. Return to a system where the ED answers to the planning commission executive committee. |
| 160 | Powell | Need library and senior center |
| 165 | Hardin Valley | Improved dog parks and recreational spaces throughout densely populated areas and for rural communities' protection for waterways. |
| 166 | Powell | Cluster commercial |

| 171 | Hardin Valley | We need to protect the beauty of East Tennessee, it is the very thing that attracts people - protect the hills, trees, and topography! The County should adopt slope rules. |
|-----|---------------|--|
| 172 | Powell | Preserve farmland transfer of development rights |
| 177 | Hardin Valley | Slow down subdivision development. |
| 178 | Powell | Tools such as -TDR -conservation neighborhood -ridgeline protection (strengthened and codified) |
| 222 | Hardin Valley | Stop adding subdivisions without adding new roads and infrastructure and utilities. |
| 228 | Hardin Valley | MPC and Commissioners should not personally benefit "economically" from new solutions and business growth. |
| 234 | Hardin Valley | Growth of housing needs to be balanced across the whole county. Right now, it is concentrated in Hardin Valley. |
| 240 | Hardin Valley | Make it more obvious when politicians are beholden to the developer. |
| 246 | Hardin Valley | Have infrastructure in place before approving new developments. |
| 252 | Hardin Valley | Concentrate high density housing in the downtown area and grow infrastructure to support nearby. Preserve rural character of areas throughout Knox County. Even people who live in downtown density like to be able to get away from it and into nature. |
| 258 | Hardin Valley | Make the Planning Commission more responsive to resident's concerns on subdivision approval; Reduce the number of developers on the PC. |
| 261 | South Doyle | Incentivize infill to control sprawl |
| 267 | South Doyle | Protect our rural areas/agricultural regions |
| 273 | South Doyle | Protect our greenways, parks, and trails |
| 274 | South Doyle | Take advantage of infill housing opportunities |
| 279 | South Doyle | Curb growth for infrastructure concerns |
| 280 | South Doyle | Preservation of rural Knox County |
| 285 | South Doyle | Planned growth, not growth at all costs to the treasures, quality of life in the County |
| 286 | South Doyle | More progressive agendas - investment developers need to be held accountable for infrastructure and school impacts |
| 291 | South Doyle | Protect streams in South Knox and other rural communities |
| 298 | South Doyle | Speed control |
| 303 | South Doyle | Complete the Knox-Blount Greenway and make it go all the way to the Smokies. |
| 306 | Hardin Valley | Stop cutting off ridge tops for development as other counties have required developers to cease doing to preserve the beauty of the land. |

| 309 | South Doyle | Protect farmland and purposeful development; follow the growth plan |
|-----|---------------|--|
| 312 | Hardin Valley | Require developers to replace trees cut or stop deforesting areas. |
| 318 | Hardin Valley | Build infrastructure first before development and in preparation for planned development. |
| 324 | Hardin Valley | MPC members and Knox County Commission should be banned from accepting money for campaigning or investment ties with developers - it is a conflict of interest. |
| 333 | Hardin Valley | Hardin Valley needs a park, greenway instead of all of the Valley being houses, apartments, condos, etc. |
| 339 | Hardin Valley | Change zoning designation for park next to Karns H.S.; the employment center of the Karns Business Park could allow an air polluting industry to be located next to a residential area and school - without allowing planning County Commission to do anything about it. It will hurt adjacent property values and quality of life. |
| 351 | South Doyle | Traffic calming within neighborhoods |
| 353 | South Doyle | Protect historic Flenniken House on Maryville Parkway |
| 354 | Carter | Invest in Forks River to make it an attractive parka and economic hub for the County. |
| 357 | South Doyle | Global development mindset in growth - allow number of developments to an area and allow the community to acclimate |
| 360 | South Doyle | Continue to improve parks across the county with updated play structures, walking paths, and scenery |
| 365 | South Doyle | Desperately need a covered bus stop at Kroger's and W. Young High Parkway |
| 366 | South Doyle | New housing developments should have green space and safe areas for outside play and conversation |
| 369 | Northshore | No buildings on ridgelines and hillsides, which were supposed to be protected. |
| 370 | South Doyle | S Knox Road - Keep rural areas - quit deforestation; honor existing neighborhoods; keep development near major roadways; affordable housing; support local and public schools; reduce congestion |
| 371 | South Doyle | Need more utility water and sewer in parts of South Knox |
| 372 | South Doyle | I would love to have a stronger introduction to South Knoxville at the end of the Henley Bridge - "Welcome to Knoxville" to strongly identify our area |
| 376 | Hardin Valley | Create and protect green spaces for use by people and wildlife. Presently, that which draws people is being destroyed. |
| 382 | Hardin Valley | Need walking paths/bike paths along roadways for safety and health of residents. |

| 388 | Hardin Valley | Need parks and play areas as community expands. |
|-----|---------------|---|
| 393 | South Valley | Provide appropriate infrastructure associated with new developments |
| 394 | South Doyle | Small boat access to rivers, bodies of water and more. More public swimming access and litter control |
| 399 | South Doyle | Stop proposed development at 8802 Sevierville Pike - 4.5 houses per acre |
| 400 | South Doyle | Would love to see remaining blighted and yet to be filled buildings be improved |
| 405 | South Doyle | Require developers to adhere to code and overlays |
| 406 | South Doyle | More sidewalks along roadways. People like to walk, especially in nice weather. |
| 412 | South Doyle | Spruce up Chapman highway - close to Knoxville the Kudzu has overgrown. |
| 418 | South Doyle | Some South neighborhoods are a disaster, unfortunately |
| 419 | Northshore | More walking, biking trails like Farragut; Tree preservation; Keep the water accessible to our lakes and trees are our gold. |
| 420 | Carter | There needs to be more sidewalks, crosswalks, greenways connecting Carter high School to the surrounding resources that students use. |
| 424 | South Doyle | More parks; preserve wildlife; safer roads; no uncontrolled growth |
| 425 | Northshore | Conserving land/ Have a 'max' on developing subdivisions. |
| 426 | South Doyle | Develop in 'pods' in different areas in the County; no more mega mansions |
| 431 | Northshore | Concentrate density around major corridors - leave rural areas with more open space and/or land bank those areas. |
| 432 | Carter | New turn and exit at middle school, traffic backs up on highway if turning to Carter school road. |
| 438 | Carter | Great place to develop a town center concept with some vacant land that could accommodate high-density transit centers and more. |
| 443 | Northshore | Mixed-use projects |
| 444 | Carter | Promote development of existing commercial properties on Asheville highway; No more sprawling subdivisions that eat up rural acreage and its scenery; Greenways; Improve Carter Sports park area; Make use of river areas/public access. |
| 449 | Northshore | Our parks are beautiful, great trails in the area. |
| 456 | Carter | Widen Carter Mill Rd to McCubbins - it's one lane and a dangerous and more houses are going in |
| 461 | Northshore | Reserve space for new schools |
| 462 | Carter | Implement the concept in the East Community Plan - this is not a development area for Midary Path Houses. |

| 468 | Carter | Shoreline easement with legacy parks along rivers |
|-----|---------------|--|
| 471 | South Doyle | All main roads should have a parallel sidewalk or greenway |
| 473 | South Doyle | Combine some city and county services |
| 474 | Carter | Conserve the Riverdale Community |
| 477 | South Doyle | Sidewalks throughout neighborhoods |
| 479 | South Doyle | Suttree and Island Home Parks are good examples of amenities for kids |
| 480 | Carter | Quality development for the business park; golden opportunity to make a great place. |
| 484 | Gibbs | Filing bankruptcy after a subdivision is started and houses are sold leaves homeowners vulnerable to the weem of another developer. Property values are important, especially if it isa families one and only investment. |
| 485 | South Doyle | do not want Knox County to develop like Atlanta |
| 486 | Gibbs | Work to preserve agricultural lands and rural communities; Preserve wild areas, ridgetops, streams, woodlands, etc., |
| 489 | Gibbs | Pre-plan for infrastructure to go in before housing, commercial, etc.; Do not build 4 lanes on Tazewell Pike or any more of Emory Rd; traffic calming. |
| 490 | Gibbs | Agriculture designations on a planning map should carry more weight than the desires of a developer's profits! |
| 492 | Gibbs | Ensure historical site preservation of East Tennessee history center and expand "hands on" history options |
| 494 | Hardin Valley | Would like to see park and recreation areas developed in Hardin Valley and not more houses as the farms and land are sold |
| 495 | Gibbs | If it is green, then leave it alone and let it grow. It is growing houses the scenery changes from grass and trees to concrete, asphalt, and buildings. |
| 498 | Carter | Support of the fundraising efforts of My Sun Shines Funds to build a new playground and picnic shelter at Carter Sports Park in partnership with Knox County. We need mayoral and County Commissioner support! |
| 500 | Hardin Valley | Reduce the number of homes per acre for new developments. Improve the roads to support the traffic already here. Better police presence to enforce speed. |
| 502 | Gibbs | When farms are sold restrict development - farms produce food. |
| 504 | Carter | Find some type of affordable place for the homeless so they won't trash areas with their camps |

| 506 | Hardin Valley | Have a clue about the unrestricted growth of congested subdivisions in Hardin Valley that the road system cannot and will not be able to handle and that is causing pollution and mud downstream in Connors Creek that is discharged into Melton Hill Lake. The work offender is Ball Homes - they get whatever they want regardless of the negative effects on the community. |
|-----|---------------|--|
| 507 | Gibbs | Any subdivisions being built in Gibbs + Corryton must have sidewalks |
| 510 | Carter | We understand the need for development, but it needs to be more well thought out. Localize/focus development to areas that are equipped to handle it. During development/planning stages. Help maintain the rural character of this area while bringing more business to commercial areas. |
| 513 | Gibbs | To improve the use of the Corryton Ballfield and playground. |
| 514 | Gibbs | The County should not bear the burden for the consequences of a new development. When roads need expansion, schools are crowded, and infrastructure needs improvement - these costs should fall squarely on the developer's shoulders. They want it, they pay for it. |
| 516 | Carter | Parks in Carter are lacking attention compared to South, West, and North Knox |
| 519 | Gibbs | Slow down developing in Hardin Valley and allow it to catch up with all that has been approved but not yet begun - we really need to see the impact. |
| 520 | Gibbs | Preserve rural feel and working farms in Corryton. |
| 522 | Carter | Encourage new grocery shopping to come Carter, we need more options |
| 525 | Gibbs | Protect the farmland in Gibbs; Provide sidewalks in addition to the pedestrian bridge - we need our kids to get to school safely. |
| 527 | Gibbs | Preserve our farms; Update our high school; Focus on keeping Gibbs and surrounding areas to the small hometown standard that they have been. |
| 528 | Carter | Widen Carter Road. A lot of traffic from subdivisions and the road is really narrow |
| 531 | Gibbs | Hold developers accountable to the promises they made in developing and make sure they follow through. |
| 533 | Gibbs | Walking trails connect them into a system, maybe following the creek? |
| 534 | Carter | Carter is not family friendly - where can kids go to hang out? |
| 537 | Gibbs | Connect the Washington Pike entrance to Northeast Knox County |
| 539 | Gibbs | Conservation style subdivision with connected trails for children |

| 540 | Carter | A better and nicer park in Knox County would be nice, maybe improvements to Pascal Park. |
|-----|---------------|---|
| 545 | Gibbs | Protect the scenic views that still exist in Knox County. |
| 546 | Carter | We have tons of abandoned buildings in the city - if we need housing, they should be restored buildings first. It is ridiculous not to utilize the resources we already have. |
| 550 | South Doyle | More greenspace preservation in Southeast edge of county |
| 551 | Northshore | More school development - we have great schools, but they are already at or above capacity which concerns me. |
| 552 | South Doyle | Encourage people to use cars less; shopping and food closer to where people live |
| 556 | South Doyle | Preserve Flenniken Farm and rehabilitate 2 nearby superfund sites |
| 558 | South Doyle | Activate the open space around Stock creek with a greenway |
| 562 | South Doyle | Kudzu is awful |
| 563 | Northshore | Comprehensive review of school locations and forward plans; Keeping/adding parks; Keeping as many untouched locations as possible. |
| 569 | Hardin Valley | Require developers to contribute things that make neighborhoods healthier - for example, sidewalks, parks, stormwater development, donations to support building new schools, emergency services, etc. |
| 570 | West | Preserve Knoxville College Campus, Mechanicsville, TN |
| 575 | Hardin Valley | Impose adequate facilities fee on development so that growth has a net zero effect on revenue. |
| 576 | West | Fly over Bridge at intersection of Northshore and Kingston Pike so traffic does not have to stop |
| 581 | Hardin Valley | Additional upscale restaurants in Hardin Valley area. |
| 582 | West | Wilderness and Farmland of Hardin Valley needs to be protected from thoughtless single family home neighborhoods |
| 583 | Gibbs | Take care of the extended cultural landscapes that are important to the appreciation of historic places |
| 584 | Carter | An agriculture/vocational center for advanced skills/educational training |
| 585 | South Doyle | Vestal is part city and county - needs redevelopment dollars |
| 586 | South Doyle | Protect farming and agricultural communities from low- density housing developments |
| 588 | West | N. Broadway is bad for cars (Traffic), Bikes (Deadly), & Pedestrians (deadly). Parking garages & sidewalks? |
| 589 | Gibbs | Preserve the historic and cultural landscape of Loveday Springs, Dry Hollow, Factory on the Farm, and Shooks Gap. |

| 590 | Carter | Farmland and agriculture need to be preserved and protected; |
|-----|---------------|---|
| 330 | Curtor | Bring awareness to programs that benefit farmland owners |
| | | and develop a development rights program. |
| 591 | South Doyle | Protect open space such as parks, greenways, etc. |
| 592 | South Doyle | Love downtown area like Market Square, continue to make it |
| | | safe |
| 594 | Hardin Valley | Mellow Hill Park; Need more parking |
| 595 | Gibbs | Scholarship/support for black-owned and minority business creation/expansion |
| 596 | Carter | Restore our local parks - some of them need attention like dog parks, bike trails and more. |
| 597 | Northshore | Re-use of emptied retail space between Kingston Pike and I- 40 |
| 598 | Gibbs | To support/create more 'housing first' tiny houses or housing centers for addressing homelessness, maybe with on-site employment. |
| 599 | Hardin Valley | Need additional parking at Melton Mill Park. |
| 601 | Carter | Special town zones are not being protected as they were intended. Two uses on review were approved for recovery houses in the last year. 3537 Asheville Hwy was approved against the grandfather clause that allowed Drayer Physical Therapy in because it was operating at the time. |
| 602 | Carter | Force developers to pay for upgrades needed for their development - condense development less sprawled out. |
| 603 | Northshore | Stop building industrial parks. Knox missed that - concentrate on smaller manufactures who can find and develop their own sites. |
| 604 | Gibbs | Limit the number of homes that housing developers can own to increase the number of primary residences and homeownership. |
| 605 | Hardin Valley | Keep the barn in the curve at Hardin Valley and Hickory Creek for historical purposes. |
| 607 | Gibbs | Clean and maintain bathrooms in County parks. |
| 608 | South Doyle | Need extension of greenways and sidewalks on Tipton Station/Martin Mill so you don't have to go through Bonny Kate Elemi's property |
| 609 | Northshore | Fewer apartments; Build more single-family homes; Fewer big- box stores and more local businesses |
| 610 | Gibbs | Trail system connections; Parks |
| 612 | Hardin | Hickory Creek Park boat launch needs dredging. |
| 613 | Carter | Public Park in East Knox County; Road improvement and traffic might help in 4-way to promote business opportunities; Preservation of rural character but still invite responsible development |

| 614 | Northshore | Moratorium on ALL new development until the infrastructure is built for it, to match a plan. |
|-----|---------------|--|
| 615 | Northshore | We need a new school further West to take the pressure off of Farragut schools. |
| 616 | Gibbs | Link development to existing development and require open space |
| 619 | Carter | Greenways: Less loss of farms preservation of history improved road; more restaurants; Bookstore |
| 620 | Northshore | Make developers pay 100% of the costs of roads, sewers, water, etc. to support their projects. |
| 621 | Northshore | Kingston Pike is too congested, and I do not want Northshore to become another Kingston Pike. |
| 622 | Gibbs | Provide connectivity within developments |
| 626 | Hardin Valley | Investments in sidewalks, greenways, and increased roadway safety. Protect streams in South Knox. |
| 632 | South Doyle | County Park with focus on agriculture/nature - arboretum, grassland restoration, bird watching, walking trails - yes! Nature Park would be great in Hardin County. |
| 633 | South Doyle | Community gardens serving local neighborhoods |
| 638 | Hardin Valley | If a street/area has only homesites that are acres, others coming to that street should also have at least an acre. Not 3.5 like what is approved off West Gallaher Ferry. |
| 639 | South Doyle | Sidewalks between schools on Tipton station Rd along the side; Widen Tipton Station |
| 641 | Gibbs | Gibbs does not want to become Hardin Valley - please require smart growth and planning. |
| 644 | Hardin Valley | Protect older areas - continue adding Historic zoning areas. |
| 645 | South Doyle | South needs wider roads with guard raids; sidewalks to connect BK elementary; South Doyle High School subdivisions; keep green space; clean Stock Creek |
| 647 | Gibbs | "Don't Hardin Valley my Corryton!" |
| 650 | Hardin Valley | Amend zoning ordinances, to make developers responsible for many of the infrastructure improvements that their new developments necessitate. Many municipalities require this. Now, the developers pocket the profit, and the public assumes the cost. |
| 651 | South Doyle | Improve Hillwood Ave |
| 656 | Hardin Valley | Have a sector of housing density and not new community, by new community. |
| 657 | South Doyle | Neighborhood pocket parks as there are too few county residents outside of walking distance to a park - good for community quality of life |

| 662 | Hardin Valley | Develop a reasonable growth plan and stick to it. Allow only minimal changes. Now, sector plans change, and re-zonings are too frequent. Stop approving developments by developments without an overarching plan. |
|-----|---------------|--|
| 663 | South Doyle | Rural areas need to be more protected; super subdivisions need to be stopped; more parks and public areas created |
| 668 | Hardin Valley | Preserve and expand the urban tree canopy; Revise the sign ordinances to reduce ugly sign clutter; Reduce the maximum allowable height and size of signs. |
| 669 | South Doyle | Plan with the big picture in mind - piecemeal development has yielded bad traffic and slow emergency response time. Preserve rural and agricultural land - put new housing in growth areas not agricultural zones and redevelop unused retail and greyfields. |
| 671 | Gibbs | Provide more parks and public nature areas; Have subdivisions mix in with commercial in nodes separated by open space/farmland - we do not want one big strip of development. |
| 674 | Hardin Valley | Preserve the farmland at the corner of Garrison and Byington; It is a beautiful open space, especially at sunset and currently is used for raising cattle and hay. One day it could be used for an agricultural education component at the high school given its proximity. |
| 677 | Gibbs | Restrict housing developments to 5 an acre. This will help control population and will help keep our area rural. Families move to rural areas to live in a rural area. |
| 680 | Hardin Valley | Sidewalks in the vicinity of Karns Senior Center; Karns Senior Center has been an excellent addition to the community, but there is no alternative transportation to get there other than private vehicles as far as I am aware. Senior vans for medical appointments have to be reserved ahead and are slow, and Uber and Lyft are hard to find. Sidewalks would help! |
| 683 | Gibbs | When planning puts demands on developers to approve projects they must have the authority to enforce the guidelines. Make developers have financing in order before anything is approved so they do not hurt homeowners with undeveloped subdivisions. |
| 686 | Hardin Valley | There should be sidewalks on Karns Valley Rd and a crosswalk so kids could walk or bike to high school. Really should have had sidewalks when originally constructed. |
| 692 | Hardin Valley | We need bus service to the County (in Karns) even if it just runs occasionally. We could then plan trips around the bus schedule when no car is available or when I get too old to drive. |
| 698 | Hardin Valley | Stop building houses in floodplains. We need open land to absorb stormwater and help prevent Beaver Creek from |

| | | flooding roads and blocking Harrell Rd and the road that is the back way to the High Schools. |
|-----|---------------|---|
| 703 | Hardin Valley | Hardin Valley needs tennis courts and running/XC course; Parks for leisure & sport. |
| 704 | West | We are so lucky to have Lakeshore Park! It is getting better & better |
| 709 | Hardin Valley | Stream restoration at Everett Road and Kingston Pike in Farragut. |
| 710 | West | Emory Rd. is to dangerous. Needs widening |
| 715 | Hardin Valley | Stream restoration including riparian vegetation across from Vulcan sports development (N. Watt Road between I-40 and Buttermilk.) |
| 716 | West | Hardin Valley Rd., jam packed. Too much traffic. Can it be made safer? |
| 764 | West | Consideration of long-term fiscal impact of development. Allowing mixed use development in single family. |
| 770 | West | Clean up under Interstate, overpasses & lower Emery place -Ft. Sanders area, clean waterways |
| 776 | West | Address Homeless via housing needs & House first policy |
| 781 | West | We need comprehensive planning in Knox County that considers the cumulative impact of its decisions |
| 782 | West | Preservation of Knoxville i.e., Candoro Marble & "Marble City" |
| 785 | Gibbs | Create comprehensive growth management for developing communities around an urban core / prevent sprawl and unmanaged housing growth |
| 787 | West | Transportation options to South Knoxville |
| 788 | West | Find a way to remove AAA Cooper Truck depot from Sutherland Ave. At the very least, make them hang a noise barrier on the fence. |
| 791 | Gibbs | Protect the scenic views we have of the smokies, house mountain, rivers, etc.; Don't make the Gibbs/Corryton community another Hardin Valley; Any housing development should be an asset to its community and not just a place to cram in as many houses as possible. |
| 793 | West | River Development |
| 794 | West | The Row houses along the south side of Southerland Ave. between N. Bellemeade and Tobler is vulnerable to redevelopment because of traffic + noise. There appears to be a landscape barrier along Southerland and an Alley behind the houses. |
| 797 | Gibbs | Protect the farms we still have left - no more subdivision, preserve what we have left |

| 799 | West | Restoration - Development -protection of old Knoxville College Campus, especially on the sidewalks, lights and residential effects to Mechanicsville, TN |
|-----|---------------|---|
| 800 | West | More + Better public Transportation. Traffic calming sidewalks, Bollards to discourage driving and encourage riding with others |
| 805 | West | East Knoxville needs shopping, Hotels, Better restaurants besides downtown. Better paved street. The City / County should never have let East Town Mall close. |
| 809 | Gibbs | Protect farmland in 8th district; Develop a development rights program and better educate public on programs to preserve farmland. |
| 815 | Gibbs | More emphasis needs to be placed on protecting the Beaver Creek Watershed |
| 816 | Hardin Valley | East Knoxville lower-income areas could use help - perhaps new high density, low-cost but well-built housing. |
| 821 | Gibbs | Improve our parks - do not four-lane Tazewell Pike on Emory Road. |
| 822 | Hardin Valley | Spread development among all of Knox County communities, not only Hardin Valley or another area. Let it all develop. |
| 828 | Hardin Valley | Knoxville grows West first, then North, the East, then south; Preserve nature and all antiquity as much as possible. |
| 830 | Hardin Valley | Beaver Creek. |
| 836 | Hardin Valley | Someone needs to look at how many houses can be off on road, e.g., Hardin Valley/Hickory Creek. |
| 889 | Hardin Valley | Stop pouring more traffic onto Emory Road. It is becoming too dangerous. The new development near Blacks Ferry Rd, one of the deadliest intersections, was a mistake in my opinion. Too hard to safely get on Emory. |
| 895 | Hardin Valley | I know the Karns underpass is controversial, but I think it contributes to the small-town feel and just needs to be better maintained. I know a similar campus was called a "free speech tunnel" and there was some pride in it! In Karns, it is a tradition and just needs occasional attention. |
| 901 | Hardin Valley | More sidewalks in the heart of Karns. Maybe do a corridor study of a strip of Oak Ridge Highway from ballpark to Schaad Road and put some controls in place to keep it from getting junked up like Clinton Highway. |
| 907 | Hardin Valley | Preserve property along Emory Rd so there is some significant habitat for birds, small mammals, deer, etc. There is some property west of Byington Beaver Ridge that feels like you are stepping into the GSMNP. It has a spring on it, at the lowest elevation. It would be a shame to let this get developed whether it becomes available. It could be an amazing park/wild area. |

| 914 | West | Construction of Pedestrian Bridge plan between UT Campus & Urban Wilderness |
|--------|-------------|---|
| 920 | West | Mixed zoning across the city |
| 926 | West | Extension of sidewalks & Streetlights, Pedestrian crossings citywide |
| 1000 | Carter | Protect Ruggles's Ferry and other East Knox County rural communities |
| 1001 | Carter | Family farms; 7 Isles Park; French Broad and Holston Rivers |
| 1002 | Carter | Would like to see some more growth but would also like to protect East Knox from rapid overgrowth. I would like to see access protected and to keep large development like the one on Ruggles Ferry Park to a minimum - Carter Road is also way too small! |
| 1003 | Carter | Improve vacant properties; zoning notification and procedures; existing properties within their existing zoning |
| 1004 | Carter | Protect rural communities; agricultural zoning; undeveloped acreage |
| 1005 | Carter | The Special Town Zones are important to protect so they are safe from rezoning |
| 1006 | Carter | More sit-down restaurants in East Knox County; greenways |
| 1007 | Carter | Asheville Highway shifts fairly quickly from urban/suburban within city limits to completely sparse in the county. As development pushes East. Density and mixed use should be prioritized over sprawl - concentrate development along AW would preserve openness of the surrounding area |
| 1008 | Carter | Add speed bumps on roads where traffic goes too fast |
| 1009 | Carter | Protect rural and unspoiled natural land; keep development in areas already developed |
| 1010 | Carter | Keep walking/biking in mind within development; plan long- term; keep an updated master plan of approved developments, ones on hold, in progress, completed, and more |
| 1011 | Carter | Protect conservation easements; French Broad and Holston Rivers; farmland; keep from overdeveloping |
| 1012 | Carter | Sidewalks required in subdivisions to protect residents and encourage community; add sidewalks in Strawberry Plains Bike on both sides of the interstate and at Four Way Inn. |
| 1013 | Carter | Protect highway end to end; natural beauty and historic treasures |
| 1014 | Carter | Stop subdivisions in Knox County! |
| 1021 | South Doyle | More affordable housing |
| 1022 | South Doyle | Protect wilderness |
| Online | Input | |

| 1023 | Virtual Meeting | Bring people to different parts of county with local character- |
|------|-----------------|---|
| | | Corryton, Powell etc. |
| 1024 | Virtual Meeting | preserving green spaces, updating our current playgrounds a |
| | | park to enhance a since of community and pride in these areas |
| 1025 | Virtual Meeting | Variety of housing and transportation options |
| 1026 | Virtual Meeting | An airport that can handle larger planes |
| 1027 | Virtual Meeting | Stronger focus on aesthetics of new builds |
| 1028 | Virtual Meeting | beautification of communities and entryways to parts of the |
| | | county |
| 1029 | Virtual Meeting | More walkable neighborhoods |
| 1030 | Virtual Meeting | sidewalks |
| 1031 | Virtual Meeting | Sidewalks in every new development |
| 1032 | Virtual Meeting | Sidewalks that connect roads with subdivisions to parks and |
| | | schools |
| 1033 | Virtual Meeting | More walkable |
| 1034 | Virtual Meeting | Sidewalks in the county |
| 1035 | Virtual Meeting | Connected neighborhoods |
| 1036 | Virtual Meeting | Connected pedestrian infrastructure |
| 1037 | Virtual Meeting | Consistency in code application |
| 1038 | Virtual Meeting | Growth should happen where infrastructure is |
| 1039 | Virtual Meeting | More density along main corridors |
| 1040 | Virtual Meeting | building infrastructure before buildings |
| 1041 | Virtual Meeting | Schools within or closer to neighborhoods |
| 1042 | Virtual Meeting | More types of residential home options |
| 1043 | Virtual Meeting | Stop making sardine subdivisions |
| 1044 | Virtual Meeting | Tiny house developments |
| 1045 | Virtual Meeting | Smaller houses for new home buyers |
| 1046 | Virtual Meeting | Housing developments that aren't just 2500sqft homes |
| 1047 | Virtual Meeting | Urban growth boundary/ green belt |
| 1048 | Virtual Meeting | No more subdivisions in rural areas |
| 1049 | Virtual Meeting | Stop creating crowded subdivision |
| 1050 | Virtual Meeting | Actually, following the growth plan instead of making |
| | | exceptions so we can all be on the same page and be playing |
| | | with the same rules |
| 1051 | Virtual Meeting | Town centers |
| 1052 | Virtual Meeting | Transit-oriented development |
| 1053 | Virtual Meeting | Less 1-story development |
| 1054 | Virtual Meeting | Mixed use centers |
| 1055 | Virtual Meeting | Brown field usage of preexisting properties |
| 1056 | Virtual Meeting | Thoughtful infrastructure |
| 1057 | Virtual Meeting | Get infrastructure deeper in county areas near the business |
| | | parks for housing to be developed for employees in those areas |

| 1058 | Virtual Meeting | More thoughtful design and layout of retail commercial and |
|--------------|------------------------------------|--|
| 1030 | Virtual Meeting | residential architecture, placement |
| 1059 | Virtual Meeting | Thoughtful high-density development |
| 1059 | Virtual Meeting | Affordable jobs |
| 1060 | Virtual Meeting | limit on housing density in more rural areas |
| 1061 | Virtual Meeting | More local control over TDOT plans |
| 1062 | Virtual Meeting | Allow neighborhoods that were set up intentionally with low |
| 1005 | Virtual Meeting | density to maintain their intensions as well as the alternatives |
| 1064 | Virtual Meeting | More housing |
| 1065 | Virtual Meeting | Housing |
| 1065 | Virtual Meeting | More greenways |
| 1067 | Virtual Meeting | Extend and connect the greenways |
| 1067 | Virtual Meeting | |
| - | 9 | What places? Your question is not specific. |
| 1069 1070 | Virtual Meeting Virtual Meeting | End single family home exclusionary zoning |
| | 9 | More parks |
| 1071 | Virtual Meeting | More neighborhood parks |
| 1072 | Virtual Meeting | planned and consistent development |
| 1073 | Virtual Meeting | Make development more predictable |
| 1074 | Virtual Meeting | Protect farms and rural land from development |
| 1075 | Virtual Meeting | Ridge tops need to be protected. Greenways and Urban |
| | | Wilderness needs to be increased. Better design is needed for |
| | | new development. Keep industrial away from waterways. |
| | | Focus cultural, retail, and restaurant opportunities on |
| 1076 | Virtual Maating | waterways. |
| 1078 | Virtual Meeting | Preserve green space |
| - | Virtual Meeting | Preservation of rural and open spaces. |
| 1078 | Virtual Meeting | Keep open spaces |
| 1079 | Virtual Meeting | Stop taking down all the trees |
| 1080 | Virtual Meeting | Focus on quality of life for current residents and property owners |
| 1081 | Virtual Meeting | More places like downtown and market square |
| 1082 | Virtual Meeting | reroute interstate traffic around instead of through Knox |
| | | County |
| 1083 | Virtual Meeting | Better intersections |
| 1084 | Virtual Meeting | Improved east/west corridors |
| 1085 | Virtual Meeting | Stop overcrowding schools |
| 1086 | Virtual Meeting | Schools |
| 1087 | Virtual Meeting | Stick to the sector plan, no exceptions, or deviations |
| 1088 | Virtual Meeting | keep Knox County green |
| 1089 | Virtual Meeting | Green development |
| 1090 | Virtual Meeting | More public transportation |
| 1091 | Virtual Meeting | Transportation |

| 1092 | Virtual Meeting | Varied architecture |
|------|-----------------|---|
| 1093 | Virtual Meeting | historic overlays |
| 1094 | Online Input | Hardin valley maintain our agricultural footprint, requiring builders to bring a more thoughtful approach to residential building's create consistent with the community's character and aesthetic. |
| 1095 | Online Input | Refreshing parks. My understanding is that there is a plan in place to update parks on a fair rotating basis that is not being followed. Communities are being neglected and being allowed to fall dangerous play conditions while others are being refreshed that are in much better shape. |
| 1096 | Online Input | The Northwest County sector plan has great ideas that allow for development and preservation of areas. Abusing the sector plan is deceptive to current residents and an insult to those that labored to collaborate and create it to make our area a better place to live. |
| 1097 | Online Input | Have group, local community meeting s where these kinds of discussions can be held |
| 1098 | Online Input | Continue to connect Parks to Neighborhoods to Commercial centers via a system of natural surface trails, bike lanes, sidewalks and greenways. |
| 1099 | Online Input | Let's actually plan growth and build infrastructure ahead of that growth instead of approving thousands of houses in areas with very minimal infrastructure to support the growth that's been approved. Growth is great, I'm all for it but let's try it responsibly for a change. |
| 1100 | Online Input | Hardin Valley needs a public park space with ball fields, playground, dog park, maybe even splash pad and skate park. There is one in Clarksville, and it is great for families! Would like to see less destruction of ridgetops and woodland. We have a subdivision called Everett Woods and there are no woods. Surely housing can be provided without destroying the entire ecosystem! We need more law enforcement for traffic in a Hardin Valley, the traffic is out of control. Constant hearing of wrecks where the one who caused it is leaving the scene. Rarely see anyone patrolling our area. How about having every household pay for fire and EMS instead of it being voluntary support. Widening the roads would be very helpful as would a 4 way stop at Campbell Station and Yarnell. Make subdivisions have shared roads for entrances or access from one to another to cut congestion on main thoroughfares. |

| 1101 | Online Input | Hardin Valley is in need of a park for children to play!! The closest parks are 15/20 minutes away. We need to give kids a place to socialize and be active in a safe environment! |
|------|--------------|---|
| 1102 | Online Input | to set a plan to require a required and adequate land for big trees and other native plants and small wildlife to thrive between and around subdivisions. Breaks in paving and roofs are necessary to prevent excess warming of the land in populated areas. |
| 1103 | Online Input | With the growth in Hardin Valley, there needs to be more focus on zoning land for use other than residential. Specifically there is a dire need for an additional educational system. The Hardin Valley system is already grossly overcrowded, and there are still many planned residential communities to be built within the district. There is a need for a K-12 system near the Watt Road area to address the growth. There also needs to be more commercial zoning within the area for business development to support the community. |
| 1104 | Online Input | Strict density and development control needs to be implemented/maintained in rural residential areas. Slope and ridge top protections need to be codified, like the city of Knoxville has done. The County SECTOR Plans should be retained, also. Sector PLANS provide the context for Zoning Decisions and serve as a BRIDGE between the policies of the General Plan and ZONING. The Zoning Process should in NO WAY, be streamlined as this would alienate the public. Numerous steps need to be involved so those that have a real vested interest: we drive the roads, we live in the area, we sit in the congested traffic, we endure flooding roads - can participate. Reducing time and steps involved in the Zoning process will NOT benefit the citizenry of this County. |
| 1105 | Online Input | Developers are now too easily allowed to build sprawling housing and commercial developments that put pressure on outdated infrastructure. Planning should be such that the infrastructure - schools and roads particularly - come first, then the development. Raise property taxes to fund the infrastructure. Knox County is becoming unsafe and crowded with the system now in place. Put Planning Commissioners on the board that represent interests other than developers. |
| 1106 | Online Input | More parks should be planned and developed especially to provide opportunities for the public to enjoy nature. A recent study done by Trees Knoxville could be used to focus on areas with good forest cover. The study compared several data sets including population, schools, and land uses, as well as other information that could help guide and set goals for the future |

| | | of the county and its citizens. Existing parks were also included and improvements could be based on improving forest cover in these parks. Schools need to have trees planted especially around playgrounds to provide shade. When visiting playgrounds is it apparent that existing trees are the center of activity where students and teachers can sit or stand in the shade. It has been shown by studies that schools with trees have better academic results when compared to schools without trees. Also when school grounds have tree cover they can be used by the local neighbors as a park during none school hours. More access to water resources like lakes, rivers, and streams for recreation would benefit Knox County and Knoxville. Improved ordinances to control development and protect natural resources would be beneficial for all to include the minimum requirement for landscaping new development and business should be implemented. |
|------|--------------|--|
| 1107 | Online Input | We need to create community hubs with mixed use development and a variety of housing to increase business and commercial activity within neighborhoods, decreasing long commutes and other multi-mile travel destinations. |
| 1108 | Online Input | Parks need to be accessible by walking or bike within 1-5 miles of the parks location so users can walk or bike there. Park activities should be for all ages to keep adults as well as youth active. |
| 1109 | Online Input | The entrance to Knoxville from the South (Alcoa Highway) could really use WOW factor. This is the way many arrive from Great Smoky Mountain National Park and a mural on the new overpasses might be stunning! In addition, we could use improved landscaping and access to retail gas/restaurants along with smaller hotel on this side of town. |
| 1110 | Online Input | It would be ideal to have some kind of shuttle access to the parks. The open spaces in south Knoxville could use serious landscaping and clean up. |
| 1111 | Online Input | I want affordable but charming housing. It's so necessary in order to keep it's value over time that we don't cookie cutter all the new homes and allow spaces between them. |
| 1112 | Online Input | Greenways and sidewalks make neighborhoods walkable and enhance both pleasure and health. It's hard to find a neighborhood in South Knoxville that has sidewalks. |
| 1113 | Online Input | Places that need to be protected, maintained, conserved, or preserved.: the Governor John Sevier corridor. There should be am immediate halt to further development to stop destruction of the scenic, rural environment. |

| 1114 | Online Input | Bearden Village is a great area to emulate in other places in the county with denser development. There is shopping, great neighborhoods, restaurants, greenways etc. We need to preserve areas designated as rural and STOP giving developers Carte Blanche to push sprawl and build on areas outside of the growth plan. Please encourage redevelopment. We have way too much blight for a small city. Chapman Highway is a disgrace with dilapidated buildings. |
|------|--------------|---|
| 1115 | Online Input | I would love to see you and arts District like the river arts District in Asheville |
| 1116 | Online Input | Renovate the city parks. 1. World's fair park could use an overhaul to encourage people to linger down by the water. 2. Morningside Park is a hidden gem that needs new sidewalks and exercise course, and urgently needs an upgraded playground. 3. The park under the James White bridge could be renovated to be a great area to gather along with fishing and boating. |
| 1117 | Online Input | Enjoy the expansion of Knox County Greenways and bike lanes. New affordable housing is a must! Homeless population needs to be addressed, but that is extremely multifaceted and complicated. Protect our parks/green spaces/south Knox. |
| 1118 | Online Input | Carefully consider building on every open field with vinyl houses. Think about reasonably priced, well-constructed, long- term neighborhoods. Consider the impact of traffic, and plan for future technology. So tired of seeing one person in every vehicle on the road. |
| 1119 | Online Input | Place AstroTurf in the grassy area where the Christmas tree is placed. The grass is mostly used to walk dogs and it muddy many days. There are many city areas that have utilized this and placed adirondak chairs, giant chess boards, children's games and overhangs for shade. They are very well utilized. https://pentagonrow.com/?attachment_id=2694 https://pentagonrow.com/wp- content/uploads/2017/08/Pentagon-Row-Marketing- Brochure.pdf |
| 1120 | Online Input | Provide restroom facilities, or at least a portable potty, at Marine Park (or nearby) for those who use the Knox/Blount greenway. AND extend this short greenway as far as possible, as soon as possible. |

| 1121 | Online Input | Create a greenway in Northeast Knox County and a public park area (could grow the park in Corryton to be larger) or create a larger park in the northeast area with walking trails in it and playground, basketball courts, play area for toddler and young children, a pavilion, restrooms. |
|------|--------------|--|
| 1122 | Online Input | Please protect the Special Town Zones. They are very important to the redevelopment of communities. Stop the ongoing efforts to rezone them to accommodate uses that would cast a dark shadow on the growth potential of these special places. The Carter Community has had two approved uses on review for recovery houses in the last year from the MPC. Despite the community's pleas not to allow them. They are called SPECIAL for a reason. They need to be protected and the MPC needs to listen to the community's views about the Town Zone |
| 1123 | Online Input | Put land use policies and ordinances in place that are reasonable, thoughtful and enforceable. We can grow in a planned way that will make the best use of our existing infrastructure and prevent sprawl. We need to protect the things that give Knoxville a sense of place, the unique structures and attributes that make Knoxville look and feel like no other city. If everything is built out with chain stores and restaurants, we look no different than anywhere else in America. We are unique and we need to embrace that as much as possible. We need to develop more mixed-use areas in places that make sense to do so. Places where people can walk or bike without taking their life in their hands. We need to revise our zoning codes to allow more flexibility in developing unique spaces, but also need to do a better job of enforcing zoning regulations and strengthen the ordinances and tie them to the overall general and growth plans to prevent inappropriate development in areas that don't fit the plan. There needs to be a level playing field regarding zoning and development and everyone should be treated the same. It should not be allowed for someone to easily request a zoning change that differs from the sector plan, the general plan or the growth plan without significant agreement by the communities affected. We need to revisit all these plans and tie their provisions to ordinances. The growth plan hasn't been updated in many years because the administration is afraid it will be too controversial. However, without a plan for growth, we are doomed to repeat the mistakes of the past and develop in an expensive, uncoordinated way that will cost us in many ways in the future. We can't let developers do whatever is best for their bottom lines. We have to have regulations that will |

| | | ansura unplanned developments deplt enring up that east |
|------|--------------|--|
| | | ensure unplanned developments don't spring up that cost taxpayers more and more money to provide infrastructure |
| | | after the fact. |
| 1124 | Online Input | Turn the failed Midway Industrial Park into an AG event park and have horse shows and races there. Pursue grant money from the USDA because much of the land is prime soil for farming and let them pay us to keep most of the land undeveloped. We could recoup most of the taxpayer money that was sunk into Midway by taking advantage of the USDA money and Knox County would still own the property. There are too many sinkholes and steep areas for industrial development anyway. There are many horse farms around the area surrounding Midway to accommodate horses and there are a lot of hotels and restaurants already at the nearby Straw Plains exit to accommodate visitors. Horse people travel, the location is right at the foothills of the Smokies, and this would be a great tourism opportunity for Knox County to take advantage of. |
| 1125 | Online Input | Identify locations for concentrated "villages" instead of allowing strip developments that are car centric. This would create specific locations that would make transit feasible, concentrate more workforce housing, provide more pleasant village-like environments, and allow for pedestrian access. The opposite of this would be how Hardin Valley has developed - in a way that is impossible to access any way but driving; in a way that has already required the expensive re-design of the interchange at Pellissippi Parkway; in a way that only exacerbates congestion and increases travel time; and removes all natural areas and wildlife corridors. |
| 1126 | Online Input | Chilhowee Park the idea is to turn all of the pond and asphalt into a nice lawn with trees sidewalks. Iike the world's fair park performance lawn. essentially more of a park with grass and trees rather than asphalt and water. I believe you could draw more want to folks that want to walk and hang out at a park on a daily basis, as well as concerts, events. I live a few blocks away and see the potential daily. I realize there are a lot of community events here, but I still feel like the space is underutilized in terms of drawing day to day visitors and events that draw folks' attention to all beauty of east Knox that wouldn't normally drive out this way. I think there is a missed opportunity with this property by having most of the land be a pond or a parking lot which can't really be used by the public. |
| 1127 | Online Input | stricter zoning to reduce ridgetop removal and development. Maintaining green zones, aka farmland, to preserve the natural beauty and prevent overcrowding. |

| 1128 | Online Input | I would love to see more land use for parks in my neighborhood, Inskip, making it accessible to walk to the park |
|------|--------------|--|
| 1129 | Online Input | Knoxville College needs help. I understand the City tried hard to redevelop it with the safety center. I don't know what the Board of Trustees wants, but the buildings are blighted. |
| 1130 | Online Input | Create a new library for the Lonsdale and Mechanicsville community. Murphy branch is not cutting it. This community needs more resources, and this library is hampered in growth by its location, hours, collection and staff. |
| 1131 | Online Input | We need to clean up Neyland. that waterfront could be a major attraction for our city, as it is for many others. |
| 1132 | Online Input | Need more parks in neighborhoods. Connecting greenways so foot and bike traffic is easier. Sound barriers between houses and busts roads. |
| 1133 | Online Input | Please preserve the ridge tops. I continually see the trees being bulldozed on ridge tops and it's a bad idea for the watershed, our temperatures, and the aesthetics. We are blessed with an abundance of beautiful forest here in Knox County, we need to preserve it, while still allowing development. The most recent example that bothers me is on black oak ridge between Ball Camp Pike and Middlebrook Pike off of Andes Road, the entire ridge top was bulldozed. Could the developer not have preserved at least a strip of trees at the top??? |
| 1134 | Online Input | Emphasize the local history and natural resources of local areas. Love seeing the beaver dams and seeing real or depictions of the early development and up to now history of the area. |
| 1135 | Online Input | Connected safe greenways for bikes, walkers, runners all around the city. |
| 1136 | Online Input | Knoxville needs more mixed-income, diverse neighborhoods from the center city to the outlying areas. |
| 1137 | Online Input | Protect the south Knox County area from being taken over by developers and keep it rural. |
| 1138 | Online Input | East Knoxville along Magnolia and MLK are historically beautiful areas that have suffered from urban blight. These areas need to be developed to showcase the pride that we have in the historical cultural beauty of the area. I would like to see I grants offered to businesses along those two main corridors to make improvements to their facilities. We also need to continue to create affordable housing in this area. |

| 1139 | Online Input | Taking family farms and turning them into 100s of houses stacked onto each other is a terrible idea and there needs to be some preservation of farms. Carter is getting 500 Habitat for Humanity House's right now. Plus, they are building a new subdivision with over 100 houses at Strawberry Plains Pk. We already have a traffic nightmare on Asheville Hwy. This is only going to make it worse! Our schools cannot handle this kind of traffic or amount if kids. Go sit in the middle and high school at 3:30 every day and look at how jammed up the traffic is. The same can be said for the elementary school. The Habitat homes are all within the parent responsibility zone which means all those kids will have to be picked up. I'm not sure why these permits were approved without considering our roads and schools. These issues need to be fixed before bringing in 1000s of new residents. |
|------|--------------|--|
| 1140 | Online Input | Protect Hardin Valley from overdevelopment with no respect to dog parks, community park and playgrounds, basketball courts, skate park, horseback riding arena. |
| 1141 | Online Input | I travel Chapman Highway on a daily basis. I would like to see the area (probably from downtown out to two miles) beautified if possible. I know some things may not be able to be done due to private property ownership. Some areas of town look great with beautification projects - please keep Chapman Highway in mind for such projects. |
| 1142 | Online Input | Continue connecting all the greenways to support a culture of walking, running and biking as recreation and transportation. Intentional plan for more park spaces like the Town of Farragut did in their master plan. |
| 1143 | Online Input | I believe that the rural aspect of Corryton and Gibbs definitely needs to be preserved. It's good of course to improve the infrastructure as needed, and even to have technological improvements, but I think that drawing more people to live and work in the area would urbanize it. Furthermore, I believe that East Knoxville needs more employment and commercial development. I just feel that more effort and interest should be made in maintaining the well-being of that community and its residents. Maybe that manifests in the building of new playgrounds, or recreational centers, or other things deemed necessary to correct the problems that the community is facing. And the residents of course should definitely be asked what changes they need or want to see. |

| 1144 | Online Input | Open another elementary school on the far west side of Farragut. There's lots of space across from our subdivision, walnut grove. |
|------|--------------|---|
| 1145 | Online Input | Keep apartments in the downtown area, keep Farragut a quiet bedroom Community. |
| 1146 | Online Input | A rec. center. The community center is a great start but could be so much more. A rec center could offer an affordable gym space and classes for all ages. Think workout machines, a gymnastics gym, a rock-climbing area, a fun indoor pool, maybe even affordable camps for kids in the summer. |
| 1147 | Online Input | Grow the East Knox area, stop developing in west Knox-it's way too crowded |
| 1148 | Online Input | All public playgrounds and parks, big and small need toilet facilities, or Porta potties. I avoid many spaces because there are no bathrooms for my kids. |
| 1149 | Online Input | Do not place a section 8 apartment complex in West Knoxville before letting the tax paying residents of the area voice their opinions. By doing so, crime has increased. There is now a substantial gang presence in the area. I work in the schools and A L Lotts and West Valley do not have the staff or resources to deal with all of the behaviors/constant fights that have come with some of these children. Before planning and building section 8 housing, it needs to be determined if the zoned schools can support the many challenges that come with this population. |
| 1150 | Online Input | Greenways need to be convenient to connect to and use for thoroughfare for homeowners and taxpayers instead of the homeless |
| 1151 | Online Input | Revitalize our waterfront - it is so underutilized. Chattanooga is a great mode. A pedestrian bridge, more waterfront businesses, redo the park's etc. |
| 1152 | Online Input | Intentionally Connect public schools to public lands - this could be through greenways for example |
| 1153 | Online Input | Economic empowerment by offering blighted and vacant commercial owned by the city or not used by private owners to small businesses and organizations that empower the community to help cut the cost of Overhead. Yet allow grants for development of certain properties. Also prohibited property owners from hording spaces in the underserved communities and making it impossible for Black and Minority Business to sustain in and maintain. |

| 1154 | Online Input | Knoxville College is a safety concern and an eye sore. What can be done to restore or secure the historic location. It is sad our students have to live next to these abandoned buildings being used for criminal activity, drug users, and homeless. Kids actually go into these empty buildings and the risk is high for them to get hurt. We kept keep ignoring the issues in Mechanicsville. There are frequent shootings and drug deals on Pickett. |
|------|--------------|--|
| 1155 | Online Input | We need a county ambassador for the Tennessee Smart Yards program! Help residents help reduce stormwater pollution and runoff. Help homeowners take pride in the beauty and health of their yards and how that affects our waterways and quality of life. |
| 1156 | Online Input | Develop centers for supporting the TN Smart Yards program. Just as we have centers for recycling trash, we need centers for picking up mulches and compost and learning how to develop smart yards and purchasing native plants/trees. Both service and educational centers; several of them placed throughout Knox County to be convenient to each area and focus on unique needs of each area. Include city areas. Also, just as we have trash and recycling pickups from homes, we should have food scrap pickups (for composting). |
| 1157 | Online Input | We need more parks and outdoor play areas. There is a "playground" on Baxter Avenue at the bottom of Reed Street that clearly hasn't been a park in 30 years. It is an empty lot. If you Put in a park with a fence and a camera without a doubt, I know it will be used. And I would rather see these kids out playing there then in the middle of the road constantly. Again, nothing immaculate, just more safe play spaces for kids. |
| 1158 | Online Input | I would, as an artist and a history buff knowing what it means to this community, LOVE to see Knoxville College worked on. Or at the very least more protected. Fix or board up the broken windows. I just want to see that huge piece of local history truly taken care of. |
| 1159 | Online Input | The city needs to be strongly focused on improved and connected walkability. Stand-alone subdivisions that connect to nothing should be a thing of the past. Being able to safely walk, bike, e-bike, or utilize public transportation throughout the entirety of Knox County should be a top priority. |
| 1160 | Online Input | We need to provide natural wild lands / forests in locations prone to flooding. With climate change, we should expect more intense rainfalls which can lead to significant flooding. Let's take the time to ensure adequate reservoirs and natural waterways to the river and not pave and development all of our land. |

| 1161 | Online Input | We need to integrate low-income housing into wealthier suburbs and apartments to promote diversity and break the poverty cycle. No more should it be acceptable to tout the "not in my backyard" philosophy. We need to enable people to successfully break out of poverty and being integrated with strong public resources will help kids in tough situations find a path to a brighter future. |
|------|--------------|---|
| 1162 | Online Input | To give reparations to all the community that was displaced through the removal of people from the Walter P. Homes, on Martin Luther King Drive and to create place and space for the young men in the East Knoxville community by creating at least 4 new basketball courts, 4 new health food stores, and 2 new healthy places to eat on Martin Luther King Avenue. How about everyone who has a permit to build any kind of new construction has to put into a fund that will go into these projects putting millions of dollars into creating healthy, engaged community. Place the police department in BEARDEN instead of on the east side-CLOSE THAT DEPARTMENT DOWN. It is the most racist part of Knoxville, period! Put 3 million dollars into KNOXVILLE COLLEGE instead of the white, racist, ballpark and spend money on POOR PEOPLE!!! Why does the city give building permits for luxury housing and apartments and lower Broadway looks like India/ BUILD AFFORDABLE and Single Room Occupancy Housing that is less than \$400 a month! Engage the community and build something for the people, not a 'state of the art' Performing Arts Center but a regular, functioning community center at Knoxville College-revitalize itthis is the best action the city can takethat which gives true programming for all of the folks who live in Londsdale, Mechanicsville and Western Heights. |
| 1163 | Online Input | Neighborhoods providing housing options for all incomes - more ADU's and affordable housing. |
| 1164 | Online Input | I would love to see for cooperative housing models, especially for refugee families, AmeriCorps Vistas, multigenerational families, and single mothers, all of whom struggle with the financial burdens of access to affordable housing and to the other social determinants of health. |

| 1165 | Online Input | Transportation. As Knoxville and Knox County continue to grow, freeways to become overcrowded. They cannot be expanded fast enough to meet the needs. We should think about a light rail line running from Magnolia Ave to Farragut and from Powell to South Knoxville via the James White bridge. Otherwise, Knoxville will become like Houston, TX, where "rush hour" is simply standing still in your car for hours. |
|------|--------------|---|
| 1166 | Online Input | Knox County is growing and with that growth there comes a need for more commercial space, better roads, better transit and better response times from Knox PD and Sherriff. To better accommodate the need for retail space Knoxville must force mixed use development anywhere they feel the need to allow any apartment over 3 stories (commonly called 5 over 1). Many of the industrial properties in Knoxville and the county of Knox at large are in prime locations that would be better suited for 5/1 development or for commercial use. |
| 1167 | Online Input | Bring tiny home living for the homeless instead of tent city. There is a tiny home community out west that offers this temporary housing for the homeless. No electricity is offered. Also, the new housing replacing Austin Homes doesn't appear to had playgrounds or anywhere for the children to play. I saw some children playing on the sidewalk. |
| 1168 | Online Input | I would love to see a system of parkland created along the south side of the river similar to the Swamp Rabbit Trail in Greenville, SC. There is industrial lane southeast of the Gay Street Bridge that would make for a great park. Additionally, a greenway going from the Bluffs connecting all the way to IJAMS would be great for encouraging walking. |
| 1169 | Online Input | Knoxville is great for the amount of public parks/spaces it has. However, for people who can't drive they are inaccessible. We live in North Knoxville. I have seen people walking/riding bikes along Cunningham Rd., Beaver Creek Rd., & Central Ave Pk. All are 2 lane roads with narrow shoulders. There are no sidewalks on these busy roads & it is dangerous for pedestrians & cars trying to get around them. Perhaps a blacktopped hiker/biker trail that parallels the road might be a solution. |
| 1170 | Online Input | I would love more parks, but I would also love parks with features such as art that kids can play on, community space like BBQ pits/ picnic tables, and areas with tulips (I see people stop along the highway all the time to take pictures with the tulips - also the forks of the river area get a lot of visitors when the sunflowers are in bloom). |
| 1171 | Online Input | More schools. Ideally all year-round schools like in Maryville. |

| 1172 | Online Input | Limit destruction of forested areas. Provide buffers along roads |
|------|--------------|--|
| | | and around subdivisions. |
| 1173 | Online Input | Restaurant / Beer Garden with a view. Especially here in Hardin Valley we have ridges and apartments complexes with the nicest view on the mountains. With all the potential mountain views in Knox County I can't comprehend that there is not ONE single restaurant with nice outside seating - perhaps an attached beer garden - overlooking the mountains. There are many lots available that are used by commercial properties (Local Motors) day cares and storage units with amazing views - but no restaurants? Please give us something to enjoy dinner, drinks, and the incredible mountain views!!! |
| 1174 | Online Input | Trash is all over John Sevier at times (close to the dump) and no one picks it up. |
| 1177 | Online Input | Restrict developers to building neighborhoods on roads with infrastructure to support them. Hardin Valley is a mess. |
| 1178 | Online Input | More of Hardin Valley needs to be preserved and land dedicated to community resources such a playgrounds and splash pads, community center with meeting rooms, community indoor & pool, basketball courts, volleyball courts with pavilions to rent as well as restrooms. There is nothing like this in the HV area and with it being the largest growing area in the county we need dedicated areas for families to take their children to play. We also need sidewalks to be required in new developments as well as adding greenways to Hardin Valley for biking/walking etc. None of this exists, I would love to see greenways developed like they have in Farragut. Also, no new housing developments should be approved until the existing infrastructure of Hardin Valley is road is improved and expanded/widened. It is literally land locked during school drop off/pick up as well as rush hour. There needs to be individuals at the schools directing traffic flow to improve the process. It's a literal nightmare. The three schools are also overcrowded, and additional schools need to be built between Farragut and HV to help accommodate the increase in growth. |

| 1179 | Online Input | New housing needs to stop growing so rapidly in Karns and Hardin Valley. All the land is being destroyed. Flooding continues to get worse. Car accidents continually increase along with traffic and unsafe roads. The beautiful part of Knoxville is being destroyed along with wildlife. If housing is approved the lots need to be much larger (1+ acre lots). There needs to be a traffic light at Harrell, Carpenter, and W. Emory. This is something that has supposed to have happened for the last 8 years and it still has not been done. It is an incredibly dangerous intersection and only get worse as Smithbilt continues to be a cancer in our community. |
|------|--------------|--|
| 1180 | Online Input | Knox county needs to have more public swimming pools. More pools continue to close. Our children need places to enjoy outside and to get exercise. All the state pools have closed and most of the public pools have too. Most of the pools that are open are not ran by Knox County and it is a struggle for them to remain open. |
| 1181 | Online Input | Increased frequency in public transport. I strongly believe that if we can increase the frequency of our bus network (maybe a Bus Rapid Transit type system) then more people will willingly choose to use our KAT system. This would help reduce traffic in future decades. |
| 1182 | Online Input | We need some assurance that there are plans that will recognize that both development and the quality of life represented by preservation of the environment and of open space are important. Plans that change every time a developer asks that they be changed can hardly be called plans. |
| 1183 | Online Input | Employment Center zoning should be removed from the Zoning Ordinance and property that has been zoned EC should be rezoned for something that is compatible with surrounding property. EC zoning allows for incompatible uses to be side-by-side (industrial next to residential and next to schools, for example). This sets us up for unsafe and unhealthy conditions for neighborhoods and schools in the future and depressed property values for housing in the vicinity of these zones. |
| 1184 | Online Input | The County should plan to protect certain property that has special features before the developers get to the landowners. There are some stunning areas around still, but if left to heirs and developers, they will disappear forever. More conservation easements or other devices for protecting these areas should be encouraged. |
| 1185 | Online Input | We need more public input on development |

| 1186 | Online Input | Keep zoning density low in areas where single family residences are the predominate housing. Infrastructure typically cannot handle high density housing and even if there is a plan to improve infrastructure, it takes forever and costs an arm and a leg |
|------|--------------|--|
| 1187 | Online Input | Event or Performance Space in West Knox/Farragut. Probably non-profit set up to support efforts of local groups, artistic pursuits and help diversify tourism initiatives across the County. |
| 1188 | Online Input | Please keep some of the farmland and stop so much development. I love seeing all the old barns. I love that we have a bunch of shops and restaurants, but we also need to keep that rural land. I feel like that's what people love. We need to preserve and conserve our land. It would also be nice to have a park in Hardin Valley instead of another housing development. |
| 1189 | Online Input | Provide for plenty of green space. Don't over build like Nashville and other cities. |
| 1191 | Online Input | Demolition of coliseum, it is totally embarrassing for mid size city. How many mayors now have canceled plans? Unacceptable! Move it to Worlds Fair Park for true connectivity to downtown, redevelop entire parcel of coliseum, police dept. Tear down old Hyatt too. |
| 1192 | Online Input | Protect hillside protection. I saw Clayton Properties Group Inc. filed Development request on 3-28-22 (5-A-22-SU) on "Glen Ford Rd" for Variance. Topography - Buildings do not fit on graded pad. Buildings will encroach onto the 2:1 slope w/ current setbacks. 50+ HOUSES on Hillside protection. Start protecting the homeowner not the developer. Millertown Pike has become a congested nightmare of traffic and cars. |
| 1193 | Online Input | I love that we have/had a lot of green space but at the rate of growth and the counties willingness to let builders buy up land that will change soon. I think the best thing Knox County could do is require all unused building/living spaces be remodeled and filled prior to allowing in future building permits to be issued for ANY and ALL contractors. This should be one of the top priorities of KNOX COUNTY and its government |
| 1194 | Online Input | Much of Knox County is defined by Beaver Creek and Beaver Ridge. Beaver Creek is in the process of being cleaned and is going to be a great recreation attraction for both residents and visitors. Beaver Ridge needs to be protected! It is being slowly carved away by developers. |
| 1195 | Online Input | Less multi-family housing. Apartments lead to population density and infrastructure problems. |

| 1196 | Online Input | Please, please stop the sprawl! Those cheap box houses replacing beautiful farmland off Hardin Valley and Choto, forested ridges being stripped on Emory Church Rd they look terrible, they will age terribly. Can we please protect large swaths of land from development, so we don't lose all of our natural areas to this? |
|------|--------------|--|
| 1197 | Online Input | Make Clinton Highway through Powell a place that draws in a diverse range of businesses and restaurants and restrict the new development of more mobile home sales centers, used car dealerships and pawn shops. Also consider the availability of fresh and local prepared foods- it's not quite a food dessert but it's not got any healthy restaurants either, which increases congestion to other areas like Cedar Bluff, Farragut. etc. as residents around this area have to travel further out for any food besides fast food. Provide some sort of incentive or assistance for business startups who move into defunct shopping plazas and can help revitalize blighted plazas or properties. |
| 1198 | Online Input | Have land developers preserve a certain number of canopy trees during construction of new neighborhoods in west Knox. Older, established neighborhoods like Fountain City are a great example of what a difference trees make in neighborhoods. |
| 1199 | Online Input | outdoor fitness park |
| 1200 | Online Input | SLOW DOWN THE BUILDING OF SUBDIVISIONS AND MAKE THE BUILDERS PAY IMPACT FEES FOR INFRSTRUCTURE IMPROVEMENTS NEED TO SUPPORT ANY BUILDING, INCLUDED ROAD IMPROVEMENTS, FIRE AND POLICE |
| 1201 | Online Input | BEFORE ALL THE LAND IS USED FOR BUILDING HOMES SOME PROPERTY NEEDS TO BE ASIDE FOR PARKS, AND SCHOOLS, ESPECIALY IN THE KARNS, POWELL HARDIN VALLEY AREA |
| 1202 | Online Input | I would like to commend the town and community of Farragut for its community-forward city planning. I believe all of the greater Knoxville area could take note of things in Farragut like greenways, street lighting, well developed neighborhoods, sidewalks, upkeep of public areas, and city parks. I believe Knoxville can flourish and Farragut is providing a blueprint. |

| 1203 | Online Input | Strictly regulate/tax at a high rate any single-family homes/condos utilized as rental properties to aid in local families being able to purchase homes where they live. Rent is double a mortgage for many properties and doing this would increase market volume during a rough market and insulate additional community members from fluctuating costs of living due to rent rate increases. This is for non-apartment- style residences. Apartment style buildings should remain rentals to encourage good use of space and further investment by large companies. |
|------|--------------|---|
| 1204 | Online Input | The abandoned house on Lovell Road. Very pretty and historic house built around 1931 that would be a great place to conserve. Address is 1013 Lovell Rd. |
| 1205 | Online Input | Preserve farmland. |
| 1206 | Online Input | The maybe we stop building houses and MORE banks and MORE houses/apts. and MORE Walgreens, CVS etc. Save some trees so that we can breathe in this quickly changing climate. pollution from people cars and noise. All of this for more taxes!?! When does it stop? How much is enough? Pave paradise and put up a parking lots thank you |
| 1207 | Online Input | Rent cap. Rent is becoming too high for anyone to afford on minimum wage. |
| 1208 | Online Input | I get that we need places for bikers. But not in a way that hurts traffic by taking away lanes. We need more policing at the parks. Other than that- I think we're on the right track |
| 1209 | Online Input | There should be master plans for the city and suburban areas that include stricter signage standardization, natural areas in parking lots (i.e., it CANNOT be just pavement), mandatory sidewalks on both sides of ANY street (or walking paths), mandatory open spaces and protected land use for parks and recreation. |
| 1210 | Online Input | I wish that the county would implement stricter animal ordinances like those of the city so that I did not have to live next door to a chicken farm with 30 hens/5 roosters. |
| 1212 | Online Input | Stop/slow the rapid over development of Hardin Valley. It is becoming overly congested. The schools are past capacity, the electric flickers in the morning for over capacity on the grids and the traffic is becoming a nightmare |
| 1213 | Online Input | I would love to see the greenways connected completely, not just by roads. To have sidewalks between all major developments would be really nice as well. It would also provide more safety when walking and biking. |
| 1214 | Online Input | Increase tourist exposure to our local parks, trails & history. |

| 1215 | Online Input | -Make Knoxville more densely populated and try to slow down sprawl and the removing of green spaces. -Put more money towards other forms of transportation rather than vehicles. Preferable bike lanes. -continue to create laws that encourage mixed housing zones and areas. such that rich and poor houses can exist near each other. |
|------|--------------|--|
| 1216 | Online Input | How do we house the people who are being priced out of rental property? We need strategies for dealing with evictions due to renovations and to deal with the crazy increase in rental rates. We are seeing an increase in homeless folks needing to camp on green spaces. |
| 1217 | Online Input | Room for improvement: We need to allow zoning for multi-use developments and MORE affordable housing options in downtown. Every single new building needs to have 1. environmental impact assessment and greener infrastructure 2. affordable housing baked-in 3. multi-use zoning and development. Cities such as Somerville, MA and Durham, NC are great examples of cities prioritizing mixed-use development to preserve the character, walkability, and appeal of their downtown communities. Reflects well: Knoxville has some incredible parks (Cherokee, Lakeshore, IJAMS, etc.) that need better public transit options. It's almost impossible for people without cars to access these parks. Transportation: MORE, MORE, MORE buses and public transit options. It is impossible for people in outer areas of Knoxville to access downtown in a timely manner. One bus route down Kingston Pike does not cut it for "Access". Ideally, parents should feel comfortable letting teens ride from Farragut or Strawberry Plains into downtown (and have plenty of options to get around the country unaided!) Buses that are CARBON NEUTRAL and ELECTRIFIED. Better access to Greyhound and interstate transit options in CENTRAL DOWNTOWN. Otherwise, Knoxville will choke on car transit. |
| 1218 | Online Input | I was very surprised that with all the growth, Knoxville has very few planned communities. Even finding one with a pool was hard. People want places where they can live work and play. As Knoxville grows, it would be great to have communities such as Baxter Village in South Carolina. https://www.baxtertowncenter.com/ |

| 1219 | Online Input | Consider for new development, a tax/long term (yearly) usage fee (to users when Agriculture productive areas (tillable soil) are forever locked into subdivisions (soil unusable, covered over or unavailable for food production). This practice is somewhat common to modify elevations to achieve â level lots (some 15's, 20's and more in depth) where agricultural land is covered and lost for food production for several human life-times. The monetary collections might be directed for educating the local citizens (and developers) the long-term consequences of these action/decisions and provide a smaller footprint on the surrounding ecology. This concern directed is for the total area of Knox County. An additional possibility would be to collect (save) productive topsoil info required green & grow areas, maybe incorporating this practice within the development expectations., |
|------|--------------|---|
| 1220 | Online Input | Build parks and greenways in Hardin Valley since there is currently absolutely no recreation opportunities in the area. |
| 1221 | Online Input | Not allowing private business to expand to county park, such as Concord Marina wanting to expand their marina along the lake into the County Park. |
| 1222 | Online Input | To preserve some natural landscapes so that younger generations can see forests without having to drive to the Smoky Mountain National Park to do so. |
| 1223 | Online Input | I would like to see more wild and green space preserved. I would like to see spaces that allow residents and particularly children to experience the natural beauty of this region. |
| 1224 | Online Input | I would like to see more limitations on residential development and more redevelopment of already residential areas (encouraging reuse of existing blighted areas such as the Clinton highway area near Travis Foods). Residential Housing constructed on larger lots where large trees remain after construction have reduced energy bills by as much as 25% according to USDOE studies. Residential housing constructed where the land is not graded and reshaped before development provides a significant better opportunity for rainwater runoff to be captured on the property thereby averting flood damage in downstream areas (USGS and TVA). The current surge in residential development is creating traffic congestion, overcrowded schools, and a push to put to many people into a small area. Over development is also causing significant light pollution (lack of dark areas during sleep periods is a significant contributor to sleep deprivation). |

| 1225 | Online Input | Goals to pursue |
|------|--------------|---|
| | | - Preserving mature trees and green space's on public and private land (establish strong incentives and processes to preserve them) |
| | | - Preserving ridge tops (e.g., development on ridge at Hardin Valley is unsightly and likely erosive) |
| | | - Ensuring adequate services, including school capacity, roads, and utilities are sufficient to serve new populations BEFORE approving housing developments |
| | | - Avoiding further development sprawl |
| | | - Implementing stronger incentives to develop abandoned/unused structures and brownfield space instead of developing green space. Los Angeles's Adaptive Reuse Ordinance and "ARO 2.0" that is in the works allows for defunct downtown office buildings to be converted to housing and is worth examining for lessons/ideas applicable for Knox County. |
| | | - Eliminating sedimentation and runoff from construction areas to protect our water |
| | | - Establishing smarter approaches/policies (including promoting infiltration) to manage stormwater, especially in flood-prone watersheds |
| | | - Preventing the planting of additional non-native, invasive species and working to eradicate their infestations that supplant native species |
| | | - Changing the culture that results in a shameful amount of litter - litter that spoils views along our highways and quality of our waterways. |

| 1226 | Online Input | We need a recreational green area on Hardin Valley Rd. We do NOT need more housing, crowding, chaotic traffic! My family already had part of their property lost to widening road, building of schoolsand we already have so much noise, traffic, litteringBarely can drive out from our property at multiple times in the dayWe cherish our beautiful, Hardin Valley, and we are losing all the enchantment, and natural beauty .Please consider ways that you can benefit the existing population, using the tax dollars we pay.DO NOT ignore those who care about our current neighborhood. Do not create a bigger disaster around us. |
|------|--------------|---|
| 1228 | Online Input | Zoo Knoxville is a treasure for Knoxville. It could be as big for Knoxville as the TN Aquarium was for downtown Chattanooga. Knoxville should look to expand the facility and infrastructure around it. Tourists (and sales tax revenue) already come from at least the Crossville/Cookeville and Chattanooga area to Zoo Knoxville. You may already be getting SE Kentucky and Western NC. Additional marketing to extended region media markets could help. The facility is worth additional investment and seems to have a lot of potential for expansion. |
| 1229 | Online Input | Knoxville and Knox County have great opportunities in hosting conventions and tourism for the nation with Opportunities like the Bass Masters tournament that was hosted a few years ago. Knox County should continue to invest in its stream and lake access areas. |
| 1230 | Online Input | Stop destroying farmland in Knox County. |
| 1231 | Online Input | rezone the schools so we are equally represented fairly as opposed to now where we have some overcrowding and underutilized schools |
| 1232 | Online Input | Parks, parks, parks. We need more green areas for our communities. Especially in Hardin Valley! |
| 1233 | Online Input | Neighborhoods with mixed housing and commercial development along with safe streets for walking and biking will bring economic success. People want to drive less and enjoy activities, businesses, restaurants in their neighborhoods. |
| 1234 | Online Input | A mixed-use area that is stoppable, walkable, eventful, and gives the feel of a place to go on a Friday night. A downtown hub that is in West Knoxville to remove the need of driving to downtown. Turkey Creek is not walkable. |

| 1235 | Online Input | I would like to see a central outdoor gathering place for people of all ages with various activities. Having 3 teenage children, this can be a challenge to find a spot where all personalities can be happy. Something that has outdoor activities like a skatepark alongside shopping, artistic endeavors like rotating exhibits, and/or an outdoor setup for concerts and such. |
|------|--------------|--|
| 1236 | Online Input | Limit development and growth so that the city does not become more overcrowded, less affordable, and more riddled with crime. |
| 1237 | Online Input | Love the parks in the county! Keep adding park spaces. They all get used! Can we please keep the restrooms open year-round? The ones at Ball Camp Park are closed in the winter and that park is used every day, especially by families and people who walk laps. |
| 1238 | Online Input | I am an elementary school teacher. I notice that many schools, even new schools, are having overcrowding issues due to all the new people moving to the area. I think schools need attention and expansions. |
| 1238 | Online Input | More parks, more Greenways, more protected urban wilderness spaces |
| 1240 | Online Input | There are very limited parks and community / youth sports fields in Hardin Valley. This needs to be a focus - we are running out of land quickly. |
| 1241 | Online Input | Three prong approach 1. Ask all landowners who are able to pick up litter quarterly on their property. Create some easy way for a landowner to ask for help if they can't safely pick up the litter along the road of their property. 2. Do a campaign of some low budget mention every time kind to remind people that litter is gross, pollutes, ugly, doesn't |
| | | biodegrade, harmful to animals & interferes with water which can harm drivers as well. Also, when taking your garbage to the dump strap it down TIGHT!!! 3. Increase the number of groups the county has picking up litter. Have a group of vests, picker upper things people like me can borrow when we organize community litter pickups. |
| 1242 | Online Input | Please add more parks that cover a wide age range of kids - places for biking and scootering plus climbing playground equipment and swings. |

| 1243 | Online Input | There must be much more attention to protection of the scenic integrity (what little still remains) of our county. Rural areas, agricultural land, and prime soils in particular are routinely and almost systematically ignored, in stark contradiction to what was laid out in Knox County General Plan 2033! This needs far more careful planning, better definition, strong policies and safeguards to be enforceable. Sadly, developers have become accustomed to exploit the weakness of the planning staff and the planning commission, and the habit of the latter and the county commission to rubber-stamp almost every application that disregards these principles that are vital to the livability, sustainability and resilience or community. |
|------|--------------|--|
| 1244 | Online Input | It would be great to have a large park in Hardin Valley. Some walking trails. |
| 1245 | Online Input | Please convert every bit of land you can to some kind of protected area so that we have any green space left in Knox County. It's all being developed. |
| 1246 | Online Input | Could the Keller Bend Bluff Park be opened to the public? |
| 1247 | Online Input | Maintained public greenways, I see, are a great opportunity to provide easy recreation for the new developments. It allows surrounding residents opportunities to enjoy outside without needing to drive to a city park or to the mountains. Its boosts physical activity and encourages neighborly interactions. Greenways that connect communities are a large benefit to those around them. |
| 1248 | Online Input | Enforce the Knox County Hillside and Ridgetop Protection Plan so that the beauty of the ridges and mountains is not torn to shreds by developers seeking to build 100+ houses on properties that are not fit to handle the development. |
| 1249 | Online Input | Please, please protect the low density and hillside protection in the northwest sector. We need more greenspaces and recreation areas to support the population explosion in Hardin valley |
| 1250 | Online Input | We should call for more thoughtfully planned neighborhoods. No cookie-cutter houses stacked on top of each other with little yard space. Dog parks and green space should be built into each planned residential parcel, and house designs should include more yard space and more creative designs so that rows of houses aren't dull and boring. Each residence should include natural colors that blend into the environment to create a better aesthetic. Lastly, new neighborhoods should be linked with other residential communities to divert heavy traffic from main roads and create safer walking opportunities. |

| 1251 | Online Input | Topographically and drainage-wise our area can be very challenging. Development should be encouraged in areas that are least challenging and have ready access to utilities, while somehow retaining areas more challenged for parks, activity areas, etc. The reality is most parks appear underutilized currently, but some greenery is nice mixed in with development. Encouraging higher density and mixed-use development would be great as wellhigher density means that less land is used for the same number of people and adding in mixed-use means those people have to travel shorter distances, often a walk or a bike ride, to obtain goods/services. |
|------|--------------|---|
| 1252 | Online Input | Preference should be given to infill development to make sure that downtown Knoxville is vibrant and safe. Special economic incentives based on a master plan for revitalization that includes corporate recruitment, both luxury and affordable housing and recreation/shopping/arts is vital. Let's make downtown a work, live, and play environment! There are a lot of great examples including Charlotte, NC |
| 1253 | Online Input | We have beautiful parks and public playgrounds and pools. My idea is to encourage builders/developers in lieu of parks w/in a development, encourage them on make a donation to existing green spaces/parks/pools etc. For example, if there is development close to a park the developer and builder donates \$20K to update the playground equipment or to finish out the public pool or add a pickleball court. |
| 1254 | Online Input | There are not enough walkable sidewalks in Knoxville, especially North Knoxville. Cedar Lane, Merchants, and Broadway should have safe clean walkable sidewalks. People cannot safely walk to public bus stops or grocery stores, or possibly walk home. The gas prices have risen like crazy, but everybody is forced to get in their cars to shop at the supermarkets, walk home, etc. Maybe if folks walked a bit more it might improve their overall health also and they would save on expensive gas and less traffic congestion. Also safe bike lanes on Broadway, Cedar and Merchants again would reduce car traffic and improve health of Knoxville and save folks on expensive gas money. |
| 1255 | Online Input | Please stop allowing MPC to develop areas without proper roads to accommodate growth. East Knox should be more developed with new growth and stop approving growth a single lane road. Expand public transportation and widen roads with shoulders/guardrails. |

| 1256 | Online Input Online Input | Ability to get to public spaces and parks and services by walking or bicycling during the weekday working hours versus only in evenings or weekends or summer due to lack of sidewalks or greenway connections (available only during non- school hours). Reduce road congestion |
|------|------------------------------|---|
| 1257 | Online Input | Utilizing abandoned railroad lines to revamp for walking and |
| | | bicycling. |
| 1259 | Online Input | Plans and ACTION to maintain and improve infrastructure such as roads BEFORE new construction. The development for the last 10+ years in the Hardin Valley area has been enormous to say the least and it seems there has been no thought, plans, or action to maintain or make more roads or access points for all the traffic that the new developments (school, business, subdivisions) have created. Our roads are not maintained as well as the right of ways kept mowed or maintained. Why would you build more structures or roads (whether business or residential) and you don't even maintain what we currently have. You ask for suggestions, but where is the ACTION behind the requests???? Thank you for allowing us to respond, now please, do something about it. HELP! God bless you |
| 1260 | Online Input | Move Amhurst SW to extend it to Schaad. Work a deal to trade existing RW for new RW starting at curve in front of cement plant thru wet area between existing homes. |
| 1261 | Online Input | Repave the roads, Oak Ridge Hy is terrible from the red light to Grace Baptist! Many others are just as bad, where are our road tax dollars going??? |
| 1262 | Online Input | Knox county needs parks. As more and more housing goes in, people need public spaces including bike trails, sidewalks and parks. There should be an overlook park so that people can see our lovely hills and mountains. Transportation by bike so that people can get out from behind the wheel and exercise! I am speaking specifically about the Harden Valley area. Think in terms of now that we have housing, how do we make it a community? Sidewalks, bike trails and parks along the style of the First creek and Third Creek styles. |

| 1263 | Online Input | Create a developmental rights program where developers can buy development rights of a farm so landowners can get revenue out of their farm without discontinuing the farm and giving up the land. The developer then gets to use those rights on other property and projects to increase the density, but we also get to keep agriculture and farms. Improvement of county parks and increasing the activities available within those parks would be nice. I know the plan for the improvement of the park near the cove was spectacular and would be of great benefit to the county and residents within. I love going to Florida and riding bicycles because they have pedestrian walks and bike lanes. It's not something that is provided in Knox County right now, but I think it would be of great benefit to residents if we worked on adding bike lanes and crosswalks. Our roads are in terrible shape. This is mostly because our county MPC keeps approving development after development without taking in consideration what's already been approved and not yet built out. Then when they do build out and you compound the ones approved after that, we end up with heavily congested roads and schools. MPC & County commission both have got to stop approving developments when they don't take the time to look at the whole picture. They are literally destroying our county and the scenery, along with the infrastructure. We have to make infrastructure a top priority. |
|------|------------------|---|
| 1264 | Online Input | We need more parks and bicycle lanes. It would be nice if the downtown Greenway could connect with the Greenway by the airport |
| 1265 | Online Input | we HAVE to solve the morning and afternoon traffic around the schools. the area of Kingston Pike and Campbell Station roads is WAAAAYYYY too congested. If I am not at that intersection by 8 am my kids are late for school (8:30 bell). I would have them take the bus, but the buses are so overcrowded that many times kids are sitting in the aisles with no seat. |
| 1266 | Online Input | New neighborhoods should be required to have sidewalks. |
| 1267 | Online Input | I would love to see all the greenways connected, not just by roads. It would also be great to see more sidewalks to provide more safety for walkers and bikers. |
| 1268 | Meeting in a box | Focus on better access to healthy foods/fresh produce, less fast food |
| 1269 | Meeting in a box | Focus on mitigating gentrification and redistributing land to the black community that was harmed by urban renewal |
| 1270 | Meeting in a box | Censoring parts of South Knoxville from developers and apartment building |

| 1001 | | |
|------|------------------|---|
| 1271 | Meeting in a box | Promoting small business growth in Happy Holler area of Broadway |
| 1272 | Meeting in a box | Creating a river walk in South Knoxville along the Tennessee River |
| 1273 | Meeting in a box | More affordable housing for multiple family living situation |
| 1274 | Meeting in a box | Chapman highway - less big box retail, slower lanes, walkability issues |
| 1275 | Meeting in a box | With the stadium (parking is going to be a massive issue |
| 1276 | Meeting in a box | Prioritizing current residents from getting priced out of their homes matters: Need more affordable housing |
| 1277 | Meeting in a box | Gap housing: starter homes, town homes, condos |
| 1278 | Meeting in a box | Being intentional about what developers obtain access to public funds. When PILOT/TIF contracts expire the development often turn into luxury condos |
| 1279 | Meeting in a box | Less subdivisions of single family homes |
| 1280 | Meeting in a box | More affordable apartment complexes for middle / low income earners |
| 1281 | Meeting in a box | Protect open spaces (parks, greenways, farmland etc.) |
| 1282 | Meeting in a box | Tax incentives for people to keep their farmland (outside of greenbelt) |
| 1283 | Meeting in a box | More affordable child care for their families |
| 1284 | Meeting in a box | I think when we're discussing making things better, we need to find more ways to make social services accessible (food, childcare, senior resources, rental assistance). We need increased access to spaces to move and play (sidewalks, basketball courts, parks) We need a food hub to bring in more locally-grown food to be distributed to the restaurant that need them. |
| 1285 | Meeting in a box | We need to prioritize land use to grown food in the country and in more urban areas |
| 1286 | Meeting in a box | Walkability especially outside downtown / University of Tennessee. I live in near merchants drive (its unsafe to walk anywhere) |
| 1287 | Meeting in a box | Developing, protecting areas occupied by People of Color (maybe include more People of Color/Black people/residents from underserved places in this process |
| 1288 | Meeting in a box | Waterfront areas/urban wilderness should be preserved |
| 1289 | Meeting in a box | The downtown area reflects well on the community. Areas with great growth need focus to meet needs |
| 1290 | Meeting in a box | Safer and more accessible biking |
| 1291 | Meeting in a box | Even more acceptance of diverse communities |
| 1292 | Meeting in a box | Improve community centers (include more resources) |
| 1293 | Meeting in a box | Affordable/safe housing |
| 1294 | Meeting in a box | Sidewalks! |

| 1296Meeting in a boxAccess to grocery stores1297Meeting in a boxNot covering every inch of the river with condos1298Meeting in a boxEast Knoxville needs lots of support. Infrastructure improvements in this area fall short of those in wealthier areas1299Meeting in a boxThe Tennessee River needs to be better preserved1300Meeting in a boxEvery road in the city needs work1301Meeting in a boxIncreased development of affordable housing1302Meeting in a boxImproved Infrastructure to support growth (Emory road/Farragut)1303Meeting in a boxBetter access to parks and greenways1304Meeting in a boxBetter planning and construction (too much sprawl and cheap construction)1304Meeting in a boxPreservation of farm land and green spaces, especially those open to all1305Meeting in a boxAll development is car oriented and needs to be more focused on pedestrians, bikes and mixed-use solutions1306Meeting in a boxPreservation of historic buildings/locations (Knoxville college, Pryor Brown garage etc.)1307Meeting in a boxGreenways that connect to logical places. (Stanley Lippincott to Ft Dickerson or Dogwood Elementary to Baker Creek. I love watching Sevier Avenue get businesses. New businesses appearing on Magnolia, Central Avenue blossoming. Growing these and hopefully a business corridor on MLK someday1308Meeting in a boxMore compactness in the downtown and just out of downtown area. I feel as if the county-vide1309Meeting in a boxGreenspaces, parks should be pr | 1205 | | |
|--|------|------------------|--|
| 1297 Meeting in a box Not covering every inch of the river with condos 1298 Meeting in a box East Knoxville needs lots of support. Infrastructure improvements in this area fall short of those in wealthier areas 1299 Meeting in a box The Tennessee River needs to be better preserved 1300 Meeting in a box Every road in the city needs work 1301 Meeting in a box Increased development of affordable housing 1302 Meeting in a box Increased development of support growth (Emory road/Farragut) 1303 Meeting in a box Better access to parks and greenways 1304 Meeting in a box Better planning and construction (too much sprawl and cheap construction) 1305 Meeting in a box Preservation of farm land and green spaces, especially those open to all 1305 Meeting in a box More access to a healthy food source 1307 Meeting in a box More access to a healthy food source 1307 Meeting in a box Greenways that connect to logical places. (Stanley Lippincott to Ft Dickerson or Dogwood Elementary to Baker Creek. I love watching Sevier Avenue get businesses. New businesses appearing on Magnolia, Central Avenue blossoming. Growing these and hopefully a business corridor on MLK someday 1308 Meeting in a box More spaces, parks should b | 1295 | Meeting in a box | Green areas in urban spaces |
| 1298 Meeting in a box East Knoxville needs lots of support. Infrastructure improvements in this area fall short of those in wealthier areas 1299 Meeting in a box The Tennessee River needs to be better preserved 1300 Meeting in a box Every road in the city needs work 1301 Meeting in a box Increased development of affordable housing 1302 Meeting in a box Improved Infrastructure to support growth (Emory road/Farragut) 1303 Meeting in a box Better access to parks and greenways 1304 Meeting in a box Preservation of farm land and green spaces, especially those open to all 1305 Meeting in a box All development is car oriented and needs to be more focused on pedestrians, bikes and mixed-use solutions 1307 Meeting in a box More access to a healthy food source 1307 Meeting in a box Greenways that connect to logical places. (Stanley Lippincott to Ft Dickerson or Dogwood Elementary to Baker Creeek. I love watching Sevier Avenue get businesses. New businesses appearing on Magnolia, Central Avenue blossoming. Growing these and hopefully a business coridor on MLK someday 1308 Meeting in a box Greenspaces, parks should be preserved. Increases the attractiveness 1309 Meeting in a box Greenspaces, parks should be preserved. Increases the attractiveness | | - | |
| Improvements in this area fall short of those in wealthier areas 1299 Meeting in a box The Tennessee River needs to be better preserved 1300 Meeting in a box Every road in the city needs work 1301 Meeting in a box Increased development of affordable housing 1302 Meeting in a box Increased development of affordable housing 1303 Meeting in a box Better access to parks and greenways 1303 Meeting in a box Better planning and construction (too much sprawl and cheap construction) 1304 Meeting in a box Preservation of farm land and green spaces, especially those open to all 1305 Meeting in a box All development is car oriented and needs to be more focused on pedestrians, bikes and mixed-use solutions 1307 Meeting in a box More access to a healthy food source 1307 Meeting in a box Creenways that connect to logical places. (Stanley Lippincott to FT Dickerson or Dogwood Elementary to Baker Creek. Hove watching Sevier Avenue get businesses. New businesses appearing on Magnolia, Central Avenue blossoming. Growing these and hopefully a business corridor on MLK someday 1308 Meeting in a box More compactness in the downtown and just out of downtown area. I feel as if the county is so spread out that its hard to feel connected to it county-wide | | - | |
| 1299 Meeting in a box The Tennessee River needs to be better preserved 1300 Meeting in a box Increased development of affordable housing 1301 Meeting in a box Increased development of affordable housing 1302 Meeting in a box Increased development of affordable housing 1303 Meeting in a box Better access to parks and greenways 1303 Meeting in a box Better caccess to parks and greenways 1304 Meeting in a box Better planning and construction (too much sprawl and cheap construction) 1305 Meeting in a box Preservation of farm land and green spaces, especially those open to all 1305 Meeting in a box All development is car oriented and needs to be more focused on pedestrians, bikes and mixed-use solutions 1306 Meeting in a box More access to a healthy food source 1307 Meeting in a box Preservation of historic buildings/locations (Knoxville college, Pryor Brown garage etc.) 1307 Meeting in a box Greenways that connect to logical places. (Stanley Lippincott to Ft Dickerson or Dogwood Elementary to Baker Creek. I love watching Sevier Avenue get businesses. New businesses appearing on Magnolia, Central Avenue blossoming. Growing these and hopefully a business corridor on MLK someday 1308 Meeting in a box More | 1298 | Meeting in a box | |
| 1300 Meeting in a box Every road in the city needs work 1301 Meeting in a box Increased development of affordable housing 1302 Meeting in a box Improved Infrastructure to support growth (Emory road/Farragut) 1303 Meeting in a box Better access to parks and greenways 1303 Meeting in a box Better planning and construction (too much sprawl and cheap construction) 1304 Meeting in a box Preservation of farm land and green spaces, especially those open to all 1305 Meeting in a box All development is car oriented and needs to be more focused on pedestrians, bikes and mixed-use solutions 1306 Meeting in a box More access to a healthy food source 1307 Meeting in a box Preservation of historic buildings/locations (Knoxville college, Pryor Brown garage etc.) 1307 Meeting in a box Greenways that connect to logical places. (Stanley Lippincott to Ft Dickerson or Dogwood Elementary to Baker Creek. I love watching Sevier Avenue get businesses. New businesses appearing on Magnolia, Central Avenue blossoming. Growing these and hopefully a business corridor on MLK someday 1308 Meeting in a box More compactness in the downtown and just out of downtown area. I feel as if the county-wide 1309 Meeting in a box More spaces that foster community (parks with barbecue grills, chess table | | | improvements in this area fall short of those in wealthier areas |
| 1301 Meeting in a box Increased development of affordable housing 1302 Meeting in a box Improved Infrastructure to support growth (Emory road/Farragut) 1303 Meeting in a box Better access to parks and greenways 1304 Meeting in a box Better planning and construction (too much sprawl and cheap construction) 1304 Meeting in a box Preservation of farm land and green spaces, especially those open to all 1305 Meeting in a box All development is car oriented and needs to be more focused on pedestrians, bikes and mixed-use solutions 1306 Meeting in a box More access to a healthy food source 1307 Meeting in a box Oreenways that connect to logical places. (Stanley Lippincott to Ft Dickerson or Dogwood Elementary to Baker Creek. I love watching Sevier Avenue get businesses. New businesses appearing on Magnolia, Central Avenue blossoming. Growing these and hopefully a business corridor on MLK someday 1308 Meeting in a box Greenspaces, parks should be preserved. Increases the attractiveness 1309 Meeting in a box Greenspaces, parks should be preserved. Increases the attractiveness 1309 Meeting in a box Greenspaces, parks should be preserved. Increases the attractiveness 1309 Meeting in a box Greenspaces and wildlife habitat 1310 < | 1299 | Meeting in a box | The Tennessee River needs to be better preserved |
| 1302 Meeting in a box Improved Infrastructure to support growth (Emory road/Farragut) 1303 Meeting in a box Better access to parks and greenways 1303 Meeting in a box Better planning and construction (too much sprawl and cheap construction) 1304 Meeting in a box Preservation of farm land and green spaces, especially those open to all 1305 Meeting in a box All development is car oriented and needs to be more focused on pedestrians, bikes and mixed-use solutions 1306 Meeting in a box More access to a healthy food source 1307 Meeting in a box Preservation of historic buildings/locations (Knoxville college, Pryor Brown garage etc.) 1307 Meeting in a box Greenways that connect to logical places. (Stanley Lippincott to Ft Dickerson or Dogwood Elementary to Baker Creek. Hove watching Sevier Avenue get businesses. New businesses appearing on Magnolia, Central Avenue blossoming. Growing these and hopefully a business corridor on MLK someday 1308 Meeting in a box More compactness in the downtown and just out of downtown area. I feel as if the county is so spread out that its hard to feel connected to it county-wide 1309 Meeting in a box More spaces that foster community (parks with barbecue grills, chess tables etc.) 1310 Meeting in a box Preserve green spaces and wildlife habitat 1312 <td< td=""><td>1300</td><td>Meeting in a box</td><td>Every road in the city needs work</td></td<> | 1300 | Meeting in a box | Every road in the city needs work |
| road/Farragut)1303Meeting in a boxBetter access to parks and greenways1303Meeting in a boxBetter planning and construction (too much sprawl and cheap construction)1304Meeting in a boxPreservation of farm land and green spaces, especially those open to all1305Meeting in a boxAll development is car oriented and needs to be more focused on pedestrians, bikes and mixed-use solutions1306Meeting in a boxMore access to a healthy food source1307Meeting in a boxPreservation of historic buildings/locations (Knoxville college, Pryor Brown garage etc.)1307Meeting in a boxGreenways that connect to logical places (Stanley Lippincott to Ft Dickerson or Dogwood Elementary to Baker Creek. I love watching Sevier Avenue get businesses. New businesses appearing on Magnolia, Central Avenue blossoming. Growing these and hopefully a business corridor on MLK someday1308Meeting in a boxGreenspaces, parks should be preserved. Increases the attractiveness1310Meeting in a boxGreenspaces, parks should be preserved. Increases the attractiveness1310Meeting in a boxPreserve green spaces and wildlife habitat1312Meeting in a boxPreserve green spaces and wildlife habitat1313Meeting in a boxPreserve green spaces and wildlife habitat1314Meeting in a boxPreserve green spaces and wildlife habitat1315Meeting in a boxCreate urban edible gardens1311Meeting in a boxCreate urban edible gardens1312Meeting in a boxApprove mixed-use la | 1301 | Meeting in a box | Increased development of affordable housing |
| 1303 Meeting in a box construction (and construction) 1304 Meeting in a box preservation of farm land and green spaces, especially those open to all 1305 Meeting in a box preservation of farm land and green spaces, especially those open to all 1305 Meeting in a box preservation of farm land and green spaces, especially those open to all 1305 Meeting in a box preservation of historic buildings/locations (Knoxville college, Pryor Brown garage etc.) 1307 Meeting in a box preservation of historic buildings/locations (Knoxville college, Pryor Brown garage etc.) 1307 Meeting in a box preservation or Dogwood Elementary to Baker Creek. I love watching Sevier Avenue get businesses. New businesses appearing on Magnolia, Central Avenue blossoming. Growing these and hopefully a business corridor on MLK someday 1308 Meeting in a box for ecompactness in the downtown and just out of downtown area. I feel as if the county is so spread out that its hard to feel connected to it county-wide 1309 Meeting in a box creenspaces, parks should be preserved. Increases the attractiveness 1310 Meeting in a box create urban edible gardens 1311 Meeting in a box Preserve green spaces and wildlife habitat 1312 Meeting in a box Create urban edible gardens 1313 Meeting in a box Cornections from city to each community or neighborhood in county and to each other 1316 Meeting i | 1302 | Meeting in a box | |
| Image: space of the second s | 1303 | Meeting in a box | Better access to parks and greenways |
| open to all1305Meeting in a boxAll development is car oriented and needs to be more focused on pedestrians, bikes and mixed-use solutions1306Meeting in a boxMore access to a healthy food source1307Meeting in a boxPreservation of historic buildings/locations (Knoxville college, Pryor Brown garage etc.)1307Meeting in a boxGreenways that connect to logical places (Stanley Lippincott to Ft Dickerson or Dogwood Elementary to Baker Creek. Hove watching Sevier Avenue get businesses. New businesses appearing on Magnolia, Central Avenue blossoming. Growing these and hopefully a business corridor on MLK someday1308Meeting in a boxMore compactness in the downtown and just out of downtown area. I feel as if the county is so spread out that its hard to feel connected to it county-wide1309Meeting in a boxGreenspaces, parks should be preserved. Increases the attractiveness1310Meeting in a boxPreserve green spaces and wildlife habitat1312Meeting in a boxCreate urban edible gardens1313Meeting in a boxLess racial division between West and East Knoxville1314Meeting in a boxApprove mixed-use land development1315Meeting in a boxConnections from city to each community or neighborhood in county and to each other1317Meeting in a boxApprove mixed-use land development1317Meeting in a boxApprove mixed-use land development | 1303 | Meeting in a box | |
| Image: Section of the section of th | 1304 | Meeting in a box | |
| 1307Meeting in a box Pryor Brown garage etc.)1307Meeting in a box Meeting in a box For Dickerson or Dogwood Elementary to Baker Creek. I love watching Sevier Avenue get businesses. New businesses appearing on Magnolia, Central Avenue blossoming. Growing these and hopefully a business corridor on MLK someday1308Meeting in a box Meeting in a box Meeting in a box Meeting in a box Taration of the compactness in the downtown and just out of downtown area. I feel as if the county is so spread out that its hard to feel connected to it county-wide1309Meeting in a box More spaces, parks should be preserved. Increases the attractiveness1310Meeting in a box Creenspaces, parks should be preserved. Increases the attractiveness1311Meeting in a box Preserve green spaces and wildlife habitat1312Meeting in a box Create urban edible gardens1313Meeting in a box Create urban edible gardens1314Meeting in a box Preserve green spaces and wildlife habitat1315Meeting in a box Connections from city to each community or neighborhood in county and to each other1317Meeting in a box Proserve green space and community or neighborhood in county and to each other1317Meeting in a box Proserve green space and community or personality | 1305 | Meeting in a box | • |
| Pryor Brown garage etc.)1307Meeting in a boxGreenways that connect to logical places. (Stanley Lippincott to Ft Dickerson or Dogwood Elementary to Baker Creek. I love watching Sevier Avenue get businesses. New businesses appearing on Magnolia, Central Avenue blossoming. Growing these and hopefully a business corridor on MLK someday1308Meeting in a boxMore compactness in the downtown and just out of downtown area. I feel as if the county is so spread out that its hard to feel connected to it county-wide1309Meeting in a boxGreenspaces, parks should be preserved. Increases the attractiveness1310Meeting in a boxMore spaces that foster community (parks with barbecue grills, chess tables etc.)1311Meeting in a boxCreate urban edible gardens1312Meeting in a boxLess racial division between West and East Knoxville1314Meeting in a boxPublic restrooms downtown1315Meeting in a boxConnections from city to each community or neighborhood in county and to each other1317Meeting in a boxMaking each community or section of county a recognizable one with their own environment or personality | 1306 | Meeting in a box | More access to a healthy food source |
| Image: constraint of the second sec | 1307 | Meeting in a box | |
| 1308Meeting in a boxMore compactness in the downtown and just out of downtown area. I feel as if the county is so spread out that its hard to feel connected to it county-wide1309Meeting in a boxGreenspaces, parks should be preserved. Increases the attractiveness1310Meeting in a boxMore spaces that foster community (parks with barbecue grills, chess tables etc.)1311Meeting in a boxPreserve green spaces and wildlife habitat1312Meeting in a boxCreate urban edible gardens1313Meeting in a boxLess racial division between West and East Knoxville1314Meeting in a boxPublic restrooms downtown1315Meeting in a boxConnections from city to each community or neighborhood in county and to each other1317Meeting in a boxMaking each community or section of county a recognizable one with their own environment or personality | 1307 | Meeting in a box | to Ft Dickerson or Dogwood Elementary to Baker Creek. I love watching Sevier Avenue get businesses. New businesses appearing on Magnolia, Central Avenue blossoming. Growing |
| attractiveness1310Meeting in a boxMore spaces that foster community (parks with barbecue grills, chess tables etc.)1311Meeting in a boxPreserve green spaces and wildlife habitat1312Meeting in a boxCreate urban edible gardens1313Meeting in a boxLess racial division between West and East Knoxville1314Meeting in a boxPublic restrooms downtown1315Meeting in a boxApprove mixed-use land development1316Meeting in a boxConnections from city to each community or neighborhood in county and to each other1317Meeting in a boxMaking each community or section of county a recognizable one with their own environment or personality | 1308 | Meeting in a box | More compactness in the downtown and just out of downtown area. I feel as if the county is so spread out that its |
| Image: chess tables etc.)1311Meeting in a boxPreserve green spaces and wildlife habitat1312Meeting in a boxCreate urban edible gardens1313Meeting in a boxLess racial division between West and East Knoxville1314Meeting in a boxPublic restrooms downtown1315Meeting in a boxApprove mixed-use land development1316Meeting in a boxConnections from city to each community or neighborhood in county and to each other1317Meeting in a boxMaking each community or section of county a recognizable one with their own environment or personality | 1309 | Meeting in a box | Greenspaces, parks should be preserved. Increases the |
| 1312Meeting in a boxCreate urban edible gardens1313Meeting in a boxLess racial division between West and East Knoxville1314Meeting in a boxPublic restrooms downtown1315Meeting in a boxApprove mixed-use land development1316Meeting in a boxConnections from city to each community or neighborhood in county and to each other1317Meeting in a boxMaking each community or section of county a recognizable one with their own environment or personality | 1310 | Meeting in a box | More spaces that foster community (parks with barbecue grills, chess tables etc.) |
| 1313Meeting in a boxLess racial division between West and East Knoxville1314Meeting in a boxPublic restrooms downtown1315Meeting in a boxApprove mixed-use land development1316Meeting in a boxConnections from city to each community or neighborhood in county and to each other1317Meeting in a boxMaking each community or section of county a recognizable one with their own environment or personality | 1311 | Meeting in a box | Preserve green spaces and wildlife habitat |
| 1314Meeting in a boxPublic restrooms downtown1315Meeting in a boxApprove mixed-use land development1316Meeting in a boxConnections from city to each community or neighborhood in county and to each other1317Meeting in a boxMaking each community or section of county a recognizable one with their own environment or personality | 1312 | Meeting in a box | Create urban edible gardens |
| 1315Meeting in a boxApprove mixed-use land development1316Meeting in a boxConnections from city to each community or neighborhood in county and to each other1317Meeting in a boxMaking each community or section of county a recognizable one with their own environment or personality | 1313 | Meeting in a box | Less racial division between West and East Knoxville |
| 1316Meeting in a boxConnections from city to each community or neighborhood in county and to each other1317Meeting in a boxMaking each community or section of county a recognizable one with their own environment or personality | 1314 | Meeting in a box | Public restrooms downtown |
| County and to each other1317Meeting in a boxMaking each community or section of county a recognizable one with their own environment or personality | 1315 | Meeting in a box | Approve mixed-use land development |
| one with their own environment or personality | 1316 | | Connections from city to each community or neighborhood in |
| 1318 Meeting in a box Access with public transportation | 1317 | Meeting in a box | |
| | 1318 | Meeting in a box | Access with public transportation |

| 1319 | Meeting in a box | The homeless situation is no longer just a city issue. The county and city must work together and come up with a long term plan in order to facilitate a better strategy for those experiencing homelessness |
|------|------------------|---|
| 1320 | Meeting in a box | Even though housing is a major concern, our rural areas must be protected to maintain Knox county's beauty |
| 1321 | Meeting in a box | More monies available for single homeless individuals (housing) |
| 1322 | Meeting in a box | More funding for home owners to repair their houses and lawns (tree cutting etc.) |
| 1323 | Meeting in a box | More affordable housing for low income individuals |
| 1324 | Meeting in a box | Create a cap on how much landlords can charge tenants for rent and purchases (housing) |

15. Transportation Comments

| ID | SOURCE | COMMENTS |
|-----|---------------|---|
| 22 | Hardin Valley | Hardin Valley and Hickory Creek roads should be widened with added bike lanes. |
| 34 | Hardin Valley | The roads in Hardin Valley cannot support all of the new developments. Developers claim to make Road Improvements, but that is not happening. |
| 35 | Powell | Sidewalks for subdivisions, not just external |
| 40 | Hardin Valley | Talk to the leadership of Farragut about cost sharing; Plan ahead for developments to come. |
| 41 | Powell | Bike lanes for secondary and primary routes |
| 46 | Hardin Valley | Put greenways / parks anywhere before it is too late! |
| 47 | Powell | Harbison's crossroads area needs sidewalks and traffic improvements before any new developments are approved |
| 52 | Hardin Valley | Knox County roads cannot hold any more traffic. There are dangerous intersections that are not repaired - need to take action to keep building but helping infrastructure along with it. |
| 59 | Hardin Valley | Make Yarnell and Campbell Station intersection a 4 way stop to increase safety for crossing vehicles. |
| 65 | Hardin Valley | Cease awarding builders with approved projects based on their promise to fund Road Improvements. |
| 69 | Hardin Valley | Traffic to Pellissippi School is crazy! It's hard to get to later classes as it's backed up onside of P. Parkway, once under overpass - people get confused how to go straight. |
| 251 | South Doyle | Public transportation to jobs |
| 257 | South Doyle | Traffic calming and sidewalks on Sevier Ave |
| 262 | South Doyle | I would love to see a run to the airport from bus terminals |
| 263 | South Doyle | Sidewalks along Chapman Hwy and South of Kroger of Stone Rd to Colonial and beyond |
| 268 | South Doyle | Festival trolleys from South Knoxville on city |
| 269 | South Doyle | With rising amount of new housing, improve turning lanes, possibly widen John Sevier Hwy to improve safety |
| 275 | South Doyle | Better turn lanes on Chapman Hwy; no roundabout |
| 282 | Carter | Asheville Highway and other roads in the East are not ready for the volume of traffic; Five subdivisions are underway today and there are no improvements surrounding them |
| 288 | Carter | Ruggles Ferry and other roads associated off of it are not well suited for transportation - don't feel comfortable with being in the middle of these huge potential problems Including safety, noise, etc. |
| 294 | Carter | This is a major employment hub and only barely outside of the city limits. The County needs to collaborate with the city to |

| | | expand the KAT lines to this location to give workers more accessibility. |
|-----|-------------|---|
| 299 | Carter | Road improvements and traffic lights at Kitts Rd, Arms Rd, and Ashville Highway; Extension of Arms Rd to Strawberry Plains Pike; Slowing traffic for town business |
| 305 | Carter | Need a signal at Kitts Rd and Ashville Highway |
| 311 | Carter | New development in the area does lead to concerns for traffic and flow and shortcuts created through neighborhoods may not be viable. Make Knox more pedestrian friendly. |
| 321 | South Doyle | Influx of children and traffic in Karns - we need sidewalks between schools, parks, and stores |
| 324 | Carter | "Green gases" - multi parking where lots of scheduled pick-ups occur; Trolly style transit |
| 327 | South Doyle | Formalize 'bike lane' status for Matin Mill Pike from city limit to Blount County line |
| 330 | Carter | Turn lane Westbound Asheville Highway in front of dollar general/good stop gas station; Greenways |
| 333 | South Doyle | Make Chapman Hwy 4-lanes with a turn lane from downtown all the way to Seymour |
| 339 | South Doyle | The addition of low-density housing along Chapman highway is going to create severe traffic |
| 342 | South Doyle | Roads useable for bikes and car-speed controlled |
| 348 | South Doyle | Need to do Isle Residence; when they say Sevierville Pike can handle 3500 new car trips per day |
| 351 | South Doyle | Sevierville Pike from E. Henderson Chapel to Valley Grove Baptist Church needs wider and straightened roads |
| 354 | South Doyle | Add traffic light at Simpson Rd; add turn land from Knoxville to Seymour on Chapman |
| 357 | South Doyle | Sidewalks, bike lanes, make neighborhood safer with traffic calming, and make road developers add shoulders, not drop offs |
| 359 | South Doyle | More traffic lights on Chapman Hwy |
| 360 | South Doyle | Neubert Springs over Brown Mountain has railing electrical wires hanging |
| 363 | South Doyle | Chapman Hwy is a disaster - a stop light is needed at Sevierville Pike |
| 372 | Gibbs | Walking trails in Gibbs |
| 376 | Northshore | Traffic light at Woody Drive and Central Hollow |
| 382 | Northshore | Traffic light at Loop Rd and Concord Rd; No place to cross Concord Rd between Turkey Creek Drive and north circle. |
| 388 | Northshore | Development should be regulated to include turn lanes and more. |
| 391 | West | Use smaller KAT Buses and promote the bus system way nest. |
| 394 | Northshore | More bike trails, greenways, collector roads. |

| 395 | North Shore | Put a moratorium on all development until all infrastructure is in place |
|-----|-------------|--|
| 397 | West | Love that Urban schools are walkable - please don't move them out to more remote locations. |
| 399 | South Doyle | Chapman Highway bike access and possible footbridge to cross |
| 400 | Northshore | Developers should be required to improve connecting roads; Improve roadways with minimal destruction of homeowner property and natural resources. |
| 401 | Northshore | Too many roads that need improvement and they are too narrow - putting more traffic on them is dangerous. |
| 403 | West | Sidewalks on the North Shore. More bus transportation access. |
| 405 | South Doyle | Add sidewalks, bike lanes, greenways to allow for alternative modes of transport |
| 407 | Northshore | Do not believe in widening roads to be used for just a couple hours a day |
| 408 | South Doyle | Some bus routes only need an electric mini-van and not a big bus |
| 409 | West | More connected bike facilities for transportation. Focus on direct links that are safe. |
| 411 | South Doyle | More and better bike lanes |
| 411 | South Doyle | More bike lanes |
| 413 | Northshore | Make sure infrastructure is there before developments are approved - need appropriate road widths, more sidewalks in residential areas |
| 414 | South Doyle | County ordinance requiring bikes to have a strobe flashlight |
| 417 | Gibbs | Infrastructure should be improved before developments are approved. |
| 423 | Gibbs | Gibbs has almost no pedestrian pathways to provide safety for our citizens. There is one strip of sidewalks and no way to cross Harbison's crossroads intersection safely. |
| 429 | Gibbs | Find ways to keep the heavy traffic off local roads; Back roads not capable of handling the volume. |
| 435 | Gibbs | Understand that agricultural traffic on Washington Pike conflicts with other traffic |
| 441 | Gibbs | Require sidewalks in all developments and require developers to pay for it - if they want it, pay it. |
| 447 | Gibbs | Widen Washington Pike to accommodate new development - traffic is a problem |
| 453 | Gibbs | Area is too congested already - keep development density down, should be friendly for school traffic and children should be a priority. |
| 457 | West | Slow down the arterials. Safety risk isn't worth the speed benefit. |

| 459 | South Doyle | Improve Hillwood Avenue |
|-----|-------------|--|
| 461 | North Shore | Congestion off of Pellissippi Parkway (Westland) is terrible at peak times, maybe utilize frontage roads |
| 465 | South Doyle | Monorail, monorail |
| 467 | Northshore | Turning onto Northshore from Northshore landing during rush hour and school times is dangerous. |
| 471 | South Doyle | Get rid of Bike Lane on Moody Avenue - nobody bikes to Kroger those people drive to 3 Rivers Market or Trader Joes |
| 473 | Northshore | Road Improvements and funding before subdivision permits |
| 479 | Northshore | Extension of trails from concord Rd along Northshore to the cove |
| 485 | Northshore | Congestion mitigation along Northshore Drive |
| 491 | Northshore | North Campbell Station Rd widening/alternate route |
| 501 | Northshore | We need to fix traffic on Northshore - it is congested and dangerous. |
| 502 | Gibbs | Develop more asterial roads so we have better options to get around when traffic is backed up. |
| 503 | South Doyle | Improved bike protection zones |
| 504 | Gibbs | Improve separation and biking lanes. Provide more incentives for use of electric bikes and light e-vehicles: lanes, parking, charging. |
| 507 | Northshore | Widen Pellissippi parkway for commuters - it should be 3 lanes to accommodate growth. |
| 508 | Gibbs | Washington Pk congestion |
| 509 | South Doyle | Light rail from outside the city into the county |
| 510 | Gibbs | We need another red light to create a break in traffic so we can turn L out of store and roads. |
| 513 | Northshore | Do not need more density in Keller Bend/Tooles Bend as the roads are not able to handle it. |
| 515 | South Doyle | The roads are too narrow in most of the County |
| 519 | Gibbs | Calm traffic with more speed limits and physical measures. Plan for more steady traffic flow by coordinating signals for less 'stop and go' interruptions. |
| 519 | Northshore | Need bus transportation in the County |
| 521 | South Doyle | Sidewalks should be encouraging and supported in County developments. Support narrower street widths in neighborhoods to support traffic calming |
| 525 | Northshore | Two left turns from Northshore to Ebenezer (Westbound) |
| 527 | South Doyle | Roads need to be improved to support development before development is approved - let developers share a burden of the cost |
| 531 | Northshore | Maintain sector plans; Codify the Hillside Ridgetop Guidelines. |
| 533 | South Doyle | Any option for light rail would be a wonderful service for our county |

| 537 | Northshore | Roundabouts at lake; Lyons View/Northshore Westland |
|-----|-------------|---|
| 543 | Northshore | Sidewalks/Greenways along Northshore drive |
| 544 | Gibbs | Gibbs / Harbison crossroads is extremely congested during the morning hours for work and school commutes. |
| 550 | Gibbs | do not 4-lane Tazewell Pike or Emory Rd; A two way left turn lane might be better to handle the flow without turning these roads into interstates. |
| 563 | Gibbs | Expansion of Corryton Park to include walking trail - going post House Mountain including ballparks |
| 569 | Gibbs | Addition of safe shoulders around roads. |
| 573 | South Doyle | J.S. Hwy - make 4-lane; guardrail on MM Pike and N.S. Road over Brown Mountain; minimal shoulder for all roads as many are unsafe for buses |
| 575 | Gibbs | Limit development to rock controlled land |
| 579 | South Doyle | Traffic calming is needed on Chapman and several artery roads |
| 581 | Gibbs | Evaluate widening of Nickle Rd in light of traffic. |
| 586 | Carter | Straighter Carter School Road on East Side; Move Parker East for more room to rebuild stadium. |
| 587 | Gibbs | Consider roundabouts as new intersections |
| 597 | South Doyle | Chapman Hwy could be made much more efficient with more turn lanes, more no left turn intersections, and smart traffic signals |
| 610 | Gibbs | Connect Halls High to Gibbs schools/ Nicholas Gibbs house via greenway. |
| 611 | Gibbs | Intersect cut through unsafe and confusing |
| 616 | Gibbs | E Beeler Rd - Opportunity Ridge Beeler Farms subdivision is putting pressure on a narrow road. |
| 617 | Gibbs | Heavy traffic at certain times of day - pull off in offset intersections hard to get out at Tazewell Pike as the traffic is fast and backs up. |
| 623 | Gibbs | 2 intersections close; Maybe a roundabout? |
| 627 | Northshore | Do not do a wholesale widening of Northshore drive. |
| 628 | Carter | Need a signal at Arms Rd |
| 653 | Carter | Widen Brakebill Rd and other stretches of development; Pave roads in East Knox; Public transit to exit 398. |
| 660 | Gibbs | Greenway needed in the Gibbs area as there is not currently one there. |
| 666 | Gibbs | Stop approaching developments without putting infrastructure first. 8th district is way too congested; we have 5 approved developments without plans. |
| 672 | Gibbs | Make our school zones pedestrian friendly with sidewalks, traffic calming, and speed enforcement. |
| 684 | Carter | Calm traffic, address neighborhood safety |

| 690 | Carter | Better alternative routes for traffic, especially transfer trucks |
|-----|---------------|---|
| | | when I-40 is closed; More sidewalks for pedestrians; Traffic light at Huckleberry and Strawberry Plains Pike |
| 695 | Gibbs | Dog leg intersection and blind hill |
| 696 | Carter | Start putting infrastructure before developments. Improve |
| | Curter | roads prior to approving more houses. Then, traffic would not |
| | | always be an issue. |
| 701 | Gibbs | Need transportation; Synchronized intersections; more |
| | | premium transit options |
| 702 | Carter | Increased development requires wider roads; more housing |
| | | developments; congestion issues gone; and maintenance of |
| | | the rural feel |
| 707 | Gibbs | East-West/North-South connectivity between major corridors |
| | | in NE area -lack of connection |
| 708 | Carter | Require pedestrian crossing within PRZ zones so kids can |
| | | safely get to school, along with sidewalks. |
| 713 | Gibbs | Public transportation in Gibbs and Corryton - the CAC is not |
| | | enough |
| 719 | Gibbs | Greenway from Nichols Crosby to Edwards Crossing and |
| | | Ruritan Park. |
| 738 | Gibbs | Too many narrow and heavily travelled roads (Tazewell, |
| | | Washington, Millertown) |
| 744 | Hardin Valley | Provide connected trail system between greenspaces |
| 745 | West | Widen Hardin Valley for increased school traffic and rush hour. Lots of accidents near Pellissippi. |
| 751 | | |
| 751 | Hardin Valley | Development cannot be allowed without more careful consideration of adequacy of the roads to support traffic. |
| 757 | Hardin Valley | 1) Train for day transit, 2) more roundabouts, 3) more biking |
| 763 | West | Backup from R drive through on Cumberland Ave. |
| 769 | West | Interstate exchanges- expand lanes, reducing backup. |
| 775 | West | Sidewalk system city wide. Streetlights. Walkable. |
| | | |
| 781 | West | Improve road maintenance |
| 782 | Hardin Valley | The roads cannot support the continued subdivision growth. |
| 787 | Hardin Valley | Without widening projects, roads across the County will be unable to manage increased traffic. We must increase the |
| | | infrastructure budget (Emory Rd, Sevierville PK, Hardin Valley |
| | | Rd) |
| 788 | Hardin Valley | There must be movement; eliminate the left hand turns which |
| | | require crossing oncoming traffic; The latest improvement has |
| | | not improved traffic delays. |
| 793 | Hardin Valley | Cats' eyes in all roads, 2 lanes or more; Roundabouts are very |
| | | effective along with the rumble strips. |
| 794 | Hardin Valley | Do a better job at planning for future building with regards to |
| | - | infrastructure. |

| 799 | Hardin Valley | Have speed traps on Hardin Valley Road; Regularly use speed |
|-----|---------------|---|
| | 5 | capture stations. |
| 800 | Hardin Valley | 1) Fixing the intersection of W. Emory and Harrel Rd, 2) Fixing |
| | | intersection of Blacks Ferry and Cater Rd with better signs, 3) |
| | | W Emory and Beaver ridge Rds. |
| 805 | Hardin Valley | Follow thru on making the developers pay for Road |
| | | Improvements around their developments. Increase police |
| | | presence to control and enforce speed limits. |
| 810 | Gibbs | Concentrate density where adequate roads exist now; |
| | | Interconnections project development with adjacent |
| | | properties; Implement greenways and blue ways for |
| | | recreational access; enhance school systems. |
| 811 | Hardin Valley | Coordinate utilities and other industries so digging up the road |
| | | can be taken advantage of by multiple entities and save up |
| | | money and time. |
| 816 | Gibbs | Address peak hour congestion - most people only complain |
| | | about congestion at the peak hour; More roundabouts |
| 817 | Hardin Valley | Roundabout signage needs to be increased along the lines of |
| | | Canada, Europe, or Australia. |
| 822 | Gibbs | Make developers financially responsible for the direct impacts |
| | | of their developments - schools, roads, utilities, etc. |
| 823 | Hardin Valley | Greenways separated from traffic; Connections to Pellissippi |
| | | Community College are critical. |
| 829 | Hardin Valley | Improve the traffic jams created where I-640 joins 40 and 40 |
| | | exits onto Papermill by adding a flyover for 640 onto 40 with |
| | | an exit onto Papermill so there are not people getting on and |
| | | off 40 in the same area. |
| 866 | West | Improve walkable sidewalks |
| 871 | West | Create medians on Kingston to manage left turns in |
| | | congested area. |
| 872 | West | Improve Bus stops, safety, coverage, location space from |
| | | highways. |
| 877 | West | Cedar Bluff Rd. add medians and dedicated turn and merge |
| | | lanes (between 1-40 and Middlebrook) |
| 878 | West | Bike & Pedestrian infrastructure connecting schools to |
| | | resources like libraries, rec centers, parks, neighborhoods, etc. |
| 883 | West | Sidewalk to connect Hardin Valley Road to Forest Ridge |
| | | Apartments |
| 889 | West | Connect disjointed sidewalks between Francis and Weisgarber |
| | | on Middlebrook |
| 890 | West | Build a bike path from Lakeshore Park down along Lyons Bend |
| | | and to the end of Houser. |
| 895 | West | Expand Bike lanes to access businesses with stations to lock |
| | | bikes and eat/dine & shop. |

| Online | e Engagement | |
|--------|--------------|---|
| 1023 | South Doyle | Expand bus services into the county |
| 106- | | more attractive; facilitate trash removal with community resources and penalize those who waste |
| 1015 | Carter | Keep the highways maintained and clean; roads should be |
| 986 | Powell | No more traffic on treacherous intersection at Irwin Drive and Central Ave Pike. Limit development on Irwin to slow density. Blind hills and curves |
| 980 | Powell | Expand shoulder, add roundabout |
| 979 | Powell | More bike lanes and greenways in Powell |
| 955 | Powell | Improve roads before developments are approved. Before neighborhoods are made, unsafe or unlivable because of traffic overloads |
| 949 | Powell | Local municipal train running circulate around Knoxville (Streetcar concept) |
| 944 | West | Slip Lane is dangerous, and motorist don't know how to use it. |
| 943 | Powell | Expand road shoulders and bike lanes where possible |
| 938 | West | Managed turn lanes for papermill with paved shoulder for bikes. |
| 937 | Powell | Roundabout at front porch restaurant |
| 932 | West | Robinson Road, add rumble strips to center lanes. |
| 931 | West | North Shore needs help at many intersections and parks. |
| 926 | West | Speeding on Tazewell Pike, Noise and Dangerous. |
| 925 | West | Nubbin Ridge needs Improvements between Ebenezer and Westland Road. Possible connector to reduce traffic of Kingston Pike & North Shore. |
| 920 | West | Connect Jean Teague Greenway to Weisgarber greenway. |
| 919 | West | Connect disjoint sidewalks, build bus facilities, and connect local neighborhoods to business with walking paths. |
| 914 | West | Roundabouts @ Vanosdale, Sheffield, Buckingham and Bennington |
| 913 | West | Widen and manage grades for unfinished portion of McKamey (Amherst to ~Woods-Smith) connect sidewalks. |
| 908 | West | Make room for road cycling in Urban areas of the county (for commuting purposes). |
| 907 | West | Disconnect disjointed sidewalks and McKamey, Amherst and Francis. |
| 902 | West | Standard Lights along Kingston Pike to improve traffic flow. |
| 901 | West | More Bike trails and Lanes, not just recreation, but Transportation. |
| | | Let's lower the minimum street width and make fire trucks smaller rather than expanding right of way to accommodate them. Make roads more walkable. |

| 1024 | Virtual Meeting | Bad street layouts. Developments must have access from multiple directions. |
|------|-----------------|---|
| 1025 | Virtual Meeting | Observe traffic flow and make changes |
| 1026 | Virtual Meeting | Many of our present stop signs could be yield signs (save momentum = energy) |
| 1027 | Virtual Meeting | developing roadways before allowing subdivisions in rural areas that can't handle the traffic safely. |
| 1028 | Virtual Meeting | Intersections without blind spots |
| 1029 | Virtual Meeting | Bump outs and traffic calming at major intersection with lots of pedestrian conflict |
| 1030 | Virtual Meeting | Better planning for subdivisions with the explosion of growth. Sector plan suggests multiple entrances and exits to allow for better flow instead of one entrance/exit that creates bottleneck. Look at surrounding county models for roads. |
| 1031 | Virtual Meeting | Better planning for subdivisions would yield better traffic flow. In the sector plan, it suggests multiple entrances and exits for better flow. One way in and out creates heavy traffic in concentrated areas. Look at surrounding counties. |
| 1032 | Virtual Meeting | sidewalks and/or greenways as a requirement for any road |
| | | development or expansion. |
| 1033 | Virtual Meeting | Get rid of parking minimums in dense areas to force transit use |
| 1034 | Virtual Meeting | Focus on current residents first more than new possible residents |
| 1035 | Virtual Meeting | Access management for major corridors such as Kingston Pike, Chapman Highway, Broadway, etc. |
| 1036 | Virtual Meeting | #1 by far seems to be rerouting non-local interstate traffic around instead of through Knox Co. |
| 1037 | Virtual Meeting | Use alleys when we can |
| 1038 | Virtual Meeting | One of the major impacts to the Interstates is truck traffic are there other ways to get good delivered. |
| 1039 | Virtual Meeting | For every subdivision there is an equal amount of green space acreage preserved adjacent |
| 1040 | Virtual Meeting | No more car-trap parking lots. Must NOT require people go to main street to go from one to another |
| 1041 | Virtual Meeting | Better planning, building subdivisions and then organizing the roads is not working |
| 1042 | Virtual Meeting | having shopping areas connect so that drivers don't have to re- enter the main roads to go from one to another (Turkey Creek as a bad example!) |
| 1043 | Virtual Meeting | Sidewalks and greenways along corridors allowing people to walk between neighborhoods |
| 1044 | Virtual Meeting | Sidewalks To schools |

| 1045 | Virtual Meeting | Bike and pedestrian infrastructure should be connected, but it isn't needed everywhere, so target connectivity and appropriate access. |
|------|-----------------|--|
| 1046 | Virtual Meeting | Improved east/West corridors |
| 1047 | Virtual Meeting | Sidewalks in every subdivision no matter how many homes |
| 1048 | Virtual Meeting | Multiple entrances to every sub-division |
| 1049 | Virtual Meeting | Require all new neighborhoods have sidewalks |
| 1050 | Virtual Meeting | Improve roads before building more houses |
| 1051 | Virtual Meeting | Lots of EV charging stations equitably spread out |
| 1052 | Virtual Meeting | Think about different types of new residents other than just putting as many people as possible in a subdivision. Many people want to come here from crowded states and actually want land. |
| 1053 | Virtual Meeting | Listen to residents |
| 1054 | Virtual Meeting | maps and convenience and (current) availability for EV charging |
| 1055 | Virtual Meeting | Do a park study to determine underserved neighborhoods |
| 1056 | Virtual Meeting | Rail? |
| 1057 | Virtual Meeting | Yay Amtrak! |
| 1058 | Virtual Meeting | Keep rural areas rural. |
| 1059 | Virtual Meeting | If the county uses the existing plans, that were already researched and paid for, we would not be in this position of making a new plan. |
| 1060 | Virtual Meeting | Stop categorizing all roads on outdated suburban mentalities like 'local' or 'collector' road. |
| 1061 | Virtual meeting | Stop building subdivisions on narrow country roads |
| 1062 | Virtual Meeting | Increase the shoulders please |
| 1063 | Virtual Meeting | Increase road width |
| 1064 | Virtual Meeting | Improving main arterial roads like Sanford Day-Wallace |
| 1065 | Virtual Meeting | Right hand turn lanes |
| 1066 | Virtual Meeting | Intersections and red lights updated ahead of major developments or in conjunction with |
| 1067 | Virtual Meeting | Did I say road shoulders? |
| 1068 | Virtual Meeting | Improved road shoulders on busy narrow roads |
| 1069 | Virtual Meeting | Wider roads |
| 1070 | Virtual Meeting | No cul-de-sac subdivisions |
| 1071 | Virtual Meeting | Crossing guards at schools before a child dies |
| 1072 | Virtual Meeting | Better and marking across intersections for bike lanes |
| 1073 | Virtual Meeting | Pedestrian lead interval lights at crosswalks |
| 1074 | Virtual Meeting | Safer bike lanes |
| 1075 | Virtual Meeting | Curb or bollard protected bike lanes! |
| 1076 | Virtual Meeting | Stormwater management in areas that predated detention |

| 1077 | Virtual Meeting | traffic calming and beautification (Cumberland Avenue as an urban example) |
|------|-----------------|---|
| 1078 | Virtual Meeting | Traffic calming measures and reduced speed limits on narrow roads without sidewalks and bike lanes |
| 1079 | Virtual Meeting | Slow traffic down on rural roads that have been over developed |
| 1080 | Virtual Meeting | Red light green light at high volume intersections |
| 1081 | Virtual Meeting | parallel roads studied for proper movements when congestion forces use. Red light efficiencies |
| 1082 | Virtual Meeting | If you can't build your way out of congestion, provide best management practices for Interstates and major corridors. |
| 1083 | Virtual Meeting | I doubt that anything could improve traffic, especially in west Knoxville. That's why northeast Knox Co. (Gibbs) is endurable. |
| 1084 | Virtual Meeting | Bus shelters at every bus stop |
| 1085 | Virtual Meeting | Public transportation needs to more frequent. Most buses run every hour which I think is too long. Also, need more bus stops. |
| 1086 | Virtual Meeting | Bike share in county |
| 1087 | Virtual Meeting | Subways |
| 1088 | Virtual Meeting | Light rail or better buses. Better biking lanes. Relieve congestion. |
| 1089 | Virtual Meeting | Bis Rapid transit lines along major corridors like Chapman Hwy |
| 1090 | Virtual Meeting | making/marketing KAT a viable alternative to Uber, Lyft, etc. |
| 1091 | Virtual Meeting | Complete Streets |
| 1092 | Virtual Meeting | Are there other elements of transportation that should be considered? For example, airports, barge traffic, rail for commerce, etc. |
| 1093 | Virtual Meeting | Require varied architecture for our new builds throughout Knoxville |
| 1094 | Virtual Meeting | Walkable town centers less transportation oriented, more pedestrian oriented |
| 1095 | Virtual Meeting | Highway signage |
| 1096 | Virtual Meeting | Bus service a couple of days per week, more sidewalks, more greenways, enforce speeding laws |
| 1097 | Online Input | -Park and ride lots like they have in New England where you can meet up to share a ride. In our urban setting, you could even have public transportation pick up at those lots. |
| | | -Keep as much green space as possible!!! Pls! Buildup. -Require empty spaces to be used before building new. The REA shopping area did great to use space that had flopped for |
| | | years. Wish they could have kept the old buildings, but so glad they didn't take away green space to build more box stores. |
| | | -Continue making bike lanes, pls! |

| 1098 | Online Input | we desperately need transportation to and from the airport. When our taxi didn't pick us up after a midnight arrival, there were no taxis and no Uber available. A business traveler was expecting to find taxis and learned he was stranded, too. At least with shuttles to downtown, we could have gotten an Uber to get home. The visitor could have gotten a hotel downtown. Thanks!! Would love us to look to Bentonville AR to get a sense of how |
|------|--------------|--|
| | | they've built in biking all around and not just in dedicated mountain biking parks, but along sidewalks, city streets, etc. |
| 1099 | Online Input | Make more sidewalks and bike lanes!!! |
| 1100 | Online Input | To have more public transportation options all over Knox County |
| 1101 | Online Input | It would be nice to see more sidewalks. There are many instances in South Knoxville as well as other areas that do not offer safe passage for pedestrians. Sevierville Pike and Moody is an excellent example. Secondly, our bus stops are not suitable for our citizens. We are next door neighbors to one of the greatest labs on earth. Oak Ridge has a state of the art/experimental 3D printing program. My idea would be to start a pilot program between the labs and the University of TN Engineering program that works to print inexpensive bus station shelters via 3D printing. It's just not right for our citizens to wait for a bus in the blazing sun, the wet rain, or step off the bus into a mud hole. |
| 1102 | Online Input | Hardin Valley Rd NEEDS to be widened! There needs to be a new way for pick up and drop off at the elementary school included in this planning. Cars darting across traffic at the light is so unsafe. There needs to be a cross walk across from the middle school entrance and a sidewalk so that middle schoolers walking can cross the road safely. Again, they have to dart into traffic and that's not safe. All new construction builders need to be required to have official trash pickup from all their materials that blow all over when it's windy. As well as they should be helping fill potholes and fixing roads near Hickory Creek Rd and Hardin Valley that all their dump/cement/semis are ruining. |
| 1103 | Online Input | To have more frequent and far-ranging bus routes, enabling people to leave their cars parked more. More covered bus stops so bad weather doesn't lead riders to avoid using the |

| 1104 | Online Input Online Input | bus. I saw a story about an uber-style ride share program run by KAT, that would be great. Closing streets like Gay Street for pedestrian traffic occasionally would make for lovely opportunities for neighbors and visitors to mingle safely and with less car noise. Sidewalk along Hickory Creek rd. connecting to the existing sidewalk at Food City on Hardin Valley Public transport within Halls? Pickups on Maynardville Highway, Dr offices, and grocery stores or mini mall/plazas. |
|------|------------------------------|--|
| 1106 | Online Input | Maybe just a 15-passenger van at first to probe client interest. Facilitating pedestrian, bicycle, and other non-motorized traffic within school zones is paramount. Knox County must provide a safe path for every student to commute from/to their zoned schools, no matter the vehicle traffic load at any particular time of day. This type of initiative would both increase property values and provide incentives for high paying employers to relocate to Knox County. |
| 1107 | Online Input | When we build new subdivisions, the roads they are on should follow the Major Road Plan. That's not happening right now. We are building hundreds of houses on roads that aren't big enough to handle the traffic they currently have. |
| 1108 | Online Input | I don't understand why the rights of way and access the County already has to utilities like the property around power transmission lines isn't used for hiking, dog walking, bicycling, etc. Power lines already cross the county for dozens if not hundreds of miles and would provide wooded, pastoral, and city outdoor exercise opportunities. Contractors already have and need periodic access so it's there just waiting to be used and already developed in many areas. It could be implemented tomorrow. |
| 1109 | Online Input | Many cities, including Chattanooga, Memphis and Birmingham are using a micro transit on-demand service to solve some of the transportation problems we have here in Knoxville. Our problems include First last mile walks to a bus Pedestrians hit by cars walking to bus Long wait and commute times especially if transfers are necessary Buses can't get people to 2nd and 3rd shift jobs Many jobs are outside the KAT routes Please consider an on-demand micro transit system for Knox County! |

| 1110 | Online Input | When I 1st moved to Knoxville from Cincinnati over 20 years ago right out of high school. I caught the bus to the mall and missed the bus on the way back. The next bus didn't come until an hour later. I said I would never catch the bus again because it takes so long for another bus to arrive. Knoxville is already a city where walking to the nearest store or park is not feasible, due to lack of sidewalks and roads that are not safe to walk on; therefore, public transportation should be more readily and frequently available. I think more bus stops and coverage area needs to be implemented. Also, across the state investors are buying up land and creating one way in, one way out crowded subdivisions to make as much money as possible. Some people still cherish and value having land. If creating a subdivision is necessary, create one that is not one way in, one way out and not so crowded. Let the lots in those subdivisions be spacious to create that country, southern feel while actually being close to or in the city. |
|------|--------------|--|
| 1111 | Online Input | Removing off-street parking minimums in Knox County will allow for the market to decide how many spaces to provide for a given development. There is so much underutilized space in our county that could be further developed into productive assets for our county while still preserving green spaces. The amount of parking should still be considered in planning decisions, but it should no longer be dictated the minimum amount necessary to approve a project for development. The economics and studies all support that parking minimums hinder the walkability and economic prosperity of areas where they are in effect. If we are looking to build a fiscally responsible, prosperous, and growing Knox County, consideration of ending parking minimums throughout the county would be a monumental step towards a more resilient economy for our region. |
| 1112 | Online Input | Convert i.e change Cumberland Ave. traffic pattern back to what it was! The person or persons responsible for current situation should have to drive that street at least 2 times daily. |
| 1113 | Online Input | Hardin valley road should be expanded to minimize congestion as more subdivisions are being built |
| 1114 | Online Input | Route interstate 75 and I-640 traffic outside of Knox County to the 75/40 split in deep west Knox County. Create a system that uses small electric vehicles that provide more local city and county routes and replace the huge empty busses currently on the road. |

| 1115 | Online Input | I would love to see more cross-county bicycle facilities and bus |
|-------|--------------|--|
| | | routes. I live near downtown and work near Cedar Bluff and would love to not rely on my car to get between the two, but taking the bus would take me nearly two hours one-way. I do ride my bike from time to time, but I feel like I'm taking my life into my hands, particularly when I ride around the Cedar Bluff area. It's so hostile to anyone not in a car. Perhaps there's some opportunity along Middlebrook for alternative transportation |
| 111.0 | | facilities? |
| 1116 | Online Input | More opportunities for mass transit should be considered. The greenway system should be expanded and make sure to include opportunities for bikes. Connecting existing and planned greenways could ease some of the congestion on road and make walking and biking safer. Sideways should be required for all new development to provide for walking communities and improve neighborhood connectivity. Roads should be designed with people in mind to reduce speed and improve safety for pedestrians. Speeding is a problem across the county and design of new roads should have as a primary objective to reduce speeds and make transportation safe. I avoid some parts of the county because of traffic congestion. |
| 1117 | Online Input | We must make our transportation system inclusive of all modes of travel and make road safety for everyone the highest priority especially for the vulnerable road user. Our children need to have safe ways to get to school, friends' homes, playgrounds by walking and biking. Continually adding more roads and widening existing roads cannot be the only answer to traffic congestion. A safe system approach must be used- https://safety.fhwa.dot.gov/zerodeaths/docs/FHWA_SafeSyste m_Brochure_V9_508_200717.pdf |
| 1118 | Online Input | Knox County needs better public transportation options. KAT needs to go into the county and we need to allow higher density development along transit corridors. |
| 1119 | Online Input | Why is bus service an afterthought? It doesn't go far enough into the county for most of us to reach workplaces in industrial parks, etc. It won't be fully sustainable until it does. |
| 1120 | Online Input | I-75 bypass around Knoxville |
| 1121 | Online Input | The proposed bridge from UT to South Knoxville only benefits the developers of apartments in South Knoxville. Instead, perhaps a walking bridge to connect downtown to south Knoxville businesses and housing that will benefit all. A floating bridge that swings open to allow boats through has become a tourist attraction in Curacao and is much less expensive to build. At the same time, the waterfront needs to |

| | | be made more accessible on the city side. Perhaps |
|------|--------------|---|
| | | stairs/escalator or an additional tower with an elevator. The |
| | | waterfront walkway has been patched poorly and looks bad. |
| | | So, a facelift is needed. |
| 1122 | Online Input | Open the streets on nights and weekends to pedestrian traffic. |
| | | This has been very successfully implemented in the large cities |
| | | during covid and should be easy for Knoxville since most of the |
| | | parking lots are on the outskirts of the city center. The |
| | | restaurants could open onto the sidewalks and pedestrians |
| | | would have a more pleasant experience. |
| 1123 | Online Input | So congested all the time |
| 1124 | Online Input | There needs to be sidewalk in areas that have businesses and |
| | | housing. I live very close to a Walgreens that I cannot walk to |
| | | because there are too many cars and no sidewalk. Also, hard |
| | | for me to get to work at Hardin Valley Pellissippi. I can't drive |
| | | and the only shuttle available is not reliable. People complain |
| | | about traffic in Hardin Valley. Maybe there should be a bus line |
| | | so people can get around the community without having to |
| | | drive. |
| 1125 | Online Input | micro transit The bus system works for so few people |
| | | because we are too spread out, there are so few sidewalks to |
| | | get safely to a bus stop, because the jobs are not on bus lines. |
| 1126 | Online input | Roundabout at Kingston Pike and Northshore Drive |
| 1127 | Online Input | We should invest in more sidewalks and bike lanes in the |
| | | county. If you go to many other places in the country, they |
| | | have invested in sidewalks, bike trails and greenways as |
| | | alternative forms of transportation, but also for health and |
| | | safety reasons. There are very few places in the county where |
| | | people can walk or bike safely. We have done a better job of |
| | | greenways in the county but we also need ways for kids to |
| | | safely get to school in the parental responsibility zones (2 mile |
| | | radius) without creating enormous traffic jams around the |
| | | , |
| 1120 | | schools because of parents having to drive their children. |
| 1128 | Online Input | The disability community struggles with access to |
| | | transportation. There are services and they work, but there |
| | | isn't enough to make going from place to place easy enough |
| | | to be an everyday activity. I recognize the expense of public |
| | | transportation, but I would love to find some affordable and |
| | | accessible ways to help people who can't drive and have a |
| | | disability to the services they need and want. I don't have |
| | | solutions, but I would love to be a part of brainstorming and |
| | | supporting good ideas. |
| 1129 | Online Input | I would love to see better public transportation. The current |
| | | bus routes are cumbersome and not very efficient time wise. A |
| | | light rail similar to that in Seattle would help tremendously. |
| | 1 | |

| 1130 | Online Input | A bike/ped connection between where the sidewalk ends on Papermill west of Pond Gap Elementary and the beginning of the Papermill Bluff greenway. Then a connection from the Papermill Bluff greenway to the REI/Whole Foods shopping center. |
|------|--------------|---|
| 1131 | Online Input | A train system, from other parts of the country. Like Europe develop a rail system to surrounding cities like eg; Maryville, Morristown, Crossville to allow for easier access to the downtown for pleasure and work. I would love to park in Maryville and ride the train downtown for the evening or day shopping. We had that capability in the 1940's, my Mother told me stories of riding the train from Loudon to downtown Knoxville to shop on Gay Street. Let's do that again! |
| 1132 | Online Input | I would love more sidewalks in Inskip, especially on Central Avenue Pike |
| 1133 | Online input | Some form of metro system that would run all around the county. It would make access to downtown as well. |
| 1134 | Online Input | Greenway in the Karns community. It is rapidly growing and there is not many greenways close by compared with other communities. |
| 1135 | Online Input | Use of roundabouts in the Karns area. The area is rapidly growing and the roads need to be addressed and the use of stop signs is an outdated approach and causing more accidents at busy intersections. |
| 1136 | Online Input | Keep public transportation to a minimum so that people can retain ownership of their means of transportation and control over where they go and when they go. |
| 1137 | Online Input | Well, obviously, traffic has increased with influx of new people to the county. We're just about 5 years behind in catching the roads up. It would be helpful to have more greenways in extreme West Knoxville especially the Karns area. There is no way to get an anywhere unless you take a car. Is the Schad Road extension going to have sidewalks or something? |
| 1138 | Online Input | Safe movement around where I live and safe movement to the city for all type of modal users. |
| 1139 | Online Input | The county should require the roads and other infrastructure be updated before allowing for major new subdivisions. There is not enough control over these types of developments. The county should also honor the existing zoning laws more. What is the point of purchasing a property with a specific zoning only to have someone buy the land next to you and have the zoning changed. |

| 1140 | Online Input | The county should come up with a maintenance system that allows for the public to request repairs. They should also seek out and listen to community feedback. The one time I tried to ask about a road improvement I was bounced between county staff, TDOT, and planning. Basically, it was a pass the buck until this person goes away mentality. The people who live and work in the area can give you a great idea of what needs to be improved or what is working. |
|------|--------------|---|
| 1141 | Online Input | Greenways to be connected throughout the city for runners, bikers, walkers. |
| 1142 | Online Input | Continue to make our city more walkable and bikeable. More bike lanes, specifically to access North and West Knoxville. With regards to public transportation, I would love to see smaller buses with more direct routes. I live a ten-minute drive from work but because of having to change buses downtown, it takes me 90 minutes to ride public transport to work. I can get there in 20 minutes on my bike but that isn't an option in inclement weather. |
| 1143 | Online Input | Please build a bridge on concord avenue (right before the railroad tracks) where there is a pedestrian crossing currently for bikes and pedestrians to cross. The traffic coming down concord is so fast and rarely respects that right of way on the green belt, a bridge would make this crossing much, much safer. |
| 1144 | Online Input | A city wide, bus routes for all ages. All passengers under 18 and teachers would be able to ride for free, and routes should be made so that children and adults could ride from a place of business to school together. Example, say that the parent works at or near a Covenant Health, Sam's Club or Walmart, there would a bus where they could park at one of those businesses, ride the bus to the bus stop to the edge of school property (Say Bus 90 and Bearden Middle School), and then ride the bus back to work. This would decrease traffic around schools and potentially allow students to walk some small distances, depending on how far they are from a bus stop that works. It would lower the need for school busses, as city busses could make multiple loops in a morning, and the oversight of parents on transportation. This would need to be an optional way to get to school, not required. I would also advocate walking and bike paths to schools, and bike racks at schools and on the front of busses, to encourage our students to get the exercise they need every day. |
| 1145 | Online Input | I have lived in Knox County my whole life and it is growing at a huge rate. Many roads in Knox County cannot handle the increased traffic and the infrastructure needs improved, or the |

| | | amount of new homes being built slowed. The Karns |
|------|--------------|---|
| | | community is one example. |
| 1146 | Online Input | This is a tough area and wonder if we could use more of the rail |
| | | that exists for commuter travel. |
| 1147 | Online Input | Better connected greenways and bike/ped facilities |
| 1148 | Online Input | We need to do a better more realistic job at future growth. We need a long-term vision for our county, that does not change when different person is elected. Our area is growing fast which is good especially since we have not grown like other areas. But we need plans to handle the growth with infrastructure, like congestion and road improvements. More lanes work, but we need a bypass to help keep passing thru traffic out of center of town |
| 1149 | Online Input | We need more investment in flexible alternative transportation options. Right now, there's a decent core greenway network near the river, but that network isn't interconnected enough with the residential areas. If you live in Sequoyah Hills or downtown, you can safely bike to work. If you live in South Knoxville, West Knoxville past Bearden, or in East or North Knoxville you have to take a car to reach a greenway which is a huge impediment. |
| 1150 | Online Input | Many of our greenways are constructed tight to busy roadways (the Pellissippi greenway, the Papermill greenway, etc.) While these are cost-effective places to build, we are not doing a good job of making these greenways inviting. The construction often doesn't include any trees in the buffer between the road and path leaving the path exposed to the summer sun and feeling very exposed to traffic. Along the interstate like the Pellissippi greenway, noise from the adjacent interstate makes it difficult to listen to even headphones. A landscape buffer of thick bushes would greatly improve the appeal of the greenway and reduce the noise impact on the adjacent land as well. |
| 1151 | Online Input | Sidewalks. I'm in South Haven in South Knox near downtown and we need sidewalks. |
| 1152 | Online Input | More sidewalks, greenways, and bike lanes to connect ALL areas of Knoxville. I'd like to see Knoxville transition to a more walkable/bikeable, connected community. |
| 1153 | Online Input | Make Chapman Highway walkable. I live off of Chapman Highway and would love to be able to bike/walk to the places I go frequently, but it is so difficult to maneuver not on a car. Give us sidewalks. Give us crosswalks. Give us bike lanes. I do not want to be dependent on my car. |

| 1154 | Online Input | New housing and apartment developments should not be approved without appropriate adjustments and plans being in place for both transportation and schools. The infrastructure in certain county areas cannot handle the growth and will damage the Knox County reputation if not corrected soon. Consider things like bypasses in high congestion areas such as turkey creek/Farragut. |
|------|--------------|---|
| 1155 | Online Input | Roads need to be widened in western Knox County to prevent increased traffic congestion. Roads are not safe for bicycles. Add bike paths. |
| 1156 | Online Input | Roads, roads, roads! 640 needs redone bad. Gibbs area roads are very congested. School zone is madness. Definitely need at least a traffic officer at the high-school section to help with left turns into and out of high-school. Nobody follows traffic rules making it even more dangerous and frustrating. Rerouting school traffic to flow better into and out of school seriously needs to be initiated. Dangerous even in the school parking lots. I've had many almost wrecks due to heavy traffic congestion and people getting in a hurry. It should definitely not take 20 minutes to get in or out of the school during peak times. |
| 1157 | Online Input | Upgraded roads and stop lights. The update to Henley/Chapman Hwy is a good example - we need more of that around the city on major roads, like Kingston Pike, Cedar Bluff, etc. Stop lights could also be updated to better automation/sensing. I regularly sit at red lights incredibly early in the morning with no one around, or at night. |
| 1158 | Online Input | Better accessibility on roads. Examples include bike lanes, wider margins between the lane and the end of the asphalt, sidewalks, etc. Much of the neighborhood roads seem to assume that everyone has the same access to a car. It's also a safety risk for anyone that needs to bike or walk (or who is doing so for exercise), anyone who is in accident or pulled to the side for whatever reason, or for kids who may need to walk to & wait at bus stops, etc. |
| 1159 | Online Input | Widen Northshore, Westland, and other major thoroughfares that are not adequate for today's vehicles sizes. As well, add bike lanes to road widening projects with sidewalks. |
| 1160 | Online Input | The Hardin Valley area desperately needs either a wide and safe biking/walking path to the schools or something to handle the horrendous school traffic and crowding. We live in a subdivision where we literally are almost right behind the |

| | | school but rather than walk 100 yards across private property, our kids will have to walk 1.46 miles to get to school. And we're in the parental responsibility zone so there's no bus available. |
|------|--------------|--|
| 1161 | Online Input | More sidewalks for safety for children walking home or pedestrians now finding they need to walk more |
| 1162 | Online Input | More bike paths, sidewalks, and public transit options to provide alternative modes of transportation for as many people as possible |
| 1163 | Online Input | We need more pedestrian corridors. Bluegrass and Ebenezer need more sidewalks connecting neighborhoods and schools. You could tackle storm drain improvements and add sidewalks along Bluegrass Rd all in one project. |
| 1164 | Online Input | Better access points for the schools in Hardin Valley. Every school day the traffic is unbelievable with pick up points for all 3 Hardin Valley Schools. There needs to be an access road (maybe a flyover ramp) from another road besides Hardin Valley Road to each school entrance and get this traffic off of Hardin Valley Road and quit blocking the intersection. |
| 1165 | Online Input | One of the biggest concerns is the maintenance of current roads. I understand the investment in the greenways, but I think the priority should be the county roads. |
| 1166 | Online Input | Turn that section of Kingston Pike/Cumberland Ave from US129 headed East into town into a pedestrian zone. Route traffic around to the rightall the way down to the river (?). Provide homeless and other persons vouchers for food/beer/etc. when they pick up trash area and help maintain the area. Use the empty bldg. next to Copper Cellar as outreach spot for homelessis there a kitchen in there? let students cook hot lunches/prepare picnic style lunches; Knox County service providers (health and safety workers) can set up offices there; local charities provide clothing. Plant trees and food bearing plants in raised beds along former streetlet homeless/students provide care with UT staff/Master Gardeners providing oversight/training. Businesses along the strip would change their parking lots/drive through lanes into open seating areas (again, plant trees (dogwoods)/bushes; set out tables/pergolas, etc.) Set up one section about midway with raised stand (covered) for performances by local people. Let UT opera singers, musicians, etc. perform; drum circles; poetry reciters; cheerleader practicewhatever talent UT draws and develops use this forum to share with public. Set up free library stations (free art stations, too). Paint murals on those ugly blank walls of buildings (empty and otherwise)like |

| | | it's done in town; set up sculptures and bird houses. Right now, the area is congested, and we see new high-rises going up while other older buildings stand empty and forlorn. Surely UT has enough talent to find ways to enliven and beautify that area while also addressing real social and environmental issues. Imagine if a section of the pavement was made to collect solar energy and sparkle in the night. Imagine temporary showers and sleeping pods set up in the parking lot areas behind businesses. Imagine wheelchair accessibility throughout. Imagine a large screen at the "grandstand" that broadcasts UT games for the public to watch (with food stands nearby and people bringing bag lunches). Let UT mascot roam the area and greet public, record concerns. I'm sure this area has so much more potential than purely commercial businesss. |
|------|--------------|---|
| 1167 | Online Input | Resurface problematic roads, not lapping band aids on them. Ex. Western Avenue, Beaumont Avenue, multiple back roads in the area, there are a handful of absolutely wrecked roads that need attention more than we need new bridges to turn a simple on/off ramp into something more complex than necessary. |
| 1168 | Online Input | Create small town-centers near various neighborhoods to cut down on traffic. Most neighborhoods are densely packed and going to the store requires venturing into commercial areas that are also crowded. Reduce the footprint of those commercial areas to blend with residential neighborhoods. A return to smaller shops concentrated on service the surrounding areas would help reduce the traffic. |
| 1169 | Online Input | Knox County must plan roads before or alongside development. Hardin Valley went from a rural community with new schools and a handful of developments to a traffic jam full of apartments and more developments over about a 15-year period. Everyone saw it coming - it was no surprise and yet infrastructure wasn't invested to support the growth. How is it that Murfreesboro, Franklin, and other areas with tremendous growth can see that vision, allocate time and money for planning, and invest in the community to spur more growth (instead of lock it down). |
| 1170 | Online Input | Please link the greenways together. Knoxville has a lot of sections of greenway, but they are largely disconnected making safe travel on foot, bicycles, etc. difficult and dangerous. A unified greenway makes the city more appealing and increases property values. |

| 1171 | Online Input | The bus system and greenways in Knox County are sporadic. If I wanted to ride the bus to downtown, I would have to take a connector or two. There is also not buses that go to neighborhoods in the county. I work in Karns, and if my car were to break down, I would have no options to get to work. Big Dream: Have a metro system! |
|------|--------------|--|
| 1172 | Online Input | Finish the South Knoxville Connector. We in South Knoxville we're promised this major transportation infrastructure decades ago. The State appropriated funding to build it, but the dictatorial mayor of Knoxville at the time unilaterally killed it. It can be resurrected, but it will require someone with the leadership to put the welfare of the many above the wants of the few. |
| 1173 | Online Input | I feel that I must SAY THIS LOUDLY: WHAT IS SO HARD ABOUT PUTTING A KAT BUS TO AND FROM THE AIRPORT? There are bus terminals, there are poor people who need a ride, do it. This is one of the simple actions the city can take, Put the bus down at the KAT station to and from the airport from 6am to 9pm. We could probably raise 3 million dollars in a few years. Charge \$10 one way. For every bus ride you take .5 cents is donated to housing the unhoused in permanent single room housing. Put a bus stop where folks can leave their cars and take the bus from South Knoxville to downtown, to Bearden, to East Knoxville. Do an amazing MARKETING campaign for folks to challenge themselves to ride the bus. For instance, the bus stop in South Knoxville is only on Chapman Highway, too far away! For the stops in Kroeger parking lot, make a brightly colored bench, add incentives, and do specials. Do a mailing, get involved with commuters and especially the white working classes and seniors like myself who really want to take the bus but don't have a place to park my car on Chapman Highway and not sure of the direct route. How about Chapman Highway just goes direct to Bearden? I think it's the changeover at the station that is a turn-off. When I lived in New York, you just take the bus from one place to another-easy peasy. |
| 1174 | Online Input | Lonas Drive needs help. The lanes are not wide enough for KAT and school busses and poor water management is speeding crumbling edges of an already too narrow road. Papermill exit at the highway could also use sound deflecting walls like the previous exit has. |

| 1175 | Online Input | Need to live local w/ many broad sidewalks, greenways, bike paths and the best possible public transportation options. Carpools to Discourage single driver car trips. |
|------|--------------|---|
| 1176 | Online Input | Focus transportation improvements around those who need it most. Those living in low-income areas and without access to cars. We need to take care of our most fragile residents first to lift them from poverty. |
| 1177 | Online Input | Sidewalks down Northshore. It's a beautiful place but lacking walking areas. Specifically, from Choto down Northshore towards Lenior City. There are many housing developments in that area but not a way to access them via foot. Also, school traffic by Farragut Middle & High School is a disaster. Why do three schools have the dame access point? Not logical and needs a new plan. |
| 1178 | Online input | Freeways will need to be expanded to include more lanes to prevent traffic. Suburban roads are recommended by GPS because it is more efficient. This will upset the residents and make for a more dangerous neighborhood environment. As people move here and become familiar with routes around town, GPS will continue to plug in various residential routes to those that do not know the main roads and freeways. Freeways should be adjusted to accommodate the influx of residents moving to Knox County. |
| 1179 | Online Input | More sidewalks! More bike lanes! Traffic calming for the most nerve-wracking section of Kingston Pike change from 4-lanes to a 2-lane, with a safe median and shoulders. Beautifying the riverside, namely Holston Gases and the old, nasty dock across the river from it. |
| 1180 | Online Input | How are you all considering transit-oriented development? Are you working alongside KAT and other regional transit organizations to property up-zone areas surrounding bus stops and other transit options? These higher densities and development around stations would help increase ridership and reduce traffic while creating more people-oriented spaces. |
| 1181 | Online Input | Add rapid transit. Reroute interstate traffic out of dense urban areas. Build outer loop interstate around the city. |

| 1182 | Online Input | When we were in another area, they had a very efficient bus system. Small buses would come around the different neighborhoods on predetermined set days each week. How many days/times they came through the neighborhood depended on the demand for the service. After these buses completed their run through the neighborhood, they would go around the local business/medical area so people could do their shopping or medical appointments. The local mall, Walmart, etc. would furnish benches in the front so passengers could wait for the next bus or wait for a bus going to another area. The Knoxville bus system as it stands is inefficient. People who cannot drive are left stranded unless they have someone to drive them. A lot of buses have routes that people can't access unless they can drive someplace to meet the bus, resulting in a lot of empty buses. The days when all buses wound up downtown are no more. |
|------|--------------|--|
| 1183 | Online Input | Our road Pine Grove needs to be widened two cars can barely pass. Dump trucks on our road is dangerous! If he meets the bus somebody gonna get hurt. The bus driver don't let no grass grow if you know what I mean. |
| 1184 | Online Input | Connect greenways to provide more walking and biking. |
| 1185 | Online Input | We need more sidewalks in South Knoxville and Vestal. We have a few scattered sidewalks that don't connect. We especially need sidewalks for safety on Moody Ave near Walgreens rather than walk in neighbor's yards. I would love to be able to walk safely around SoKno! |
| 1186 | Online Input | Toll road to the Great Smoky Mountains. This part of East Tennessee is way overly saturated with tourists. Even the back roads are too full. I know many people who would gladly pay a small fee to go to the mountains without sitting in traffic for 2 hrs. |
| 1187 | Online Input | Monorail to the airport. Many cities have monorails, and they are very successful. They are also on time which I know is a big issue with public transportation. |
| 1188 | Online input | More public transportation options to surrounding cities. Ideally, set up a bullet train from Knoxville to Atlanta so commuters can travel between the cities in an hour vs. 3 hrs. by car. We have a lot of travelers going between the two cities and both cities are already congested enough. A high-speed bullet train would be very successful. |

| 1189 | Online input | We need more roads connecting to major hubs throughout Knoxville. Everything is congested and it's only going to get worse unless we start building more roads. |
|------|--------------|--|
| 1190 | Online Input | vastly increase the number of and space for bike lanes for transport, particularly around school zones which currently are severely lacking. The 1-mile rule that prohibits kids from riding buses into the schools should be used as a guideline for infilling those school zone related road segments with bike lanes so students and teachers who live within a mile of a school can safely ride their bikes to school. |
| 1191 | Online input | Widen Emory rd. and Tazewell Pike to accommodate current traffic flow |
| 1192 | Online input | Too late now but Hardin Valley could have been covered in developer-provided greenways like Farragut. The county never uses their power to demand useful concessions from developers. It is clear who runs the county. |
| 1193 | Online Input | More bike trails! There is some biking in Hardin Valley and there is a bike trail on Lovel road going to Turkey Creek (connecting to the Turkey Creek Greenway) that could use some safety improvements. I would love to see Hardin Valley Road be connected to Lovel Road. There is plenty of space between Schaefer Road and Pellissippi Pkwy that would allow for a nice bike trail. I know we want to promote healthier living and it would open the possibility for many adults and teenagers to ride a bike from Hardin Valley to the movies in Turkey Creek! |
| 1194 | Online Input | John Sevier needs to be wider. With more homes in south Knoxville, John Sevier seems to always be backed up. May rebuild better infrastructure BEFORE building all these cookie cutter homes. There is also no sidewalks on John Sevier or Martin Mill or no public transportation options nearby. There is not even a bike lane on John Sevier |
| 1195 | Online Input | Leaders and commissioners need to stop taking contributions directly from the people whose plans they are approving. There must be a way for business and infrastructure to coexist - 4400 units approved for the Hardin Valley end of town effective the start of 2022 with no corresponding sewer, transportation, or educational improvements is not wise. |
| 1196 | Online Input | to keep aging (losing driving skills) population's transportation needs high on the list of needs. Perhaps medical service centers, e.g., Parkwest Blvd, Fort Sanders, etc. could unite to |

| | | underwrite some easy-to-use comfortable transportation services. |
|------|--------------|---|
| 1197 | Online Input | The current roadways cannot support the amount of growth we are experiencing. We are gridlocked everywhere we turn. I live in Karns and they have added 6 new subdivisions in the last few years and we are all crammed on these tiny country roads. Traffic backs up at the Karns bypass intersection every afternoon and morning for miles. Something has to be done. |
| 1198 | Online Input | The Karns area is growing tremendously! This could be a great thing if the roads were also being adjusted to accommodate the number of new homes. |
| 1199 | Online input | Add extra lanes on Hardin Valley Road to ease congestion. |
| 1200 | Online input | Expand the roads and infrastructure prior to approving new neighborhoods |
| 1201 | Online Input | Sidewalks, sidewalks, sidewalks. I bought a house a year ago in west Knoxville and many of the newer neighborhoods are just cut in from a busy road. You can't get from one neighborhood to the next (or to local shopping, greenways, parks, etc) without a car. My particular case is that I live less less than 1/4 mile from my grocery store on Middlebrook, but I can't walk or bike there because you leave my neighborhood on to Bob Kirby, which is narrow, has no shoulder, and folks fly down it. I can't access the wonderful sidewalk on Middlebrook or the bike lane on Lovell, because I can't get out of my neighborhood safely! I saw that same situation all around west Knoxville as I was home shopping. |
| 1202 | Online input | Plan for ways for people to move around the County over the long-term, that do not require individual cars and trucks. We are already seeing significant congestion and safety issues on our roads, especially during rush hour and school drop- offs/pickups, since infrastructure is not keeping up with development, so we need a practical (affordable) long-range plan for a way to handle all these extra people, given that we will have insufficient roads for the foreseeable future. Otherwise, we will always be in catch-up mode, i.e., by the time we improve the roads as currently planned, we'll need to accommodate more people than those roads can handle. Maybe consider something like bus rapid transit down major roads like Broadway, Clinton Highway, Oak Ridge Highway, Chapman Highway. |
| 1203 | Online Input | More sidewalks and walkable neighborhoods. It is ridiculous (not to mention scary and dangerous) that everyone from children to senior citizens have to walk in the streets to get |

| | | anywhere if they don't have a car or if they just want to get exercise. Developers seem to get their way because money talks, but since they have the money, they should build the sidewalks. Their argument that it is too costly is just their way to keep more of their money. Plenty of other parts of the country provide sidewalks. It is a real shame that we don't have them here in the County. |
|------|--------------|---|
| 1204 | Online Input | We need sidewalks in and around all residential areas and much better marking of bicycle lanes. These need to stand out much more, particularly at intersections, so that drivers of cars and trucks are reminded to watch out for less conspicuous users of the lanes. What was recently added at W Baxter is a great start! |
| 1205 | Online Input | Be prepared for quick electrification of transportation. Rapidly expand charging infrastructure and facilitate its installation and use in multi-family residential areas, places of work and public venues. Promote vehicle sharing cooperatives and the use of lighter vehicles that are more appropriate for urban area use and its typically low occupancy, such as 3-wheeled vehicles, which require less parking space and can navigate congested city streets with greater ease. |
| 1206 | Online Input | #1: Bicycle/ Small EV (scooters, etc) network that branches out throughout the county with a hub downtown. Everyone should have access to commute this way if they want. #2. We have enough existing rail that we could have a passenger rail network throughout the county. This is necessary as we are and will continue to see exponential growth for some time. |

| 1207 | Online Input | Fewer apartments, condos. Less high density living. Maintain the value of well-built homes. Carefully consider the value of privacy and peaceful living. Bring a new addition to Farragut schools in order to accommodate high traffic volume in the Choto area and the number of kids living in Choto. Add a pool to the County for the thousands of kids on swim teams and the kids who would swim if they had a place. Some middle and high schools cannot swim at all and all of the rest of them take turns swimming at UT. It's a shame that the healthiest sport one can be involved in is ignored in Knox County. |
|------|--------------|--|
| 1208 | Online input | We need better roads to address the traffic congestion. Traffic is growing. More Public transportation is needed |
| 1209 | Online input | Build the 75 connector! get truck traffic off I 40 between watt road and downtown. |
| 1210 | Online Input | Northshore need to be widened to two lanes in each direction. This would provide a parallel east west road to Kingston Pike. The development out west has taxed Kingston Pike and Interstate 40/75. Another concept would be to develop the I75 bypass from Watt Road area to racoon valley road, this idea was shelved back around 2007. It should have happened. |
| 1211 | Online Input | That the county really needs to provide an acceptable option for public transportation between cities. As a county with a university in it (and a national lab very close to it), a safe station and reliable service are required to move people from Knoxville to the nearest major airports/cities (why? 1. climate change, flying from here to ATL or BNA does not sound ok at all, and 2. there are different groups of people who cannot drive for any reason (e.g., older people, people with vision or mental concerns, etc.); they now have zero options as a safe station or reliable service to get to the cities which are not far away. Megabus is being missed a lot too. The county can (and should) consider and improve the lives of all residents and for this particular issue, perhaps through negotiating with bus companies or whatever other solution. |
| 1212 | Online Input | Rail Service to connect within our state and to other States, to get access to beaches and to bring others to our side of the state. The countryside is beautiful, and we could connect in with current rail systems. There is freight rail here in Knox County and (I know there is a TDOT Rail Plan but wanted to raise the passenger aspect of it. |
| 1213 | Online Input | Number one priority for transportation should be to connect downtown to airport by train with a spur to Maryville, then |

| | | future growth in other directions, such as Sevierville and Lenoir City |
|------|--------------|---|
| 1214 | Online Input | Finish widening Shaad Rd. Five lanes of 1-40 from downtown to 75 splits (minimum 3 lanes to Lenoir City. |
| 1215 | Online Input | Knoxville has the worst drivers in the entire country, and I have driven in nearly every state and also other countries, and Knoxville is the worst and getting worse every week. Start requiring drivers' education in schools. And People should have to take at least a short-written test when they remove their driver's license. How about simple questions asking, what do you do when the light turns green? (Umm, GO!). This seems to be the capital of drivers who sit through green light and don't go, to go through red lights when they're not supposed to, and I think that the left lane is reserved for the slowest drivers on the road. |
| 1216 | Online input | We should look at how much road damage is caused by contractors out in west Knox County as they build and let them cover the cost of repairing completely NOT patching the roads since construction began on the connector through Ball Camp the roads have been destroyed, as well as due to all the construction FILL EMPTY BUILDINGS 1st new construction moratorium until all vacant spaces are filled regardless of location. |
| 1217 | Online Input | Preventing congestion with proper planning should be the #1 goal. You hold the keys to proper planning via permitting. Growth at all costs ruins the livability, and that is what makes Knox County special. |
| 1218 | Online Input | We would love more greenways and sidewalks everywhere. We'd bike and walk more with those. We'd love a greenway tying neighborhoods off Westland (Benington, Roefield, Polo Club). |
| 1219 | Online Input | MAKE BETTER SIDE WALKS, IN SUBDIVISONS, BUILDERS NEED TO BE RESPONSIBLE FOR BETTER WIDER ROADWAYS |
| 1220 | Online Input | Bus stops needs shelter from the sun and seating. Advertising can help pay for it. It shouldn't be humiliating to be using public transport and some stops along Kingston Pike are just awful. |

| 1221 | Online Input | subway or train system is much more efficient overall than buses that are always behind, slow or are poorly maintained. |
|------|--------------|---|
| 1222 | Online Input | Sync up traffic lights and make them all go off of sensors. There are many lights that cars sit at because it turns red only to give the green to directions with absolutely no cars. In addition, many lights will turn green then the next light turns red at the same time which causes more congestion. If they synced up like many do in other cities it would alleviate so much traffic. |
| 1223 | Online Input | The hyper growth has created heavy traffic congestion. While there are several road around the main interstates and highways, they don't really serve as positive alternatives to utilizing the interstates. The smaller roads, typically narrow 2 lane roads do not allow for heavy flow. More people utilize highways and interstates because they have several lanes, lighting, and typically well maintained. Our connecting roads that are more traveled could be expanded to 4-5 lanes with railing, lighting, and increased speed limits. This will encourage the use of these roads and take off pressure from the interstates. |
| 1224 | Online Input | Improve and expand pedestrian and bicycle facilities throughout the county. It's impossible to safely walk to places less than a mile from my house because the sidewalks aren't continuous. Expand bus services out of the city into the county. Encourage bus use and carpooling at public schools so car pickup lines aren't taking up traffic lanes for hours during workdays. |
| 1225 | Online input | More designated bike lanes and integrated bike safety |
| 1226 | Online Input | PLEASE invest in public transportation and sidewalks. We don't have the infrastructure to support all these cars, and the traffic is becoming unbearable. In Knox County, you might live half a mile from a store, but walking is dangerous, and instead you have to take your car on the road. Give people alternatives to driving. |
| 1227 | Online Input | I am 65 and thoroughly enjoy riding my e-bike on the rural roads of north Knox County and surrounding counties. However, riding from my home in Powell to downtown Knoxville/UT is not for the faint of heart. I would like to see a safe for all ages, recreational/commuter/connector route from north Knox County to central Knoxville and major greenways. This should be extended from downtown Knoxville towards |

| | | Sevier or Blount County to reach cycling routes to the Smokies. We may not have equivalent unused rail-beds available, but I see the Little Miami Scenic trail near Cincinnati as an ideal model. Such built environment encourages active transportation to address our chronic disease epidemic and enable consumers/commuters to reduce car traffic/gas consumption. |
|------|--------------|--|
| 1228 | Online Input | Utilize property around power lines to make walking trails or greenways so that people can avoid walking near the roads or busy/noisy highways. By doing this, people seeking recreational opportunities will be able to walk in a more peaceful, quiet environment; also, the County likely won't have acquired land from property owners and get involved in unwanted disputes. |
| 1229 | Online Input | Knox County's obesity rate is 28.70% and is the 10th highest city in the COUNTRY for obesity https://www.cbs42.com/news/health/where-are-the-fattest- cities-in-america/. Compare that to Asheville NC which is the metro area with the lowest at 18.50%. More needs to be done around making healthy living more accessible in our neighborhoods. This means sidewalks, CONNECTED walking paths/greenways and bike paths on roadways. There is no reason why Knox County can't reach Asheville's numbers. |
| 1230 | Online Input | Need a to widen Hardin valley road and add sidewalk the entire length |
| 1231 | Online input | We need a bypass before it's way too late. The bypass would allow for additional business corridors as well. We will end up like Nashville if it's not too late. It's a big task, but if not addressed it will limit our growth as a community. |

| 1232 | Online input | Transportation around the county could be greatly improved with planning for alternative modes of transportation during design stages of road construction. I would love to see protected bike lanes and physical bus stops (not just a sign on the side of the road). Other safety considerations I support are speed reduction on neighborhood cut-through streets and enforcement of speed limits. I think many traffic issues could be improved with an enhanced public transportation system - the current transit system is impractical to use compared to driving a car. Improved bus stops and increased, varied routes could increase use. In the past, KAT offered an express bus from downtown straight to Cedar Bluff that operated in the morning and evening. It was a great idea and I used it, but it was rarely on time and occasionally did not show up at all. It was unreliable so I understand why it had very low ridership. And also - greenways are awesome and more is better. |
|------|--------------|--|
| 1233 | Online input | We need micro transit, and we need transit outside of the city |
| 1234 | Online input | More greenways, more bike paths, cleaning up trash in the water along third creek. A Greenway bike path in Hardin valley. Whenever there is develop encourage low lights or the equivalent amount of park space to keep ambient light down. Thank you |
| 1235 | Online Input | Roads must be improved to adequately handle the traffic conditions for now and into the future. |
| 1236 | Online input | There are good jobs in the county that can't be reached by public transportation. I think the county should support the city in providing an on- demand micro transit service to get people to these jobs! |
| 1237 | Online Input | Simply put, transportation upgrades, many times, has not had priority over land development(s). This has happened numerous times, (i.e., Land development ranks priority to a lacking transportation system) which compounds the lives of residents in the areas of misdirected approved growth. As development is expressing the need, somehow those who are developing the land upgrades need to provide (may be a land developer/transportation responsibility zone). Resources for additional considerations for additions to roadways, road extensions, widening of transportation networks and lastly, Eminent Domain are known mechanisms currently in review. Understanding the cause and effect is the case-in-point: Addition of subdivision(s), residents, car transports have created unwanted traffic patterns in the past in Knox County. |

| 1238 | Online Input | Linking up the greenway from West Hills to Sutherland to enable families to utilize more. |
|------|--------------|--|
| 1239 | Online Input | I saw Automobile accidents this morning on HWY40 again. I also no longer use I-40 HWY for commuting time, especially after 4PM. Knoxville is growing, and HWY do not function well. Too many cars and accidents happen. Is there any specific plan for traffic control in Knox County? I grew up in Japan. Japan has great public transportation. Train comes on time. Electric Trams go around town. I was wondering if anyone had suggestions to build a Tram system for the commuter from West to Downtown? I thought If we have a tram in the middle of I-40, Have a bridge for each station to walk over the HWY. Then People can walk, use uber, or bicycle for a short distance. It is safer for everyone. Please take a look at the Hiroshima City tram. https://www.japan-experience.com/plan-your-trip/to- know/traveling-japan/hiroshima-trams I just saw the idea of Elon Musk's hyperloop concept could become the fastest way to travel article. https://www.businessinsider.com/how-the-hyperloop-could- be-the-fastest-way-to-travel-2020-12?utm_campaign=sf-bi- ti&utm_medium=social&utm_source=facebook.com&fbclid=Iw AROgiS9EIbVhXzQzcgqhw3shWzxYogAhIOAAIVs5Ywv1ALRnx miy_c24k Countries in Europe and Asia are filled with high-speed bullet trains, bringing passengers between cities within 2.5 hours. The concept gained popularity in 2013 when Elon Musk wrote his Hyperloop Alpha paper. And in November 2020, Virgin Hyperloop demonstrated its first passenger test ride.I suggest to include these high tech transportation systems in Knox county. |
| 1240 | Online Input | Goals worth pursuing -Expanding and encouraging safe pedestrian and bicycle travel -Maintaining and improving existing roads vs building new ones -Providing charging stations for electric vehicles -Expanding and improving public transportation -Advocating strongly for continuing to reduce access points on Pellissippi Parkway between I-40 and Solway. (Rolling roadblocks to accommodate church traffic between Hardin Valley and Solway back up traffic and are dangerous!) Installing flyover ramp from Oak Ridge Highway to Pellissippi Pkwy |

| | | headed south |
|------|------------------|--|
| | | - Ensuring driver training (multi-lingual, as needed) is |
| | | incentivized and available without cost to the trainee to |
| | | improve safety for all who are on the roads |
| | | - Phasing out use of heavily polluting vehicles in the county |
| | | - Ensuring roads, bridges, etc. are safely designed and |
| | | constructed and remain structurally sound |
| 241 | Online Input | Revitalization of Downtown Knoxville demonstrates we can; |
| | | that we can with capable leadership conserve, preserve, |
| | | protect, and enhance our resources for posterity. |
| 1242 | Meeting in a box | More sidewalks and ways to get around by foot or bike |
| 1243 | Meeting in a box | Better Public transportation to connect parts of the city and |
| | | county |
| 1244 | Meeting in a box | Public transportation for folks without cars who have gotten |
| | | forced out to suburban areas |
| 1245 | Meeting in a box | Light rail system |
| 1246 | Meeting in a box | Potentially a city-wide bike sharing program |
| 1247 | Meeting in a box | Making sure bus stops are covered |
| 1248 | Meeting in a box | Making streets with wider sidewalks to encourage pedestrian |
| | | traffic |
| 1249 | Meeting in a box | Consider a light rail system (proven successful in other similar |
| | | size cities - Bayonne, Hoboken, NJ) |
| 1250 | Meeting in a box | Improve roads (potholes, repaving) |
| 1251 | Meeting in a box | Add sidewalks to residential areas (big ask, I know) |
| 1252 | Meeting in a box | East Knoxville is growing quickly and doesn't have |
| | | infrastructure of other areas of Knox County |
| 1253 | Meeting in a box | Yes to more bike lanes in North Knox county (including Powell |
| | - | and Halls) More crosswalks and pedestrian options in Halls. |
| | | Walkability and bikeability are huge throughout the county |
| 1254 | Meeting in a box | Increase ADA compliance |
| 1255 | Meeting in a box | Pedestrian facilities/more places to walk |
| 1256 | Meeting in a box | Better bus/public transportation system. It sucks even around |
| | | downtown/city itself |
| 1257 | Meeting in a box | Increased public transit (transit that goes from outer edge to |
| | | city center |
| 1258 | Meeting in a box | New routes? To decrease congestion on 40 and Kingston Pike |
| 1259 | Meeting in a box | Repair sidewalks to increase pedestrian traffic |
| 1260 | Meeting in a box | Create more boulevards to increase safety of biking and |
| | | walking |
| 1261 | Meeting in a box | Biking from neighborhood to neighborhood can be dangerous |
| 1262 | Meeting in a box | More incentives to bike/bike education |
| 1263 | Meeting in a box | More sidewalks |
| | | |

| 1265 | Meeting in a box | Ways that people who live in the country can get in the city |
|------|------------------|---|
| 1266 | Meeting in a box | Personally, I don't use public transportation, but it seems |
| | | reliability and cost are both issues |
| 1267 | Meeting in a box | Traffic congestion down Kingston Pike is a big issue |
| 1268 | Meeting in a box | More sidewalks |
| 1269 | Meeting in a box | More accessible bus routes |
| 1270 | Meeting in a box | Increased bike lanes |
| 1271 | Meeting in a box | Better roads and roundabouts |
| 1272 | Meeting in a box | Sidewalks! Need pedestrian - oriented development |
| 1273 | Meeting in a box | Bike lanes |
| 1274 | Meeting in a box | Increased public transportation and incentives for use |
| 1275 | Meeting in a box | Reduced congestion on interstates, main highways (More |
| | | crosswalks, sidewalks) |
| 1276 | Meeting in a box | Better sidewalks (repair cracked sidewalks) |
| 1277 | Meeting in a box | More sidewalks (Woodlawn Avenue) |
| 1278 | Meeting in a box | Better bike lanes (Western Avenue, Chapman Highway |
| 1279 | Meeting in a box | More bike lanes |
| 1280 | Meeting in a box | Make James White more bike friendly for bridge crossing |
| 1281 | Meeting in a box | Congestion in Fountain City and through Halls |
| 1282 | Meeting in a box | Better public transportation throughout the county. |
| | | Connecting those residents to the downtown area |
| 1283 | Meeting in a box | More accessible public transportation (a non-bus option) |
| 1284 | Meeting in a box | Better sidewalks |
| 1285 | Meeting in a box | Diversity in types of public transportation |
| 1286 | Meeting in a box | Safer(longer) on ramps to I-40 |
| 1287 | Meeting in a box | More protected (with a physical barrier) bike lanes |
| 1288 | Meeting in a box | Rideshare services more readily available |
| 1289 | Meeting in a box | Public transportation expanded into each direction of the |
| | | county to help link all together |
| 1290 | Meeting in a box | Street signage to help direct people and so they know where |
| | | they are |
| 1291 | Meeting in a box | I hate to admit it, but we need another interstate to help with |
| | | congestion. Knox county is big and only two interstates do not |
| | | help |
| 1292 | Meeting in a box | Improving public transit by expanding routes and improving |
| | | the buses themselves. Maybe a public uber? |
| 1293 | Meeting in a box | More buses on bus line |
| 1294 | Meeting in a box | Expand routes to jobs not within the bus line |

16. Other Ideas Comments

| ID | SOURCE | COMMENTS |
|-------|---------------|---|
| 373 | Gibbs | Midway to East Bridge have not been developed; Solar |
| | | canopies to electrolysis for hydrogen production needed. |
| 378 | Powell | More attention to big picture instead of tackling each |
| | | issue/development in isolation. Growth is not the only |
| | | goal/value. Consider community input/quality of life |
| 379 | Gibbs | Develop a development Rights programs to preserve farmland |
| | | and agriculture. This way people still can reap the benefits of |
| | | their property without selling the entire farm. |
| 385 | Gibbs | Increase public knowledge on programs and grants for farms. |
| | | If people knew about the benefits already there, maybe they |
| | | could reap them. |
| 391 | Gibbs | Improve existing parks and trails and make the public more |
| | | aware of where they are. |
| 397 | Gibbs | Develop a community-wide litter pick-up day. |
| 428 | Gibbs | Any subdivision developed in Gibbs/Corryton area should have |
| | | sidewalks. |
| 494 | Gibbs | Work more closely with surrounding counties. Not all growth |
| | | has to be in Knox. Everyone in the region can benefit more |
| | | from optimized organic development. |
| 513 | Hardin Valley | Follow through with parks and greenspace recommendations |
| | | that are in the previous plan updates - make provisions in our |
| | | new plan for more specific requirements on developers to fund |
| | | these as part of the approval process. |
| 519 | Hardin Valley | Make 2 to 3 dwelling units per acre the norm when rezoning |
| | | agricultural properties for residential development. That fits |
| | | more with the infrastructure capacity of Agri-heritage of HV. |
| 525 | Hardin Valley | A defined plan for open spaces, Hiking trails, park areas for |
| | | Hardin Valley. Greenways, tennis courts, playgrounds - places |
| | | that the community can congregate. |
| 531 | Hardin Valley | Hardin Valley currently doesn't have any sport complexes or |
| | | facilities for youth sports - invest in this area as it could bring |
| | | additional revenue for County business. |
| 535 | Carter | More greenways, restaurants, suitable roads to supports |
| | | growth. |
| 536 | Gibbs | A new Corryton school, making one ADA accessible. |
| 537 | Hardin Valley | I would like to see Hardin Valley consider becoming a township |
| | | similar to Farragut. |
| 541 | Carter | We were promised a park 10 years ago - when will this |
| - / - | | happen? |
| 542 | Gibbs | Commercial development should be limited to Tazewell Pike |
| | | and into downtown Corryton. |

| 543 | Hardin Valley | Use Chattanooga as benchmark for development around waterfront areas - both are great and provide entertainment and revenue. |
|-----|---------------|--|
| 547 | Carter | Public Park in East Knox County; Promote Town center area in 4-way-inn; traffic improvements |
| 548 | Gibbs | Connecting schools to apprenticeships with local companies and industries |
| 549 | Hardin Valley | Amend ordinances to include more landscaping requirements for commercial and multi-family development. Put in place a mitigation fund for when developers cannot meet the requirements. |
| 553 | Carter | Have less law enforcement inside schools, but close by. |
| 554 | Gibbs | Community Pool |
| 559 | Carter | More places to shop retail, grocery stores, overall events in Knox. East side is neglected. |
| 560 | Gibbs | Bike and walking trails |
| 571 | Northshore | Developers should dedicate a percentage of their developments for public amenities and/or neighborhood parks. Could provide density bonuses for the more open space provided. |
| 577 | Northshore | Transportation network that helps traffic |
| 589 | Northshore | More conservation easements to protect natural scenery |
| 595 | Northshore | Separation of high density and decrease low density to preserve existing quality of life. |
| 596 | Gibbs | Planning must focus mor e on community resilience and sustainability. Be prepared to survive under conditions that are liked to follow by climate change. |
| 601 | Northshore | Consideration of existing residential areas before approval of density in developing areas |
| 602 | Gibbs | Making walkable, local neighborhoods like non-corporate grocery stores and library |
| 607 | Northshore | If development is to continue, we need more schools! |
| 614 | Carter | Need to gain more exposure within these public meetings. |
| 615 | West | Equitable access to high quality schools - increased funding |
| 616 | West | Require sidewalks for all new subdivisions and for areas between them and schools. |
| 617 | West | Recognize that there are great problems with Knox County infrastructure. |
| 620 | Northshore | Revenue land for schools; Where's the growth? |
| 621 | West | Collaboration w/ Chamber for business recruitment - Target graduating students @ UT |
| 622 | West | Some pieces of land should not be developed due to hillsides/ slopes/flooding/inadequate roads which are already unsafe. |

| 623 | West | Must invest money for Infrastructure instead of kicking the can down the road. If taxes need to be raised for this purpose, so be |
|-----|-------------|--|
| | | it. |
| 626 | Northshore | More land for schools - class sizes are too large! |
| 632 | Northshore | Infrastructure needs to be concurrent with development. |
| 638 | Northshore | Provide public transportation to areas that are higher density to get to where both working districts and retail are located |
| 644 | Carter | Carter school expansion, new developments for housing; Sports Park development in Carter; Enhanced water access; no more sprawl! |
| 656 | South Doyle | Focus on appropriate densities- higher densities that don't allow higher density in rural areas |
| 664 | Powell | More disc golf courses |
| 668 | Northshore | Prioritize infill development: industrial mixed-use, residential, retail, office, etc. |
| 672 | West | Naloxone distribution |
| 674 | South Doyle | Sidewalk completion on Northshore Dr. from Kingston Pike to Lyons View Pike would complete a massive pedestrian cycle |
| 678 | West | Sharp Containers and public parks need cleanup. |
| 679 | South Doyle | Construct a greenway along Stock Creek from the river to Chapman |
| 680 | South Doyle | Tipton Station new sidewalks |
| 684 | West | Work with Chamber to recruit business to Knox County. We have such potential to attract businesses to East TN, but go to Blount, Loudon, and elsewhere |
| 685 | South Doyle | Bike lane designated for Martin Mill to John Service Hwy, Tipton Station Rd |
| 686 | South Doyle | More parks and open space |
| 688 | West | Create communities of medium density with low density surrounding it. Haphazard single family home neighborhoods will destroy nature and bankrupt the county |
| 690 | West | Remove trailers from West Hills Elementary |
| 691 | South Doyle | Litter pickup penalties for trash |
| 692 | South Doyle | Public space along the TN river |
| 696 | West | Remove excess parking requirements, build outparcels on unused spaces |
| 697 | South Doyle | Parks and greenways; livability |
| 698 | South Doyle | Keep rural communities in deep south Knoxville rural, enough low-density housing on Chapman |
| 699 | West | Band-Aid fixes or empty promises to deal with Infrastructure problems are not the answer. |
| 702 | West | More free parking downtown NEW Coliseum |
| 703 | South Doyle | Want to see schools updated with new technology; healthcare improved; plans to protect the environment |

| 704 | South Doyle | Stop letting developers make Knox County more ugly and take |
|-----|---------------|---|
| | | all the profits |
| 705 | West | State publicly the entire agenda of this process, including |
| | | comments to the Knox County zoning ordinance + growth |
| | | policy plan will be required at the end of the process. |
| 708 | West | Protect waterways with parks and housing boundaries, protect |
| | | natural land areas |
| 709 | South Doyle | More parks and public areas; turn farms to parks instead of |
| | | housing developments |
| 710 | South Doyle | Land is a limited resource and development needs to be |
| | | governed more by proper plans advancing the long-term |
| | | interest of the community and less by short-term profitability |
| | | of small developers |
| 711 | West | Put online agendas & minutes of Advisory committee |
| | | meetings. |
| 714 | West | Be very clear about what you want developed and what you |
| | | don't. Current trajectory has the County building out suburban |
| | | developments to the edge. You can't change it once built |
| 719 | Powell | Historic preservation - brickyard -train station -store buildings - |
| | | CCCamp at high school - Civil War Skirmish (@ Clinton |
| | | Hwy/Emory) |
| 721 | Carter | Expand schools in East Knox County because of increased |
| | | development - provide more parks and support. |
| 722 | South Doyle | We need a nice family park deeper into South Knox |
| 723 | West | Telecast or record and put online Advisory Committee |
| | | meetings. |
| 726 | West | Garden allotments in large unused parking lots. Plant more |
| | | trees in large parking lots |
| 727 | Carter | Keep the homeless from setting up camps in parks. |
| 728 | South Doyle | Please do not let planning commission approve sector plan |
| | | amendments unless the standards are actually met |
| 729 | Wet | Publish email addresses for Advisory Committee members. |
| 732 | West | To improve the school system, I'd like to see the kids get |
| | | information not on advanced math but rather community |
| | | basics: finances, home repairs, electricity, plumbing, carpentry, |
| | | CAN nursing, etc. |
| 736 | Hardin Valley | Improve infrastructures before approving new subdivisions; |
| | 5 | Limit number of homes built per acre; Have more community |
| | | input on MPC. |
| 739 | South Doyle | Gathering space of different sizes with outdoor and indoor |
| | | spaces, board meetings, community spaces, storytelling, etc. |
| | | |
| 740 | South Doyle | Stop rezoning rural communities to low-density housing and |
| | | doing away with farming/agriculture |

| 742 | Hardin Valley | Have developers contribute to the greenway fund; Think about school overcrowding. |
|-----|---------------|--|
| 745 | South Doyle | Develop Galbraith into a community gathering space for multi-use |
| 746 | South Doyle | Protect nature, rivers, lakes and more against developers |
| 748 | Hardin Valley | Keep the flavor of East Tennessee. Stop letting developers drive the decisions of how many homes belong in an area. |
| 752 | South Doyle | Could use a dog park |
| 754 | Hardin Valley | Increase areas of high density attractive small housing - like tiny houses off Western; Add duplexes (low-income); Perhaps developing old commercial buildings like old downtown to be more attractive. |
| 758 | South Doyle | Family Park in South Knox would be nice |
| 764 | South Doyle | Coordinate transport |
| 770 | South Doyle | Uphold the ordinances as they exist to protect hillsides, agriculture, and more |
| 775 | South Doyle | Focus on whether developers are carrying their weight to meet infrastructure costs created by developments |
| 776 | Northshore | Build more single-family housing, not apartments so that the property tax that pays for services is distributed over more homes. |
| 779 | Powell | Build single family swellings + buildings |
| 784 | West | Protect our Tress. |
| 799 | South Doyle | School zones - schools need to rethink child pickup, as parents block the roadways when school is out |
| 808 | West | Get Builders to start on thousands of homes for middle- and lower-class families and singles. |
| 811 | South Doyle | Roadway improvements before allowing developments |
| 814 | West | Connecting between adjacent neighborhoods, actually enforce speeding laws, noise restrictions/enforcement on vehicles, fewer surface lots, more density |
| 817 | South Doyle | Protect rural and agricultural areas - promote small farms |
| 820 | West | Clean up under all Interstate over passes. Can these be connected to city walk trail? (Safety needs to be addressed. |
| 824 | Carter | French Broad Corridor expressed our wishes which were totally ignored by elected officials. |
| 826 | West | Improvements to existing homes. Building & streets to Mechanicsville. Address old Knoxville College Campus |
| 830 | Carter | Require or encourage use of native plants and trees in landscaping to buffer major corridors, businesses, shops, and residential areas. |
| 832 | West | Beautify interstate around downtown, extend/improve bus stops and crosswalks |

| 838 | West | Extensive building of mix-use housing citywide, address textile factory (EPA Brown site) in East Knox, density downtown for houses, business, take parking lots to new developments |
|-----|---------------|---|
| 844 | West | Improve Riverfront on both sides, improve/extend bike lanes, expand trees on street sides, collect garbage from roadsides and waterways |
| 846 | Hardin Valley | Parks and greenways; preserve stream integrity; Push for greenways and sidewalks that highlight agricultural/natural history of Hardin Valley - parks could include a rain garden, bioswale, grass restoration, birdwatching, etc. |
| 850 | West | Address Homelessness. Issue through housing. Mental health, addition, treatment (County wide) |
| 852 | Hardin Valley | Waste to Emery Rd: Create municipal solid waste and building residences (single and multi-family units) away from these sites. |
| 856 | West | Expansion of mental health facilities |
| 858 | West | Increase hillside & Ridgetop protection by making in mandatory. Not just advisory, in planning decisions. |
| 862 | West | Zones for homeless folks to regally comp in urban wilderness. |
| 864 | West | Do not allow additional development in high flood areas. |
| 864 | West | Maintain protection of existing sector plans. |
| 868 | West | Expansion of affordable housing options - more multifamily units. |
| 870 | West | Require consideration of cumulative impact of all individual rezoning's and sector plan amendments. This is necessary when considering impact on already over-crowed schools, dangerous roads, and areas that already have serious flooding issues. |
| 874 | West | Move Health Services in rural parts of county or public transit to access inner-city recourses. |
| 876 | West | maintain reduced density, as set out in the growth policy plan for rural areas. |
| 877 | Northshore | Draw a perimeter and stop all further development beyond those lines |
| 882 | West | Preserve rural areas with low density. |
| 883 | Northshore | Find out from employers why they do not relocate to Knox County. What are we doing wrong? |
| 886 | West | Higher paying jobs for residents - Business recruitment |
| 888 | West | Consider over-crowding of schools in ever planning decision. The current formula for calculating additional students is very flawed. |
| 889 | Northshore | Industrial parks pay for transit of employees from other areas of the city and County so industrial parks can be consolidated to one area |

| 895 Northshore Do another greenway along Northshore Dr. 897 Hardin Valley Infrastructure investments need to include increased fundin for Parks and rec, including the creation of new ball parks. 900 West Do not allow high density development without adequate infrastructure in place to deal with: Roads, schools, flooding, We can't build where it maybe decades before infrastructure improvements maybe made. 901 South Doyle Coordinated growth plans 902 Gibbs School for trafficked girls. 903 South Doyle Assuring adequate infrastructure before new developments 908 Gibbs Bike greenway and other parks and recreation opportunities 914 Gibbs Farm Day on area farms 919 South Doyle Develop greenways in vestal connecting into urban wilderne and connect across Chapman Hwy 920 Gibbs Walking trail in Sprinkler Park; Dog park; Farm preservation and use for the community 925 South Doyle Add small scale agriculture; preserve 25-30 acres for future farms 921 Gibbs Preserve Sawyer's Fort on Donahue Farm; Need to replace historic sign for Sawyer's Fort 931 South Doyle Community space for gardening including greenhouses <t< th=""><th>West</th><th>Competitive pay for county and city employees, sets the bar for</th></t<> | West | Competitive pay for county and city employees, sets the bar for |
|--|---------------|---|
| 897 Hardin Valley Infrastructure investments need to include increased fundin for Parks and rec, including the creation of new ball parks. 900 West Do not allow high density development without adequate infrastructure in place to deal with: Roads, schools, flooding, We can't build where it maybe decades before infrastructure improvements maybe made. 901 South Doyle Coordinated growth plans 902 Gibbs School for trafficked girls. 907 South Doyle Assuring adequate infrastructure before new developments 908 Gibbs Bike greenway and other parks and recreation opportunities 914 Gibbs Farm Day on area farms 919 South Doyle Develop greenways in vestal connecting into urban wilderne and connect across Chapman Hwy 920 Gibbs Walking trail in Sprinkler Park; Dog park; Farm preservation and use for the community 925 South Doyle Community space for gardening including greenhouses 931 South Doyle Community space for gardening including greenhouses 937 Gibbs Preserve Sawyer's Fort 949 Carter Protect the special town zones from special interests 955 Carter Should be public parks a | | private businesses |
| 900Westfor Parks and rec, including the creation of new ball parks. Do not allow high density development without adequate infrastructure in place to deal with: Roads, schools, flooding. We can't build where it maybe decades before infrastructure improvements maybe made.901South DoyleCoordinated growth plans902GibbsSchool for trafficked gils.907South DoyleAssuring adequate infrastructure before new developments globs918GibbsBike greenway and other parks and recreation opportunities919South DoyleDevelop greenways in vestal connecting into urban wilderne and connect across Chapman Hwy920GibbsWalking trail in Sprinkler Park; Dog park; Farm preservation and use for the community921South DoyleAdd small scale agriculture: preserve 25-30 acres for future farms925South DoyleCommunity space for gardening including greenhouses937GibbsPreserve Sawyer's Fort on Donahue Farm; Need to replace historic sign for Sawyer's Fort949CarterProtect the special town zones from special interests955CarterShould be public parks and red area - equestrian part as a component as well. Turn industrial parks into normal parks.961GibbsDevelop ballfield in Corryton to be used for County-wide games.967GibbsNew Elementary school in Corryton978GibbsNew Elementary school in Corryton979GibbsNew Elementary school in Corryton973GibbsNew Elementary school in Corryton974GibbsN | | |
| infrastructure in place to deal with: Roads, schools, flooding. We can't build where it maybe decades before infrastructure improvements maybe made. 901 South Doyle Coordinated growth plans 902 Gibbs School for trafficked girls. 907 South Doyle Assuring adequate infrastructure before new developments 908 Gibbs Bike greenway and other parks and recreation opportunities 919 South Doyle Develop greenways in vestal connecting into urban wilderne and connect across Chapman Hwy 920 Gibbs Walking trail in Sprinkler Park; Dog park; Farm preservation and use for the community 925 South Doyle Add small scale agriculture: preserve 25-30 acres for future farms 926 Gibbs Cumulative Impact of development 931 South Doyle Community space for gardening including greenhouses 937 Gibbs Preserve Sawyer's Fort on Donahue Farm; Need to replace historic sign for Sawyer's Fort 949 Carter Midway Park could be used as a public house area - a place 1 those who need more room and celebrate agriculture and recreation. 955 Carter Should be public parks and red area - equestrian part as a component as well. Turn industrial parks into normal parks. 961 | Hardin Valley | |
| 902 Gibbs School for trafficked girls. 907 South Doyle Assuring adequate infrastructure before new developments 908 Gibbs Bike greenway and other parks and recreation opportunities 914 Gibbs Farm Day on area farms 919 South Doyle Develop greenways in vestal connecting into urban wilderne and connect across Chapman Hwy 920 Gibbs Walking trail in Sprinkler Park; Dog park; Farm preservation and use for the community 925 South Doyle Add small scale agriculture: preserve 25-30 acres for future farms 926 Gibbs Cumulative Impact of development 931 South Doyle Community space for gardening including greenhouses 937 Gibbs Preserve Sawyer's Fort on Donahue Farm; Need to replace historic sign for Sawyer's Fort 949 Carter Protect the special town zones from special interests 955 Carter Midway Park could be used as a public house area - a place 1 those who need more room and celebrate agriculture and recreation. 951 Gibbs Develop ballfield in Corryton to be used for County-wide garmes. 961 Gibbs New Elementary school in Corryton 979 | West | infrastructure in place to deal with: Roads, schools, flooding. We can't build where it maybe decades before infrastructure |
| 907 South Doyle Assuring adequate infrastructure before new developments 908 Gibbs Bike greenway and other parks and recreation opportunities 914 Gibbs Farm Day on area farms 919 South Doyle Develop greenways in vestal connecting into urban wilderne and connect across Chapman Hwy 920 Gibbs Walking trail in Sprinkler Park; Dog park; Farm preservation and use for the community 925 South Doyle Add small scale agriculture: preserve 25-30 acres for future farms 926 Gibbs Cumulative Impact of development 931 South Doyle Community space for gardening including greenhouses 937 Gibbs Preserve Sawyer's Fort on Donahue Farm; Need to replace historic sign for Sawyer's Fort 949 Carter Protect the special town zones from special interests 955 Carter Midway Park could be used as a public house area - a place 1 those who need more room and celebrate agriculture and recreation. 955 Carter Should be public parks and red area - equestrian part as a component as well. Turn industrial parks into normal parks. 967 Gibbs New Elementary school in Corryton 979 Gibbs Preservation | South Doyle | Coordinated growth plans |
| 908GibbsBike greenway and other parks and recreation opportunities914GibbsFarm Day on area farms919South DoyleDevelop greenways in vestal connecting into urban wilderne and connect across Chapman Hwy920GibbsWalking trail in Sprinkler Park; Dog park; Farm preservation and use for the community925South DoyleAdd small scale agriculture: preserve 25-30 acres for future farms926GibbsCumulative Impact of development931South DoyleCommunity space for gardening including greenhouses937GibbsPreserve Sawyer's Fort on Donahue Farm; Need to replace historic sign for Sawyer's Fort949CarterProtect the special town zones from special interests955CarterMidway Park could be used as a public house area - a place f those who need more room and celebrate agriculture and recreation.955CarterShould be public parks and red area - equestrian part as a component as well. Turn industrial parks into normal parks.967GibbsNew Elementary school in Corryton979GibbsPreservation989Hardin ValleyLimit the number of houses per acre.997GibbsWe would like better connectivity to our schools. Our schools need to be accessible to PZ zones and walking students.988South DoyleHomelessness needs to be addressed1016CarterCaution on building new residential subdivisions on existing zoning roads that have minimal places to get around in case of emergency | Gibbs | School for trafficked girls. |
| 908GibbsBike greenway and other parks and recreation opportunities914GibbsFarm Day on area farms919South DoyleDevelop greenways in vestal connecting into urban wilderner and connect across Chapman Hwy920GibbsWalking trail in Sprinkler Park; Dog park; Farm preservation and use for the community925South DoyleAdd small scale agriculture: preserve 25-30 acres for future farms926GibbsCumulative Impact of development931South DoyleCommunity space for gardening including greenhouses937GibbsPreserve Sawyer's Fort on Donahue Farm; Need to replace historic sign for Sawyer's Fort949CarterProtect the special town zones from special interests955CarterMidway Park could be used as a public house area - a place of those who need more room and celebrate agriculture and recreation.955CarterShould be public parks and red area - equestrian part as a component as well. Turn industrial parks into normal parks.967GibbsNew Elementary school in Corryton979GibbsPreservation989Hardin ValleyLimit the number of houses per acre.997GibbsWe would like better connectivity to our schools. Our schools need to be accessible to PZ zones and walking students.988South DoyleHomelessness needs to be addressed91016CarterCaution on building new residential subdivisions on existing zoning roads that have minimal places to get around in case of emergency | South Doyle | Assuring adequate infrastructure before new developments |
| 914GibbsFarm Day on area farms919South DoyleDevelop greenways in vestal connecting into urban wilderne and connect across Chapman Hwy920GibbsWalking trail in Sprinkler Park; Dog park; Farm preservation and use for the community925South DoyleAdd small scale agriculture: preserve 25-30 acres for future farms926GibbsCumulative Impact of development931South DoyleCommunity space for gardening including greenhouses937GibbsPreserve Sawyer's Fort on Donahue Farm; Need to replace historic sign for Sawyer's Fort949CarterProtect the special town zones from special interests955CarterMidway Park could be used as a public house area - a place f those who need more room and celebrate agriculture and recreation.951GibbsDevelop ballfield in Corryton to be used for County-wide games.961GibbsDevelop ballfield in Corryton to be used for County-wide games.963GibbsNew Elementary school in Corryton979GibbsPreservation989Hardin ValleyLimit the number of houses per acre.997GibbsWe would like better connectivity to our schools. Our school: need to be accessible to PZ zones and walking students.998South DoyleHomelessness needs to be addressed9016CarterCaution on building new residential subdivisions on existing zoning roads that have minimal places to get around in case of emergency | | |
| 919South DoyleDevelop greenways in vestal connecting into urban wildered and connect across Chapman Hwy920GibbsWalking trail in Sprinkler Park; Dog park; Farm preservation and use for the community925South DoyleAdd small scale agriculture: preserve 25-30 acres for future farms926GibbsCumulative Impact of development931South DoyleCommunity space for gardening including greenhouses937GibbsPreserve Sawyer's Fort on Donahue Farm; Need to replace historic sign for Sawyer's Fort949CarterProtect the special town zones from special interests955CarterMidway Park could be used as a public house area - a place f those who need more room and celebrate agriculture and recreation.961GibbsDevelop ballfield in Corryton to be used for County-wide games.967GibbsWalking trail in Corryton to include House Mountain hike973GibbsPreservation989Hardin ValleyLimit the number of houses per acre.997GibbsWe would like better connectivity to our schools. Our school need to be accessible to PZ zones and walking students.998South DoyleHomelessness needs to be addressed1016CarterCaution on building new residential subdivisions on existing zoning roads that have minimal places to get around in case of emergency | Gibbs | |
| and use for the community925South DoyleAdd small scale agriculture: preserve 25-30 acres for future farms926GibbsCumulative Impact of development931South DoyleCommunity space for gardening including greenhouses937GibbsPreserve Sawyer's Fort on Donahue Farm; Need to replace historic sign for Sawyer's Fort949CarterProtect the special town zones from special interests955CarterMidway Park could be used as a public house area - a place f those who need more room and celebrate agriculture and recreation.955CarterShould be public parks and red area - equestrian part as a component as well. Turn industrial parks into normal parks.961GibbsDevelop ballfield in Corryton to be used for County-wide games.967GibbsNew Elementary school in Corryton979GibbsPreservation989Hardin ValleyLimit the number of houses per acre.997GibbsWe would like better connectivity to our schools. Our schools need to be accessible to PZ zones and walking students.998South DoyleHomelessness needs to be addressed1016CarterCaution on building new residential subdivisions on existing zoning roads that have minimal places to get around in case of emergency | South Doyle | Develop greenways in vestal connecting into urban wilderness |
| Image: space s | Gibbs | |
| 931South DoyleCommunity space for gardening including greenhouses937GibbsPreserve Sawyer's Fort on Donahue Farm; Need to replace historic sign for Sawyer's Fort949CarterProtect the special town zones from special interests955CarterMidway Park could be used as a public house area - a place for those who need more room and celebrate agriculture and recreation.955CarterShould be public parks and red area - equestrian part as a component as well. Turn industrial parks into normal parks.961GibbsDevelop ballfield in Corryton to be used for County-wide games.967GibbsWalking trail in Corryton to include House Mountain hike973GibbsPreservation989Hardin ValleyLimit the number of houses per acre.997GibbsWe would like better connectivity to our schools. Our schools need to be accessible to PZ zones and walking students.998South DoyleHomelessness needs to be addressed1016CarterCaution on building new residential subdivisions on existing zoning roads that have minimal places to get around in case of emergency | South Doyle | |
| 937GibbsPreserve Sawyer's Fort on Donahue Farm; Need to replace historic sign for Sawyer's Fort949CarterProtect the special town zones from special interests955CarterMidway Park could be used as a public house area - a place f those who need more room and celebrate agriculture and recreation.955CarterShould be public parks and red area - equestrian part as a component as well. Turn industrial parks into normal parks.961GibbsDevelop ballfield in Corryton to be used for County-wide games.967GibbsWalking trail in Corryton to include House Mountain hike973GibbsPreservation989Hardin ValleyLimit the number of houses per acre.997GibbsWe would like better connectivity to our schools. Our school: need to be accessible to PZ zones and walking students.998South DoyleHomelessness needs to be addressed1016CarterCaution on building new residential subdivisions on existing zoning roads that have minimal places to get around in case of emergency | Gibbs | Cumulative Impact of development |
| 949CarterProtect the special town zones from special interests955CarterMidway Park could be used as a public house area - a place f those who need more room and celebrate agriculture and recreation.955CarterShould be public parks and red area - equestrian part as a component as well. Turn industrial parks into normal parks.961GibbsDevelop ballfield in Corryton to be used for County-wide games.967GibbsWalking trail in Corryton to include House Mountain hike973GibbsPreservation989Hardin ValleyLimit the number of houses per acre.997GibbsWe would like better connectivity to our schools. Our schools need to be accessible to PZ zones and walking students.998South DoyleHomelessness needs to be addressed1016CarterCaution on building new residential subdivisions on existing zoning roads that have minimal places to get around in case of emergency | South Doyle | Community space for gardening including greenhouses |
| 949CarterProtect the special town zones from special interests955CarterMidway Park could be used as a public house area - a place f those who need more room and celebrate agriculture and recreation.955CarterShould be public parks and red area - equestrian part as a component as well. Turn industrial parks into normal parks.961GibbsDevelop ballfield in Corryton to be used for County-wide games.967GibbsWalking trail in Corryton to include House Mountain hike973GibbsPreservation989Hardin ValleyLimit the number of houses per acre.997GibbsWe would like better connectivity to our schools. Our schools need to be accessible to PZ zones and walking students.998South DoyleHomelessness needs to be addressed1016CarterCaution on building new residential subdivisions on existing zoning roads that have minimal places to get around in case of emergency | Gibbs | |
| 955CarterMidway Park could be used as a public house area - a place f those who need more room and celebrate agriculture and recreation.955CarterShould be public parks and red area - equestrian part as a component as well. Turn industrial parks into normal parks.961GibbsDevelop ballfield in Corryton to be used for County-wide games.967GibbsWalking trail in Corryton to include House Mountain hike973GibbsPreservation979GibbsPreservation989Hardin ValleyLimit the number of houses per acre.997GibbsWe would like better connectivity to our schools. Our schools need to be accessible to PZ zones and walking students.998South DoyleHomelessness needs to be addressed1016CarterCaution on building new residential subdivisions on existing zoning roads that have minimal places to get around in case of emergency | Carter | |
| GibbsDevelop ballfield in Corryton to be used for County-wide games.967GibbsWalking trail in Corryton to include House Mountain hike973GibbsWalking trail in Corryton to include House Mountain hike973GibbsPreservation979GibbsPreservation989Hardin ValleyLimit the number of houses per acre.997GibbsWe would like better connectivity to our schools. Our schools need to be accessible to PZ zones and walking students.998South DoyleHomelessness needs to be addressed1016CarterCaution on building new residential subdivisions on existing zoning roads that have minimal places to get around in case of emergency | Carter | Midway Park could be used as a public house area - a place for those who need more room and celebrate agriculture and |
| 961GibbsDevelop ballfield in Corryton to be used for County-wide games.967GibbsWalking trail in Corryton to include House Mountain hike973GibbsNew Elementary school in Corryton979GibbsPreservation989Hardin ValleyLimit the number of houses per acre.997GibbsWe would like better connectivity to our schools. Our schools need to be accessible to PZ zones and walking students.998South DoyleHomelessness needs to be addressed1016CarterCaution on building new residential subdivisions on existing zoning roads that have minimal places to get around in case of emergency | Carter | |
| 973GibbsNew Elementary school in Corryton979GibbsPreservation989Hardin ValleyLimit the number of houses per acre.997GibbsWe would like better connectivity to our schools. Our schools need to be accessible to PZ zones and walking students.998South DoyleHomelessness needs to be addressed1016CarterCaution on building new residential subdivisions on existing zoning roads that have minimal places to get around in case of emergency | Gibbs | |
| 979GibbsPreservation989Hardin ValleyLimit the number of houses per acre.997GibbsWe would like better connectivity to our schools. Our schools need to be accessible to PZ zones and walking students.998South DoyleHomelessness needs to be addressed1016CarterCaution on building new residential subdivisions on existing zoning roads that have minimal places to get around in case of emergency | Gibbs | Walking trail in Corryton to include House Mountain hike |
| 979GibbsPreservation989Hardin ValleyLimit the number of houses per acre.997GibbsWe would like better connectivity to our schools. Our schools need to be accessible to PZ zones and walking students.998South DoyleHomelessness needs to be addressed1016CarterCaution on building new residential subdivisions on existing zoning roads that have minimal places to get around in case of emergency | Gibbs | New Elementary school in Corryton |
| 989Hardin ValleyLimit the number of houses per acre.997GibbsWe would like better connectivity to our schools. Our schools need to be accessible to PZ zones and walking students.998South DoyleHomelessness needs to be addressed1016CarterCaution on building new residential subdivisions on existing zoning roads that have minimal places to get around in case of emergency | Gibbs | |
| 997GibbsWe would like better connectivity to our schools. Our schools need to be accessible to PZ zones and walking students.998South DoyleHomelessness needs to be addressed1016CarterCaution on building new residential subdivisions on existing zoning roads that have minimal places to get around in case of emergency | | |
| 998South DoyleHomelessness needs to be addressed1016CarterCaution on building new residential subdivisions on existing zoning roads that have minimal places to get around in case of emergency | 5 | We would like better connectivity to our schools. Our schools |
| 1016CarterCaution on building new residential subdivisions on existing zoning roads that have minimal places to get around in case of emergency | South Doyle | |
| | ~ | Caution on building new residential subdivisions on existing zoning roads that have minimal places to get around in cases |
| 1017 Carter Stop subdivisions in East Knox County | Carter | |
| 1017 | | NorthshoreHardin ValleyWestSouth DoyleGibbsSouth DoyleGibbsGibbsSouth DoyleGibbsGibbsSouth DoyleGibbsGibbsCarterCarterCarterCarterGibbsGibbsGibbsSouth DoyleGibbsGibbsCarterGibbsGibbsGibbsGibbsGibbsGibbsGibbsGibbsGibbsGibbsGibbsGibbsGibbsGibbsGibbsGibbsGibbsCarterGibbsGibbsCarterGibbsCarterGibbsCarterGibbsCarterGibbsCarterGibbsCarterGibbsCarterGibbsSouth DoyleCarter |

| 1018 | Carter | Why should we believe our feedback is valued if there is no evidence the previous plans are in place now? What happened |
|--------|-----------------|--|
| | | to all the plans presented previously? How is our previous plan feedback being used? There were plans shown. How is this different? |
| 1019 | Carter | If Midway is sold, the promises made to the local community should be upheld |
| 1020 | Carter | County schools need better accessibility for people who do not drive. Connect greenways, protected crosswalks, sidewalks, bike lanes and more. County should work with the city to bring public transit to county areas with high concentration of employment opportunities. The County needs to prioritize smart density rather than sprawl into farmlands. Density preserves our landscapes while also saving on infrastructure. |
| Online | Engagement | |
| 1021 | Virtual Meeting | Providing affordable housing near job centers such as Forks of the River Industrial Park and others should be prioritized. |
| 1022 | Virtual Meeting | Supportive housing |
| 1023 | Virtual Meeting | What coordination is being done for Park, Recreation and Greenway planning between the various government agencies? |
| 1024 | Virtual Meeting | Enlisting local artists to design/paint murals for bridges, buildings, etc. We should want locals, visitors, and passers-by to remember Knoxville as a unique and beautiful place! |
| 1025 | Virtual Meeting | Yes, to more murals! |
| 1026 | Virtual Meeting | More neighborhood gardens, better use of vacant properties. |
| 1027 | Virtual Meeting | Streamline and coordinate work with developers that have land almost ready for housing builds as priority areas |
| 1028 | Virtual Meeting | Local concert space and parking |
| 1029 | Virtual Meeting | Make builders cost of road improvements more transparent |
| 1030 | Virtual Meeting | Consider impact fees for builders. Stop negotiating with builders. |
| 1031 | Virtual Meeting | Coordinate anticipated new residential development with schools' facility planning |
| 1032 | Virtual Meeting | Less use of Riprap on infrastructure so less demand for these hideous quarries |
| 1033 | Virtual Meeting | What efforts are being made to identify brownfield properties and mitigate for environmental issues? |
| 1034 | Virtual Meeting | Environmental sustainability |
| 1035 | Virtual Meeting | Solar farms need to be on top of roofs, or over parking lots. Not fields, which will have to be maintained. |
| 1036 | Virtual Meeting | Solar farms could be put in all those powerline right-of ways. |
| 1037 | Virtual Meeting | We need to develop as much renewable energy as possible. Have a few zoned areas for wind farms would be great |

| 1038 | Virtual Meeting | Renewable energy |
|--------|------------------------------------|--|
| 1039 | Virtual Meeting | Keep to the plan. Stop making exceptions. Unfair to current |
| | | residents who purchased their property here and had |
| | | expectations to live in that lifestyle |
| 1040 | Virtual Meeting | TIF's and PILOT's should have clear and implementable rules |
| | | that are consistently applied for all developments. |
| 1041 | Virtual Meeting | considering the community before allowing substations to be |
| | | placed in areas that are within feet of houses and block natural |
| | | views. Example is at the Midway Business Park. |
| 1042 | Virtual Meeting | Enlist volunteering architects or students to design school |
| | | exteriors and other public buildings for uniqueness and |
| | | beauty. Sequoyah Park restrooms as a great example. |
| 1043 | Virtual Meeting | Expand parking, at House Mountain. I've hiked there 178 times. |
| 10// | | Parking is hard to find, unless you arrive early, on a weekend. |
| 1044 | Virtual Meeting | More parks and connections between. |
| 1045 | Virtual Meeting | Follow the sector plans that have already been paid for well |
| 10/6 | | designed. |
| 1046 | Virtual Meeting | Update sector plans more frequently |
| 1047 | Virtual Meeting | Save our local farms |
| 1048 | Virtual Meeting | We should always build schools AS neighborhoods are built — |
| 10 (0 | | not after the fact. |
| 1049 | Virtual Meeting | The airport has expanded service greatly, but this could grow |
| | | even more to help business and tourism. Mainline nonstops to LA, Boston, San Francisco, etc. |
| 1050 | Virtual Meeting | It's a pipe dream but we should try to plan for Amtrak to come |
| 1030 | VirtuarMeeting | here. |
| 1051 | Virtual Meeting | I second AMTRAK!!! |
| 1052 | Virtual Meeting | Ditto on the Amtrak idea! |
| 1053 | Virtual Meeting | Provide staging areas for autonomous vehicles. |
| 1055 | Virtual Meeting | Prepare for better integration of light vehicles, such as three- |
| 1054 | Virtual Meeting | wheeled ones and electric bikes. |
| 1055 | Virtual Maating | |
| 1055 | Virtual Meeting Virtual Meeting | Update utilities and storm drainage as areas grow. Everyone should be a 15 min walk or less to at least one park, |
| 0201 | | grocery store, and transit stop |
| 1057 | Virtual Meeting | Redo the county zoning code |
| 1058 | Virtual Meeting | Get rid of redlining |
| 1058 | Virtual Meeting | Allow more places to have form-based codes |
| 1059 | Virtua Meeting | Make sure economic development occurs where zoned and |
| 1000 | viitua Meeting | not so often through rezoning |
| 1061 | Online Input | Stop negotiating with the builders who are requesting. |
| 1001 | | Exceptions to the plans. Consider impact fees for builders |
| | | before a property tax increase for residents. Active builders |
| | | should not be appointed as a planning commissioner. It is a |
| | | conflict of interest and leads to bribery. |

| 1062 | Online Input | Electrical should be ran underground. Our high winds, especially in valleys where wind is funneled, cause frequent tree falling that takes out power for hours. This week, we were without power for more than 17 hours, and we had lines down all over. At least once a month, we lose power for a short time. Underground electrical would also be aesthetically more appealing for our beautiful county full of forestry and mountains. |
|------|--------------|---|
| 1063 | Online Input | I hope there will be a solid review of past planning efforts and future plans for Knox County will include ideas, input and general community agreements resulting from Nine Counties One Vision, PlanET and East Tennessee Quality Growth. |
| 1064 | Online Input | Underground utilities should be considered in the future since climate change is increasing storms and the severity of the weather. This might reduce the number of days we are without power in the future and could be cost-effective by eliminating or reducing repairs. Economic development and development in general need to be beneficial to the county and not a burden because of poor planning and costly improvements being required to support the development in the future such as increased traffic, stormwater runoff and flooding to neighboring and downstream properties. |
| 1065 | Online Input | Don't increase development without services, including roads, school, sewer, water, etc. NO MORE DEVELOPMENT THAT LEAVES ALL THE ROADS, AND SERVICES TO THE PUBLIC TAXPAYERS. |
| 1066 | Online Input | Catch the trash in the feeder rivers upstream of the outlet to the Tennessee River. The trash gathers on the riverfront and is an embarrassment to the city. There are advanced means to mechanically collect debris along so that it does not pile up. This implementation may be a good project for UT students. |
| 1067 | Online Input | Instead of building business parks with our economic development money, we should focus on growing new and existing businesses by providing resources to help them grow. Let's use the money as an angel fund and create a team of advisers to mentor new entrepreneurs and existing businesses to help them grow. Potential investments would be made based on formal business plans submitted by applicants and the whole process would need to be vetted by experts and transparent to the public. It is a failed strategy to try to lure a business away from where they have been located in the past - as soon as the money is gone, they will move on. We should focus on growing what we have here. There is plenty of intellectual property coming out of the University of Tennessee and the Oak Ridge National Laboratory that could be the |

| 1068 | Online Input | genesis of new business opportunities, but there is little meaningful angel or venture capital available for this. These massive new communities take away green space, cause congestion on roads that weren't built for them. Developers should not come first. |
|------|--------------|---|
| 1069 | Online Input | We need to enforce our current zoning laws. Too many exceptions are being granted to developers that are then causing infrastructure issues. Infrastructure to handle all the additional homes being built is not in place. This needs to stop. |
| 1070 | Online Input | We have a large number of students in the district. Our schools are overflowing, and our teachers are stressed out. Our roads are congested at pickup/and drop off, because the buildings are overflowing. I would suggest, instead of building portables, which are only making all these problems worse, that we start investing in smaller schools in commercial buildings, such as strip malls or office buildings, that have a maximum of 200 students. These smaller schools would utilize the virtual school curriculum, but with a guide/teacher available in person to help them along at the students' pace. Students could be provided lunch by a mobile food truck or bring their own. I realize that there are other considerations to be taken account in this idea, but I also think that there are plenty of children who would thrive in a smaller environment with fewer distractions and lines, and a little ingenuity would solve a lot of those considerations. |

| 1071 | Online Input | Land use and development should preserve the identity of the community it is meant for. Tearing up multi-generational farms for hundreds of OSB tract homes is a crime against God and smart development. Prosperity is coming to the county, sure, but are the Knox County residents that have called this place home for generations beneficiaries? We're being crowded out in the schools, on the roads, and in the rural areas we loved by monied retirees from intensely developed metro areas in the North and West. There is no elasticity in the housing market and middle/low-income renters are being priced out of the county just by virtue of intense demand; their 40+ year old apartment building didn't get granite countertops, they didn't get a new induction stove, they weren't given hardwood flooring. They were asked to, in many cases, pay 20% or more in additional rent for the same low-middle income they'd been living in because someone from out of state would gladly pay \$1200 or more to stay in that |
|------|--------------|--|
| | | same house or apartment that was renting for less than \$800 two years ago. What compounds this is that literally nobody is developing for low-moderate income renters. Every new development advertises luxury accoutrements and the upscale nature of the community. The heritage Knox County residents that are really hurting for a decent place to live and whose proclivities made this such an attractive county to migrate to aren't the ones paying \$1500 for a one-bedroom on the outskirts of Powell or Farragut. |
| 1072 | Online Input | Knox County and the City of Knoxville both have some incredible parks facilities, but in both jurisdictions, the facilities available and quality of maintenance varies wildly. There seems to be no comprehensive and metrics-based plan to drive where funding is allocated and the growth and implementation of change. Everything is currently about whatever user group screams the loudest or whatever park can get private donations (e.g., Lakeshore and Ft. Dickerson). This leads to major inequities between communities and requires increased use of our transportation systems because many people have to go so much further to reach the amenity they are seeking. |
| 1073 | Online Input | East Knox County around the Strawberry Plains exit and up Asheville Hwy there is so much new housing being development now that we need more commercial development like retail shopping (Walmart or Target)/grocery stores and possibly another school in the area (Carter Elem, Middle & High) is already overcrowded. |
| 1074 | Online Input | I think district 2 needs a new planned community with all the fixings. Stores, apartments, homes, dr. offices, gas, grocery |

| 1075 | Online Input | To update Bluegrass Elementary's gym and Every Knox school's restroom |
|------|--------------|---|
| 1076 | Online Input | Increase funding for extracurricular activities at schools to take |
| | | the burden away from parents paying or soliciting donations. |
| 1077 | Online Input | Farragut school zone needs new infrastructure. ALL of FARRAGUT schools need to have new school zones and new schools built! |
| 1078 | Online Input | Our schools are already overcrowded and apparently all you have to do at Knox County MPC is stamp approve on any new developments that come across their desk. So, my idea is that all new developments only have access to private schools. Or they can home school. Do our kids a favor and stop approval on new developments in West Knoxville/Farragutit's absolutely ridiculous (just like my idea) Just stop! |
| 1079 | Online Input | School Meals. Stop by Gibbs Elementary any day of the week unannounced and see if you enjoy what is being served to our kids for lunch. When was a child school meal was the best part of the day, good food and enough to eat? The very small portions and lack of vegetable options are unacceptable even for elementary school students. Not to mention salt and pepper have been removed from cafeterias, there should be the option to give some flavor to otherwise tasteless food. I do understand salt to a degree but pepper, what does pepper do to harm the body? The food is completely unseasoned and even a child should have the option to attempt to enhance the flavor of their food. There is so much waste because the kids do not like the offerings and the offerings are very few. Perhaps if you could mix and match but you have to choose one of two or three options that have only one thing your child would eat. Kids are coming home hungry and that should not happen. And Cheez-It should never be offered before vegetables. My child does not like meat nor sugar and there is very little she will eat from the cafeteria. I do not understand how Knox County considers their lunch program healthy choices when vegetables are not offered every day (Instant potatoes without seasoning is not considered a vegetable). Especially when you have a child that is a vegetarian by choice. Where is the broccoli corn peas beans etc. etc. baby carrots and a Caesar salad occasionally doesn't seem to fit the healthy meal's objective? Healthy filling meals for students please. |
| 1080 | Online Input | Better planning for building schools to keep pace with growth to avoid overcrowding. Land needs to be set aside for future school buildings |

| 1081 | Online Input | Utilize resources at hand to assure Families in underserved communities are empowered to own their own homes and not just rent with the Help or rental Assistance. Allocate blighted Property to be used by Minority Business owners and Organizations. Be sure not to exploit The Poor and Underserved by running with these Ideas but not given thought to the Inability of The Underserved to afford costly services associated with breathing life into these ideas. |
|------|--------------|--|
| 1082 | Online Input | The enormous success of L&N Stem Academy, Beaumont Magnet Arts Academy, and West High School's IB Program are a roadmap to a future for Knox County's School's. It's clear that magnet schools done right are highly desirable to parents - as desirable as expensive private schools - (check out the waiting lists for the magnet schools I've mentioned). Robustly supported and effectively administrated magnet schools are the key to a great school system, and one that offers the choice that public school parents say they want. Charter schools aren't the answer. Magnet schools done right are, and Knox County Schools could become a model district for the entire state in how to best utilize magnet schools to improve student performance system wide while offering public school parental choice. |
| 1083 | Online Input | Developers typically work with a 30% profit margin. Most developers are also working with grants they get from the state to help them. Many counties have implemented developer fees, and I think that should be implemented in Knox County as well. If developers are going to be allowed to continue developing at the rate they are, they should have to support the cost of also improving our infrastructure. I've watched MPC approve too many developments that were not beneficial to the county or community and didn't bring value. They come in and then they leave us to deal with the problems while they buy boats and gated houses with their 30% profits. It's unacceptable. If they want to develop here, they should have to bring more benefit that they currently are. |

| 1084 | Online Input | In the rest stops there is a pamphlet trying to appeal to retirees to move to Tennessee. Living expenses, property taxes, etc. are a lot more expensive in some of states north of here. With a lot of baby boomers retiring now, many are looking to move to a less expensive place. A lot are retiring with good pensions/retirement funds that could boost the economy here. Advertising to this group of people emphasizing the benefits of the Knoxville area (1) University of Tennessee -with learning & cultural opportunities (2) entertainment opportunities (3) low cost of housing & goods (4) low property taxes (5) good medical facilities (6) friendly people. However, people from these regions would probably be looking for things they are used to (1) sidewalks (2) easy access to transportation, etc. Advertising targeting retirees from New York through Washington, DC suburbs could yield interest in our area. |
|------|--------------|---|
| 1085 | Online Input | Knox County needs to build Senior (single) only housing not only for Assisted Living. I believe establishing senior (single) condominiums in South Knoxville that are affordable would add to the community. The senior age (single) already deserves a nice affordable safe place to live. Every area of Knoxville has quite a few condo communities except South Knoxville. The seniors are the ones that have built the community and deserve their senior years to be nice ones! Just saying! Also, everyone will be a |
| 1086 | Online Input | I would love to see the county invest in childcare and childhood development activities. Even if it was a tax break for the facilities already operating. Many people are flexing with working at home but also, many people have needed to work extra jobs in order to make enough money to handle inflation. Childcare is very expensive. Anything to help subsidize the cost of childcare and keep costs low would be very helpful. |
| 1087 | Online Input | We really need to recruit more builders. We need to put the word out about just how much Knoxville has grown and how much we need new houses and new commercial developments. We have a lot of new businesses but if their employees don't have a place to live, they won't stay. We need builders who are willing to merge residential living with commercial development. People are willing to pay more money to be closer to the convenience of quality retail and dining. If we continue at the current rate of building houses, it will take us 20 years to catch up to current demand. I do understand we will need more schools and roads in order to meet the demand of housing, but we are so far behind in building that if we don't do something soon, it will take too |

| | | long to catch up. Even now, most new construction projects |
|------|--------------|--|
| | | are taking at least a year to complete. |
| 1088 | Online Input | With all this development there should be a dramatic increase in property taxes if the county was governed correctly. This should be used for much better education and for investment in public parks. |
| 1089 | Online Input | Our schools need to have a behavior system that is effective. We need to look at Oak Ridge and Maryville to see what they're doing to make their schools so great. The behavior in our school is overlooked and while 1-2 student misbehave, hours of learning time is lost by the students who are ready to learn. Allowing the misbehavior is a disservice to all the children and the teachers. |
| 1090 | Online Input | If we want a strong economy, we need to develop a vision that enhances the value of our strong assets, rather than go for a wholesale attitude to get quick cash. We must make sure tax revenue will be sufficient in the long term to cover the increasing cost of public services and to respond to new challenges that come with natural disasters and other exigencies that are bound to multiply the longer we wait with effective measures to curb climate change. |
| 1091 | Online Input | School is overcrowded. Before new developments are built land needs to be allocated for schools. Better planning overall for infrastructure needs to take place before new developments get approved |
| 1092 | Online Input | I went to the Blount County Co-op yesterday and overheard a conversation that was extremely upsetting. A man asked the employee, behind the counter, about traps. You know the kindwhen an animal steps on the trap it will close, and the animal will suffer there until someone comes back to "finish it off." This man said, "I have a bear getting into my bird feeder, I want one to scare him off." I'm pretty sure it is illegal to trap bear and when I mentioned that fact to the woman behind the counter she said "Oha bear's paw won't fit in that trap" I didn't respond. What if only part of his/her paw ends up in the trap? The animal could be maimed forever. Obviously, the bear is hungry we are developing and destroying more and more of their habitat every year. Just look at John Sevier Hwy!! A huge area has been completely clear cut!! We have bear, bobcat, etc. living in that area. (Including the Martin Mill area.) We must do more to protect our local wildlife! We live in an area like NO other! Please know that your decisions, when it comes to the development of this area, affects more than just humans! Protect our area before it's too late! Thank you! |

| 1093 | Online Input | I feel we need more unrestricted land for modular homes to allow a more diverse economic class to be able to live here |
|------|------------------|---|
| 1094 | Online Input | Knox county must be dreaming of being like it's big sister Nashville. That is unfortunate, because Knox is so much better. Do not allow excessive dense growth, manage housing appropriately without surging Knox to a large city. Tennessee is about to become unrecognizable; we can barely see mountains, fields, and water due to building happening on every square inch. Growth is good, but surging will cause us to lose our identity. Tread lightly |
| 1095 | Online Input | City county consolidation. Eliminate duplicate services like police and fire. County form of government. Less spending on two of everything. |
| 1096 | Online Input | How are you going to plan to manage growth when YOU CAN'T EVEN MANAGE CURRENT CONDITIONS?! |
| 1097 | Online Input | Clean, repair, and replace the infrastructure and sewage |
| 1098 | Online Input | There is a lot of self-dealing on the Planning Commission. Developers should not be allowed on the Commission or at the very least, it should be VERY LIMITED. You owe it to your citizens to ensure that our commissions follow the same standards as corporate boards and there are no personal or business interlinks. |
| 1099 | Online Input | We need less, until roads, transportation, schools can accommodate we are rural not city and most would prefer to stay rural we love our peace and quiet respectfully Dry Hollow/Kimberlin Heights communities |
| 1100 | Online Input | Prior to land being classified, or reclassified, a clear understanding of intent to include what might be built on the property with that classification. If that does not materialize, the initial classification for that land should be reassessed to the prior land classification. This beginning point would assist alleviate potential misunderstandings of intent for land-use. |
| 1101 | Online Input | Events that foster continuing the kindness and community feel Knoxville is known for. I've seen an uptick in "nastiness" when interacting with strangers which saddens me! |
| 1102 | Online Input | Other worthy goals - Expanding/increasing county parks -with natural settings (walking trails, forested areas, dark skies, and natural fields with wildlife, instead of more ballfields, stadium lighting, and mowed lawns) - Preventing the planting of additional non-native, invasive species and working to eradicate their infestations that supplant native species |
| 1103 | Meeting in a box | Build Pedestrian bridge from campus to South Knoxville |

| 1107 | Maatinguing a lagy | Developing the Divertrept while preserving the peturel |
|-------|--------------------|---|
| 1104 | Meeting in a box | Developing the Riverfront while preserving the natural |
| | | environment and native species |
| 1105 | Meeting in a box | Address issues of gentrification and histories of urban removal |
| 1106 | Meeting in a box | Workforce housing |
| 1107 | Meeting in a box | Community land trust (protecting common goods) |
| 1108 | Meeting in a box | Public plazas that are intended for community gathering |
| 1109 | Meeting in a box | Addressing homelessness |
| 1110 | Meeting in a box | Encourage farmers to keep their land by tax incentives or other |
| | | financial incentives |
| וווו | Meeting in a box | More support for starting farmers to secure land and build |
| | | farming infrastructure (no assistance currently outside of |
| | | USDA loans which are hard to secure) |
| 1112 | Meeting in a box | Maintain public parks and greenways (add more security |
| | | measures to greenways) |
| 1113 | Meeting in a box | Housing trust for affordable housing that builds equity |
| 1114 | Meeting in a box | Land trust for growing food |
| 1115 | Meeting in a box | More public art in the county |
| 1116 | Meeting in a box | Improvement to Utilities in Halls (especially water) |
| 1117 | Meeting in a box | Food hub for local food and social services |
| 1118 | Meeting in a box | I love the partnership with master Gardener in North Knox |
| 1119 | Meeting in a box | Access to basic needs when developing neighborhoods |
| | | (grocery stores, schools etc.) |
| 1120 | Meeting in a box | How do new developments impact traffic patterns/existing |
| | | residents? |
| 1121 | Meeting in a box | We need more affordable family housing in all areas |
| 1122 | Meeting in a box | Public facilities (schools, roads, etc.) in East Knoxville need to be |
| | 5 | better funded and prioritized. By bettering public |
| | | roads/utilities in this area, more economic development will be |
| | | attracted, and the wellbeing will improve overall |
| 1123 | Meeting in a box | Increased access to services and retail options (including food |
| | _ | that doesn't require a car) |
| 1124 | Meeting in a box | Walkable, bikeable options |
| 1125 | Meeting in a box | Higher density housing and town centers |
| 1126 | Meeting in a box | Fund and expand services of KCPL! |
| 1127 | Meeting in a box | Development with environmental sustainability in mind. Many |
| | | new projects, especially residential, do heavy modification to |
| | | the land (even removing topsoil to sell). These practices need |
| | | more regulation/guidance to ensure resources to future |
| | | generations |
| 1128 | Meeting in a box | Parks should have bathrooms and drinking fountains. Many do |
| | | not. Shade in the park as well |
| 1129 | Meeting in a box | Fiber for the entire county |
| 1130 | Meeting in a box | More collaboration with non-profit communities |
| 1130 | Meeting in a box | Focusing on blighted properties |
| 1 J I | | |

| 1132 | Meeting in a box | Ensure affordable housing options |
|------|------------------|--|
| 1133 | Meeting in a box | Assure each part of county has access within them to parks, transportation, schools, utilities (affordable) businesses in |
| | | helping to give each their own recognition (personality for lack of a better word) |
| 1134 | Meeting in a box | Sidewalks to encourage walking while promoting safety |
| 1135 | Meeting in a box | Complete 640 bypass |
| 1136 | Meeting in a box | Farmers markets in each area/community |
| 1137 | Meeting in a box | More affordable childcare for parents to work or attend school |